

MURRAY BOULEVARD:

A HISTORIC RESOURCE SURVEY OF THE LOWER WESTERN PENINSULA

CHARLESTON, SOUTH CAROLINA

PREPARED BY:

WILLIAM GALLOWAY WREN FARRAR

IN COORDINATION WITH:

DR. BARRY L. STIEFEL, PH.D.

August 5, 2010

ACKNOWLEDGMENTS

William Galloway Wren Farrar, an undergraduate student at the College of Charleston Historic Preservation & Community Planning Program put the following historic building survey and report for the Lower Western Peninsula as part of a Summer Internship (2010) for the City of Charleston Department of Planning, Preservation & Economic Innovation. The main points of contact were Debbi Hopkins, Senior Preservation Planner for the City of Charleston and Dr. Barry Stiefel, Visiting Assistant Professor for the College of Charleston and Clemson University. Dr. Stiefel served as the Project Manager for the historic building survey.

ABSTRACT

Although plans to extend the Battery westward had been initiated before the Civil War, it would not be until 1909 that ground was broken for this endeavor and until 1926 for the project to be realized in its completion. Riddled with set backs and problems, the reclamation of some 47 acres and its subsequent development could not have occurred without the determination of only a few individuals like Mayor R. Goodwyn Rhett (1903-1911), C. Bissell Jenkins, and Andrew B. Murray. Yet, today Murray Boulevard is considered one of Charleston's premier residential districts notable for its scenic riverfront locale and its eclectic mix of early twentieth century dwelling houses.

This project is a historic resource survey of the 'Boulevard' neighborhood that now stands upon the area of land reclaimed in 1909. Efforts were initiated June 2, 2010 and lasted until August 5, 2010 for the completion of this project. A total of 92 residential structures were surveyed within the boundary lines: Lenwood Boulevard on the east; Tradd Street on the west; Murray Boulevard on the south; and lastly, South Battery Street on the north boundary line. This document also includes background information on the historic context and the various stages of development of this district. An analysis of the surveys was used to assess the significance and integrity of the 'Boulevard' area and to discuss the success—or failure—of this neighborhood as a part of Charleston's historic character and urban fabric.

TABLE OF CONTENTS

		Page
ABSTRACT		iii
LIST OF FIG	GURES	vi
CHAPTER		
I.	Introduction	
II. III.	Methodology Historical Context	
III. IV.	Boulevard Area Development History	
V.	Dwelling Houses, the Architects and Clients	
VI.	Survey Analysis	
VII.	Conclusion	
REFERENC	ES	37
APPENDIC	ES	42
A: H	istoric Resource Surveys of Boulevard Area	42
	Murray Boulevard	A1
	Lenwood Avenue	A65
	Rutledge Boulevard	A133
	South Battery Street	A67
	Tradd Street	A181
B: Ci	ity of Charleston Yearbook Tables and Diagrams	B1
	1909	B1
	1910	B2
	1911	B3
	1912	В9
	1917	B10

Table of Contents (Continued)

	Page
1918	B12
1919	B14

LIST OF FIGURES

Fi	igure	Page
	1.1 Changes in the Land Mass of the Peninsula	2
	2.1 Boulevard Survey Area Map	6
	2.2 Intensive Survey Form, pg. 1	7
	2.3 Intensive Survey Form, pg. 2	8
	3.1 1872 Aerial View of Peninsula	9
	3.2 The Bombardment of Fort Sumter	10
	4.1 Gibbes Street Prior to 1909 Boulevard Project	13
	4.2 Commercial Establishments on Ashley River	13
	4.3 Chisolm Mill	14
	4.4 South Battery and Gibbes Street, circa 1909	15
	4.5 A Long Line of Piles	15
	4.6 The Boulevard Sea-wall	16
	4.7 Sea-wall after Filling	16
	4.8 East Battery Wall and Promenade	20
	4.9 White Point Gardens Riverfront Walk	20
	4.10 Development along the Boulevard	21
	4.11 The Completed Murray Boulevard	21
	5.1 C. Bissell Jenkins House	24
	5.2 R. Barnwell Rhett House	24
	5 2 Trictram Hyda Houca	24

CHAPTER I

Introduction

From its founding, the development of Charleston has and will remain inextricably linked to the ever-changing contours and boundaries of the peninsula on which it was settled. Initially discerning the lower peninsula as unfit for settlement the first English ships to sail into the Charleston harbor continued upriver in search of more hospitable terrain, landing at present-day Albemarle Point on the west bank of the Ashley River. Yet by 1680, the colonists decided to move Charles Town downriver to the southeastern tip of the peninsula, to a location they called Oyster Point, today the site of White Point Gardens on the South Battery.

As oyster point has transformed into gardens, so has the peninsula undergone significant physical changes in shape and form since its initial settlement. Figure 1.1 (pg. 2) depicts the transformation of the natural boundaries of the peninsula into its current boundaries that resulted from three hundred years of landfill or reclaimed land. As Charleston's population expanded and its economy developed, the shoreline of the peninsula has gradually extended to meet the increasing demands for living space. As early as 1717, the landmass of the peninsula began to expand with the city as a result of land filling operations.³ Keeping with this tradition, it would be the year 1909 that marked the construction of one of Charleston's most ambitious and ultimately rewarding reclamation projects—the Boulevard.⁴ In the words of Mayor Rhett, the 'Boulevard' area was the beginning of "the building of our City of To-morrow on lines of incomparable beauty."⁵

¹ Robert N. Rosen, *A Short History of Charleston* (Columbia, SC: The University of South Carolina Press, 1997), 9.

² Rosen, 1997, 12.

³ Robert N. S. Whitelaw and Alice F. Levkoff, *Charleston Come Hell or High Water: A History in Photographs* (Columbia, SC: R. L Bryan Co., 1975).

⁴ Charleston City Yearbook, 1909, Intro. xiii.

⁵ Charleston City Yearbook, 1909, Appendix, 20.

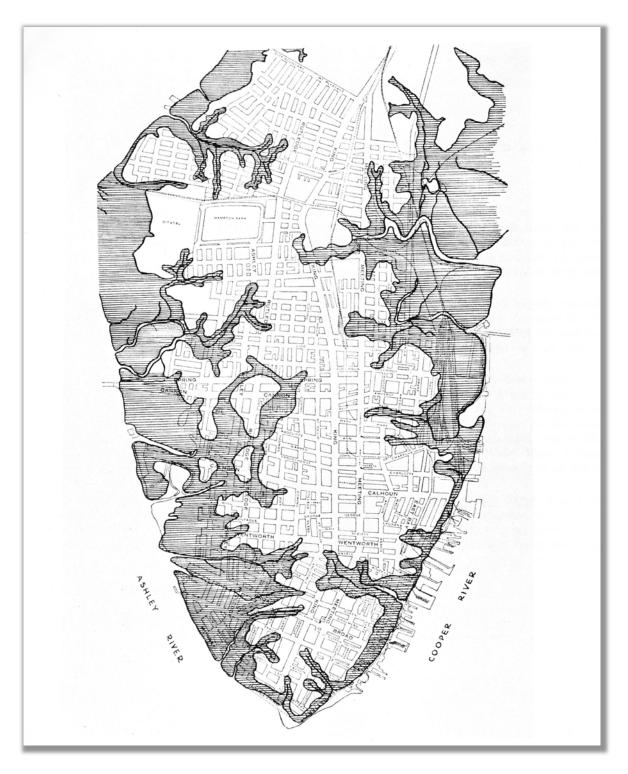


Fig 1.1: A map revealing the significant change in the land area of the Charleston peninsula from its natural state before development (un-shaded) to its modern state circa 1944 (shaded). Source: (Whitelaw, Robert N.S., and Alice F. Levkoff. Charleston Come Hell or High Water: A History in Photographs. Columbia, South Carolina: R. L Bryan Co., 1975, Intro, XII.)

CHAPTER II

Methodology

The methodology for this report consisted of three phases: a historic background literature review; intensive historic resource surveying of the 'Boulevard' area; and an analysis of the survey results that were used to measure the integrity of the survey area.

Literature Review

Extensive background research was conducted on the historic context, the development of the 'Boulevard' area, and the individual properties, respectively. First, research was performed pertaining to urban dynamics and historical context of the time period. Next, background research was conducted on construction phases and subsequent development of the survey. The majority of pertinent information was retrieved from various volumes of the Charleston City Yearbooks that provided the most detailed and accurate information on dates, expenses, and the individuals directly and indirectly responsible for the development of the area. Information from local newspapers, including the *News and Courier* and the Charleston Evening Post, also provided a wealth of information on the neighborhood especially relating to the public sentiment towards the construction and development of the survey area. Also, the newspapers provided historic photographic resources that make up a majority of the photographic figures included in the report. Although somewhat limited in their literature research, various book resources provided photographic resources and information that added to the quality and accuracy of the report.

Historic Resource Survey

Guidelines to administer surveys and then later assess the historic significance of the Murray Boulevard Survey Area were taken from the 'South Carolina Statewide Survey of Historic Properties' survey manual published by the State Historic Preservation Office located in Columbia, South Carolina. The manual

provided the standards to which the surveys were conducted as well as the basis necessary to provide a survey analysis upon the completion of the 'Boulevard' survey area. Further survey resources include review and consultation of "A Preservation Plan for Charleston, South Carolina" prepared by Page and Turnbill, Inc. for the City of Charleston and the Historic Charleston Foundation in 2008.

Historic resource surveys (HRS) were conducted in two phases: intensive fieldwork and historical research. The field surveys were conducted on location of the respective structures using the 'Intensive Survey Form' (*see* Figure 2.2 and 2.3, pg. 6-7) provided in the survey manual of 'South Carolina Statewide Survey of Historic Properties'. The intensive surveys were conducted as follows. First, structural features were identified and recorded and second, architectural features were identified and recorded and their significance assessed accordingly. Several photographs were then taken of the site and structure to be including in the completed survey form. Next, historical research was conducted. This task included identifying the date of construction, the architect or builder, alterations, and any historical background information. All of this data was then combined and entered into the digital 'Intensive Survey' forms mentioned above.

Analysis of Survey Results

Upon completion of 92 surveys, an assessment of the historic significance of the survey area was undertaken. This assessment includes not only the individual properties and their respective structures but also the urban design and character of the survey area as a whole. The seven aspects of integrity outlined by the National Register were used to determine the significance of a locality as a historic resource. Pertaining to the analysis of the Murray Boulevard survey area the points discussed in this report includes: location, design, setting, materials, workmanship, feeling, and lastly, association. All of these elements were considered in writing the

-

⁶ "Integrity: Guidelines for Evaluating and Documenting Historic Aids to Navigation to the National Register of Historic Places (Bulletin 34)." U.S. National Park Service - Experience Your America. http://www.nps.gov/history/nr/publications/bulletins/nrb34/nrb34_8.htm (accessed August 4, 2010).

final conclusion and assessing the urban dynamics and historic integrity of the 'Boulevard' area.



State Historic	Preservation O Department o	ffice	roperties History			Control N	Number: / / Status County Site No. ngle Name:
Columbia, SC		(803) 896-610	00			Tax Num	ber:
Intensive Su	ırvey Form		· · · · · · · · · · · · · · · · · · ·				
Identification	n						
Historic Name:							
Common Name	:						
Address/Location	on:						
City:				County:			
Vicinity of:							
Ownership:	Private Corporate City County	State Federal Unknown/Oth	er	Category:	☐ Bui ☐ Site ☐ Stri ☐ Obj	e ucture	
Historical Use:	single dwelling multi dwelling	commercial other		Current Use		gle dwelling Iti dwelling	☐ commercial ☐ other
Eligible Not Eligible Contributes to E Contributes to L Other Designati	isted District	☐ List ☐ Det	entially Eligible ed ermined Eligible/Owner noved from NR	r Objection		gniriosi	uka aru tar Swa
Construction Da	ate:		Stories:			ction Meth	nod:
Alteration Date:			1 ½ Stories 2 Stories		☐ Frame	Э	
Commercial Fo	rm:		☐ 2 ½ Stories ☐ Stories ☐ Other:		☐ Steel ☐ Other	:	
Historic Core SI Rectangular Square L T	nape: H Octagonal Irregular Other:		Exterior Walls: Weatherboard Beaded Weatherbo Shiplap Flushboard Wood Shingle Stucco	☐ Brid	ck k Veneer ne Veneer st-Stone	Asphalt Syntheti Asbesto Pigment Other:	
Roof Features Materials: Shape:			Foundation: Not Visible Brick Pier Brick Pier with Fill Brick	☐ Sto	ccoed Mason ne Pier ne ncrete Block	, [Slab Construction Basement Raised Basement Other:
Porch Features Width: Shape:							
Significant Arch	itectural Feature	es:					

terations:			
abitant/a\/Puildar/a\;			
chitect(s)/Builder(s):			
istorical Information			
storical Information:			
ource of Information:			
hotographs oll No. Neg. No. View of			
		Stigitive Cautics Listed Disuids Bon:	
Use Grid for Sketching	Attach Photogra	nphs Here	
Use Grid for Sketching			Eligible Sent Eligible Contributes to Contributes to Other Designs Property Designs Contributes to Contribute to Contribute to Contributes to Contribute t
Dornoum (20030 Hz/195)		:016	Construction Date
3567 (95W 1300 30 W2 195.)		:016	Construction D
3500 (95W 1906 30 H2 190.)		:016	Construction Date
3567 (95W 1300 30 W2 195.)		:016	Construction Date (Iteration Date Commercial Fo
DOTTOM (SUBJUSTICE)		:016	Construction Date (Iteration Date Commercial Fo
Dornoum (20030 Hz/195)		:016	Construction Date (Iteration Date Commercial Fo
Constitutions Log Steel Steel Steel Synthetic skieg Synthetic skieg Synthetic skieg Steel Steel Steel Steel Steel Steel		:016	Construction Date (Iteration Date Commercial Fo
Constitutions Log Steel Steel Christ Steel		:016	Construction Date (Iteration Date Commercial Fo
Constitution visitable. Februar Steel September Steel Steel September Septe	Attach Photogra	:016	Construction Date (Iteration Date Commercial Fo
Constitution (Constitution) Frame 1.cg 1.cg Chart Ch	Attach Photogra	:016	Construction Date (Iteration Date Commercial Fo
Constitution (Constitution) Frame 1.cg 1.cg Chart Ch	Attach Photogra	:016	Construction Date (Iteration Date Commercial Fo

CHAPTER III

Historical Context

The 19th century had been a tumultuous one for Charleston and its inhabitants. Civil War, near economic collapse, and a slue of natural disasters towards the end of the century had laid waste the city's already dilapidated urban fabric. However in its amazing ability to persevere, Charleston continued to recover, re-build, and persist into a new and more promising century.



Fig 3.1: C.N. Drie's 1872 lithograph of a bird's eye view of the Charleston peninsula. Source: ("Historical Map - Charleston, SC - 1872." 1-World Maps Online. http://www.worldmapsonline.com/historicalmaps/kr-1872-charleston.htm (accessed July 5, 2010).

New residential suburbs boomed in the city during the early eighteenth century. It was during these years that many of Charleston's great Federal style dwellings (1793-1808) and picturesque single houses were erected in the city under esteemed architects such as Robert Mills and William Strickland. Wragg Borough was established in 1801 and became home to many of Charleston's finest Adam

style dwellings, including the Joseph Manigault House located at 350 Meeting Street. To the west, Elliot Borough and Radcliffe Borough began to fill in with new residential construction. The eastern side of the peninsula was also experiencing new construction. Many of Charleston's most acclaimed residences, the mansions on the High Battery, were built during the mid-nineteenth century. Subsequently, the planning and construction of the city's most treasured park, White Point Gardens, occurred during the 1830 and 1850s. However the waters beyond the Battery were soon to host a grave and destructive force as the tides of civil war came rushing into the harbor on April 12, 1861.




Fig 3.2: Residents on the High Battery watch the bombardment of Fort Sumter on April 12, 1861, the event marking the beginning of the Civil War. Source: (Rosen, Robert N. A Short History of Charleston. Columbia, South Carolina: The University of South Carolina Press, 1997. (Taken from pg. 100)

⁷ Rosen, 1997, 81-92.

From 1861 to 1865, Charleston endured the ravages and destruction of war. Civil War left the city in ruins and its economy in shambles. Social and political upheaval gripped the peninsula casting its citizenry in chaos. The city's Reconstruction era government was rife with corruption and bigotry. Yet after years of social turmoil, political instability, and economic despair, Charleston began to gradually experience the stirrings of recovery. The cotton trade had sustained itself in the post-bellum years whilst phosphate mining was becoming an upcoming Lowcountry industry. Charleston's railroad industry was also expanding to meet demands of its recovering commercial shipping enterprises. In 1901, Charleston hosted the South Carolina Interstate and West Indian Exposition at the newly established Hampton Park. As a result to the exposition, a variety of businesses located in the Charleston vicinity including: the American Cigar Company, the United Fruit Company, and an oyster-cannery. Yet perhaps the most significant economic event of Charleston's modern history was the establishment of the United States Naval Station in North Charleston of the same year. The Navy Yard soon became the city's largest employer and provided the stability and opportunity necessary for the rebuilding of Charleston into a modern, prosperous city.8

By the end of the first decade prosperity was beginning to return to Charleston. In the words of Mayor Rhett, the year of the Boulevard [1909] marked "the beginning of a new commercial era in Charleston." This era would see the remaking of the physical and social fabric of the city of Charleston and would usher in one of Charleston's most endearing legacies—the Preservation Movement. As the old would be preserved so would the new be created. And if any event marked the beginnings of a progressive Charleston it was the 'Boulevard' reclamation and development project begun in 1909.

-

⁸ Rosen, 1997, 129-139.

⁹ Charleston City Yearbook, 1909, intro, xiii.

CHAPTER IV

Boulevard Area Developmental History

Before the Boulevard

Before the reclamation and subsequent construction of the Boulevard, the river torrents of the Ashley lapped against the boundary of Gibbes Street (*see* Fig 4.1, pg. 13) now two blocks north of the present southernmost tip of the peninsula. (*Charleston Evening Post*, December 2, 1938) Prior to 1909, mudflats and marshes made up the charming residential area now referred to as the southwest Battery. Numerous docks and piers dotted the shoreline servicing the needs of resident industries such as Chisholm Rice Mill, West Point Mill, and Frieberg's Shipyard (*see* Fig 4.2, pg. 13). Aside from commerce, locals enjoyed these marshes for recreational purposes such as swimming and boat racing. (*The State*, February 12, 1938) Yet by the beginning of the twentieth-century, changing tides and times would bring new form and purpose to this area, forever altering the physical shape and urban dynamics of the city of Charleston.

By 1909, growing commercial enterprise and municipal investment were resulting in an expanding population creating a demand for new areas for residential development. Some of these demands were answered by the construction of what today is known as Murray Boulevard. The 'Boulevard' is named for Andrew B. Murray, a Charleston native and philanthropist largely responsible for the building and financing efforts of the reclamation and beautification endeavors begun in 1909. Murray was not alone on his mission to develop the lower southwestern peninsula. Extending the 'Boulevard' westward had been a "dream...for more than half a century" according to Mayor R. Goodwyn Rhett, a "dream, now becoming a reality." In a cooperative effort, Mayor Rhett

¹⁰ Rosen, 1997, 134.

¹¹ Charleston City Yearbook, 1909, intro, xiii.





Fig 4.1-4.2: The photography (above) depicts the shoreline of the Ashley River at Gibbes Street, prior to 1909. In the foreground of (below) the schooner Warner Moore unloads its shipment at the West Point Mill pictured in the background of this 1907 photograph. Sources: (The Charleston Evening Post, "Before Murray Boulevard Changed Charleston's Shoreline," December 2, 1938.); (Whitelaw and Levkoff, 1975, 149.)



coordinated with Murray to promote and realize the vision of the project's originator C. Bissell Jenkins. To these progressive luminaries, the "dream" transcended mere real estate development to become "the most beautiful series of parks, drives, pleasure grounds, and homes that can be found in the world."¹²

Construction Begins

The development of the Boulevard consisted of four phases: reclaiming and filling the area between 1909-1911; connecting the area with the East Battery between 1917-1920; improvements to the area by constructing a driveway and opening it to traffic in 1922; and lastly, the permanent paving of roadways and sidewalks and the installation of drainage and sewer systems in 1925 and subsequent years. (*Charleston Evening Post*, December 14, 1951)

Phase I

The first phase began in June of 1909 under the sponsorship of then Mayor Rhett and lasted until December 8, 1911. (*News and Courier*, January 19, 1931) This phase consisted of the reclamation of an area of marsh and mudflats along the Ashley River that was executed by the McLean Contracting Company of Baltimore.¹³ McLean Contracting Company signed the contract with the city on June 21, 1909 with date of completion to be January 21, 1911.¹⁴

The first step of this phase involved the construction of a retaining wall extending from the southern end of King Street along the Ashley River to Chisolm Mill, at the western end of Tradd Street (*see* Figures 4.3 and 4.4, *pg. 15*). (*Charleston Evening Post*, December 14, 1951) Wooden piles ranging from 30 to 70 feet in length were driven into the Ashley River's soft bottom

-

¹² Charleston City Yearbook, 1909, appendix, 19.

¹³ Ibid, intro., xiv.

¹⁴ Charleston City Yearbook, 1911, 179.



Fig 4.3: Photographed in 1893, Chisolm Rice Mill (above) at the west end of Tradd Street. Source: (Whitelaw and Levkoff, 1975, 98.)



Fig 4.4-4.5: A view of the South Battery and Gibbes Street (above) during the initial stages of the 1909 reclamation project. A long line of wooden piles (below) was driven into the Ashley River to support the concrete foundation of the sea wall. Sources: (Poston, Jonathan H.. The Buildings of Charleston: A Guide to the City's Architecture. Columbia, South Carolina: University of South Carolina Press, 1997, 295.; (The Charleston Evening Post, "Before Murray Boulevard Came Into Existence," August 29, 1938.)







Fig 4.6-4.7: The fill operation (above) was rife with delays resulting from flooding and shrinkage. By the end of 1911 an area of 47 acres had been reclaimed from the Ashley River (below). Sources: (Whitelaw and Levkoff, 1975, 205); (Cauthen, Jennings. "Boulevard Was Financial Nightmare." The Charleston Evening Post, December 14, 1951, sec. Third.)



to support the foundation of the concrete sea wall (see Fig 4.5, pg. 15). (Charleston *Evening Post,* August 29, 1938) Concrete was then poured at \$35 per running foot along the 3,885 ft. total length of the sea wall. Cobble stones, oyster shells, and granite rubble was then laid to protect the toe of the sea wall. (News and Courier, October 2, 1933) Next, a total of 667,000 cubic yards of material was pumped by dredges into the area inside the sea wall at a cost of 9.3 cents per cubic yard. The entire area (see Fig 4.6-4.7, pg. 16) was filled to a depth of 8.5 feet above mean low water after shrinkage, the standard level to which all filling is now done in Charleston.¹⁵ The city engineer and consultants did not accept the completion of the work by McLean Contracting Company until June 5, 1911. However, due to settlement and shrinkage, McLean had to again add more fill material to raise the area back to the contract elevation from August until December of that same year. Across the fill area three main drains were extended on pile foundations and emptied into the Ashley River along the outer sea wall. ¹⁶ The total cost of the first phase was \$231, 148.61 and the final payment was made to McLean Contracting Company on December 8, 1911. (*Charleston Evening Post*, August 23, 1957)

The reclaimed area totaled approximately 47 acres which was then subdivided into one hundred and ninety-one residential building lots of which the city owned ninety-five. The city also owned twenty-three of the forty-one waterfront lots located on what was to become the Murray Boulevard.¹⁷

In 1911, a bill was passed by City Council incorporating the Ashley River Water Front Corporation "for the purpose of reclaiming, developing and improving" the Boulevard and adjacent areas to the Ashley River.¹⁸ This corporation was created to oversee all new construction initiatives and to manage the sale of city lots on the reclaimed land.

¹⁵ Charleston City Yearbook, 1909, xiv.

¹⁶ Charleston City Yearbook, 1911, 179

¹⁷ Charleston City Yearbook, 1909, xiv.

¹⁸ Charleston City Yearbook, 1911, 508.

What had previously been referred to as "an eyesore when exposed at low tide" was now shaping itself into one of Charleston's premiere waterfront residential neighborhoods. (*Charleston Evening Post,* August 23, 1957) Yet Mayor Rhett's vision of "a great Palmetto avenue" was far from being realized and much was to be done before the completion of the 'Boulevard' area.¹⁹

Phase II

Between the end of 1911 and 1917 the majority of the reclaimed area lay idle. Much of the area was still unsuitable for construction as the infrastructure was very much underdeveloped. Roads were practically non-existent and the drainage system was overburdened resulting in a constant accumulation of water within the reclaimed area.²⁰ Still, lots were purchased and houses were being constructed on the Boulevard as early as 1912.²¹

With the money acquired by the selling of residential lots the city was again able to provide financing to continue work on the area, now referred to as the "West End" by the City Yearbooks. By 1917, "considerable improvements" had been made to the West End including: the extension of sewerage and drainage systems; the construction of a concrete sidewalk; and the laying out of oyster shell roadways.²² Sewerage and drainage work was executed by Simons-Mayrant Company, of Charleston, who was paid a total of \$1,738.96 upon completion and acceptance. The sidewalks were improved along the sea wall as well as alongside the residential lots. Mr. W. A. Hutchinson was awarded the contract at a price of \$.80 per cubic yard of filling.²³ The 'Boulevard's' roadways were surfaced with oyster shells by Mr. J. A. F. Meyer, who executed the work at \$1.00 per cubic yard of filling.²⁴ Along either side

18

¹⁹ Charleston City Yearbook, 1909, 19.

²⁰ Charleston City Yearbook, 1912, 137.

²¹ Jonathon H. Poston, *The Buildings of Charleston: A Guide to the City's Architecture*. (Columbia, SC: University of South Carolina Press, 1997), 314.

²² Charleston City Yearbook, 1917, xx.

²³ Ibid, 237.

²⁴ Ibid, 238.

of the improved roadway granite curbing was laid by Mr. James Begley, the Street Department Contractor for curb setting, at a total cost of \$4,226.04. ²⁵

Yet perhaps the most significant accomplishment in 1917 was the extension of the 'Boulevard' sea wall eastward to connect with the East Battery wall and promenade (see Fig 4.8, pg. 20). In 1916, Mr. Murray offered to give \$35,000 to \$40,000 if the city would agree to connect the new boulevard to the East Battery drive by building a seawall and roadway in front of White Point Gardens (see Fig 4.9, pg. 20). The city accepted the offer and in March of that year awarded the contract to Bryan & Company of Jacksonville, Florida. (Charleston Evening Post, December 14, 1951) In total, approximately 950 feet of steel-reinforced concrete wall was required to construct the connecting sea wall and roadway.²⁶ Initially, construction of the sea wall and roadway intended to be completed by November of 1917. However, construction progressed slowly due to "difficulty obtaining labor and equipment."²⁷ The original completion date was extended three times, once from November till April of the next year, and then again to June, and then once more until its final completion on December 1, 1919. The final cost the city owed to Bryan and Company totaled \$42,302.18.²⁸ By 1920, the two areas had finally been connected creating a unified, yet un-constructed, waterfront drive from the East Battery to the west end of Tradd Street.

The second phase of the Boulevard development and 'West End' improvements ended in 1920 and marked another costly yet significant step towards the "dream" initiated by Mayor Rhett, C. Bissell Jenkins, and Andrew Murray. Now unified with the East Battery and with the many improvements to its infrastructure, the Boulevard was on the way to becoming what Mayor Rhett referred to as "a residential district, second to none in Charleston."²⁹

²⁵ Ibid, 237.

²⁶ Ibid, 239-241.

²⁷ Charleston City Yearbook, 1918, 139.

²⁸ Charleston City Yearbook, 1919, 141.

²⁹ Charleston City Yearbook, 1911, 472.



Fig 4.8-4.9: The scenic East Battery wall and promenade (above) and White Point Gardens (below) prior to the 1917 extension of the sea wall from the 'Boulevard' to the East Battery. Sources: (City Yearbook of 1911, pg. 252); (Whitelaw and Levkoff, 1975, 160.)



Phase III and IV

Between 1921 and 1922 additional improvements were made in the 'West End' including construction of a roadway in front of White Point Gardens permitting vehicles to pass from the Boulevard to the East Battery. Again, Mr. Murray gifted a significant sum of money for the completion of this construction phase to the financial-pressed municipal government. By 1922, a connector roadway of cinders and shells had been constructed at a total cost of \$58, 680, of which Mr. Murray paid \$25, 634. Finally, traffic could circulate along the entire 4,000 feet waterfront boulevard of the southern peninsula. (*Charleston Evening Post*, December 14, 1951) During the same year the riverfront drive was named Murray Boulevard in honor of the individual responsible for making its completion possible.

In 1925, the forth and final phase of the Boulevard project was executed including: the permanent paving of the roadways and sideways and the building of supplemental drain and sewer works (*see* Fig 4.10-4.11, pg. 22). Simons-Mayrant Company was awarded the contract to permanently pave the roadway and completed the work by the following year. (*Charleston Evening Post*, December 14, 1951) Nearly two decades in the making, the "great Palmetto avenue," imagined by Mayor Rhett in 1909 had become realized with the completion of a permanently paved Murray Boulevard.³⁰

_

³⁰ Charleston City Yearbook, 1909, appendix 19.



Fig 4.10-4.11: Initial development (above) along the newly paved Murray Boulevard. A 1931 photograph (below) reveals new development along the waterfront drive. Sources: (Unknown, 'Murray Boulevard Flyer'); (The News and Courier (Charleston), "Do You Know Your Charleston: The Boulevard," January 19, 1931.)



CHAPTER V

Dwelling Houses, the Architects and Clients

From its inception, the 'Boulevard' was planned to be one of Charleston's premiere waterfront residential districts with intentions to serve not only the fortunate Charlestonians who would call the area home but also as an object of beauty for locals and visitors alike. To best guarantee the inherent character of style and charm of place all titles to the building lots in the area were subject to specific ordinances. Lots facing the riverfront drive could not be less than 57 feet in width nor less than 130 feet in depth. The lots could not be subdivided to a smaller frontage than 45 feet and could only contain one residential structure, excluding outhouses for vehicles and servants. Also, a 12 feet setback from the pavement of the 'Boulevard' was required to preserve the openness of the waterfront setting. Lastly, the ordinances limited the structures bordering the 'Boulevard' and South Battery Street to residential form, prohibiting commercial or manufacturing structures with 410 feet of said boundaries. Passed in November of 1909, these conditions were attached to the aforesaid property for twenty-five years.³¹

Beginning in 1913, dwellings were under construction on the 47 reclaimed acres and today the vast majority of the 191 building lots have been developed. Standing upon what was once marshes and mud flats, an eclectic mix of new homes now exists in a variety of popular twentieth-century architecture styles including: Colonial Revival; Beaux Arts; Georgian Revival; Federal and Neoclassical Revival.³² Many of these homes are now considered some of the most picturesque on the Charleston peninsula (*see* Figure 5.1-5.3, pg. 24). One of the oldest and more notable dwellings was constructed in 1913 (52 Murray Boulevard) for Mr. C. Bissell Jenkins, the

23

³¹ Lawrence M. Pinckney. "Sale of Boulevard Lots." *City Council Journal*, Charleston, SC, (5/13/1913): 440.

³² Poston, 1997, 295.





Fig 5.1-5.3: Notable dwelling houses include the C. Bissell Jenkins House (above left), the Dr. Robert Barnwell Rhett House (above right), and the Tristram Hyde House (below). (Sources: Photographs by Wren Farrar)



originator of the reclamation project.³³ Other distinguished homes on the Boulevard include the Dr. Robert Barnwell Rhett residence and the Tristam T. Hyde residence (46 and 74 Murray Boulevard, respectively). Yet without the architect these structures would have never existed and thus mention must be given on the individuals and firms that created these beautiful dwelling houses.

The most significant architects to design houses on the Boulevard area were both native South Carolinians. Albert W. Todd and Albert Simons are two architects responsible for some of the most beautiful and cherished houses on Murray Boulevard.

Simons (1890-1980) was born in Charleston and was educated at the College of Charleston and the University of Pennsylvania. After working as a draftsman in Baltimore and teaching architecture at Clemson College he returned in 1917 to take a position with the esteemed Charleston architect Albert W. Todd. In 1920, Simons established an independent practice and later during that same year became partners with Samuel Lapham Jr. The firm of Simons and Lapham was acknowledged as a pioneer of historic renovations and alterations as well as for its in-depth knowledge of South Carolina's architectural history.³⁴ In 1928, Dr. Robert B. Rhett hired Simons and Lapham to design the impressive brick residence located at 46 Murray Boulevard. Well-versed in the Charleston's Neoclassical tradition, Simons and Lapham produced an exquisite contemporary adaptation of a revival style dwelling that closely emulates the numerous Federal style dwellings on the peninsula.³⁵ Simons and Lapham continued their sumptuous practice of historic architecture and academic study for much of the twentieth-century, gaining notoriety and appreciation throughout the Charleston and greater architectural preservation community.

_

³³ Ibid. 313.

³⁴ John E. Wells and Robert E. Dalton, *The South Carolina Architects, 1885-1935: A Biographical Dictionary.* (Richmond, VA: The New South Architectural Press, 1992), 161.

³⁵ Poston, 1997, 313.

Albert Whitner Todd (1856-1924) was born in Anderson, South Carolina where he worked as a young man as a contractor and builder. Young and ambitious he gained his architectural license in 1877 at the age of twenty-one. After practicing architecture for a period of years in Augusta, Georgia, Todd relocated to Charleston in 1889, where he maintained his practice until his death. Similar to Simmons' architectural career, Todd was primary involved with restoring and remodeling many of the downtown's historic structures. Paralleling his career as an architect, Todd was elected as a state legislator in 1910 and later served as a state senator from 1917 until his death.³⁶ In 1914, Todd was commissioned by Mayor Tristam T. Hyde to design a handsome Neoclassical Revival style residence at 74 Murray Boulevard. An impressive two-story, Ionic-columned portico with Neoclassical features, such as the front door and window trim, was the result of Todd's superb architectural mind.³⁷ Today, this dwelling house is one of the finest to behold on the scenic waterfront drive. As one of Todd's last projects before his passing, his design of the Tristram T. Hyde house was certainly among his finest.

In 1939, the city sold the last of the 95 lots of the reclaimed 'Boulevard' area. Although the residences sited on Murray Boulevard are only recent arrivals in Charleston's renowned list of historic structures, they have become some of the most appreciated by locals and visitors alike. In part due to their scenic location as well as due of the astuteness of the individuals who created them, Murray Boulevard's waterfront dwelling homes have perhaps accomplished Mayor Rhett's "dream" of the "most beautiful series of parks, drives, pleasure grounds and homes that can be found in the world."³⁸

_

³⁶ Wells and Dalton, 1992, 181.

³⁷ Poston, 1997, 316.

³⁸ Charleston City Yearbook, 1909, appendix 19.

CHAPTER VI

Survey Analysis

The purpose of this analysis is to assess the historic integrity of the Murray Boulevard Survey area in comparison to its immediate neighborhood as well as its place within the historic Charleston peninsula. This assessment includes not only the individual properties and their respective structures but also the urban design and functionality of the survey area as a whole. The National Register outlines seven aspects of integrity that are used to determine the significance of a locality as a historic resource.³⁹ Pertaining to the analysis of the Murray Boulevard survey area the points to be discussed include: location, design, setting, materials, workmanship, feeling, and lastly, association.

Location

Location is defined by the U.S. Department of the Interior, National Parks Service (NPS), as "the place where the historic property was constructed or the place where the historic event took place" and integrity to location "refers to whether the property has been moved or relocated since its construction." When discussing location in this context, the majority of historic properties contained within the 'Boulevard' survey area are original to their location and thus preserving their integrity. Location has been preserved on the 'Boulevard' largely due to the building ordinances originally passed in 1909. With exception to a few duplexes and apartments, the majority of residences remain single-family dwellings maintaining the original function of the area as a residential district. And even though pedestrian and motorist traffic has increased due to Charleston's thriving tourism industry, the neighborhood's character of location—a scenic waterfront residential district—has not been compromised in the least. Currently a designated

³⁹ "Integrity: Guidelines for Evaluating and Documenting Historic Aids to Navigation to the National Register of Historic Places (Bulletin 34)." U.S. National Park Service - Experience Your America. http://www.nps.gov/history/nr/publications/bulletins/nrb34/nrb34_8.htm (accessed August 4, 2010)

⁴⁰ Ibid.

Historic District, Murray Boulevard and the surrounding area has in the past and continues to maintain its integrity of location.

Setting and Feeling

Apart from the area's scenic physical location, the 'Boulevard's' setting and feeling are quite exceptional and distinct. The neighborhood is set in one of the most picturesque as well as rare locals on the entire peninsula. Instead of experiencing the stale humidity of the crowded downtown districts a visitor to this area is welcomed by refreshing salt breezes and the abundant, open spaces resulting from the spilling of the peninsular landmass into the vastness of the Charleston harbor and Atlantic Ocean beyond. It is here that the organic and pristine quality of the immense marine landscape is emulated by the aesthetic character of the 'Boulevard' neighborhood. As with any boundary, there is always a risk of visual awkwardness and disharmony. Yet like a grand residential wharf, the 'Boulevard' area welcomes the sights, sounds, and tastes of the open waters in a successful 'marriage' of land and sea. This feeling of fluidity of space can be partially attributed to the ingenious planning of the waterfront thoroughfare. The lower western peninsula does not simply terminate into the harbor but instead undergoes a seemingly natural metamorphosis. The housing setbacks and a profusion of florid vegetation allow for the smooth introduction of the sidewalk and roadway that begins its transformation from urban to rural at the dividing barrier planted with whispering palmetto trees. To walk through the Palmetto barrier is similar in feeling to emerging from a dense forest into an open pasture. The city melts behind the visitor as an expansive maritime landscape of open water, barrier islands, and limitless sky reveals itself at the Battery sea walk of the southernmost tip of the peninsula. Therefore 'Boulevard' area, with its transformative sense of feeling, ranks among not only the finest settings in Charleston but also one of its most creatively planned and executed urban designs.

Design

The NPS defines design as "the composition of elements that constitute the form, plan, space, structure, and style of a property." The physical arrangement of the survey area is one of the most successful on the peninsula in regards to form, plan, and space. And since its inception, the plan of the 'Boulevard' has changed very little and continues to function as originally intended. What has changed is the high volume of pedestrian and vehicle traffic resulting from the growth of Charleston's tourism industry. Yet, these changes have had little to no adverse effects negatively impacting the integrity of design of the area. This feature results from the astute planning of the designers of Murray Boulevard, whom understood the uniqueness and majesty of the reclaimed landmass.

Street Layout

The street layout, specified by the administration of Mayor Rhett in 1909, is wide, open, and quite refreshing in a city whose infrastructure was designed for horse-drawn carriages. And even though the street design has gone unchanged for more than a century, it still functions and accommodates the more materialistic, faster-paced affairs of contemporary society.

Open Space

Aside from the liberally sized dimensions of the roadway, the area enjoys an abundance of open space by way of large pedestrian walkways and the renowned Battery Promenade and sea wall. Much of the sense of openness results from the required 12 feet setback specified by the building ordinances or 1909. At the Lower Peninsula, the constrictive nature of the city seems to melt away into the open space of the 'Boulevard' and the harbor beyond, dismissing all manner of the common urban nuisances.

29

⁴¹ Ibid.

Lot Size

Paralleling other elements of design, the layout of the individual lots in the survey area is spacious, open, and rare to traditional building lot design and dimensions of the Lower Peninsula. As laid out by the 1909 building ordinances, lots facing the riverfront drive cannot be less than 57 feet in width nor less than 130 feet in depth. Also, lots cannot be subdivided to a smaller frontage than 45 feet and could only contain one residential structure, excluding outhouses for vehicles and servants. However, the majority of lots are actually larger in size than the minimum frontage and some lots have even been combined to create some of the largest residential spaces in Charleston.

Building Styles

The majority of the houses surveyed were constructed prior to 1950. Out of the 91 properties surveyed, 67 or 74% were erected pre-1950 while the remaining 24 were erected after 1950.

An eclectic mix of architectural styles—both contemporary and revival, traditional and unconventional—can be observed amidst the dwelling houses of the 'Boulevard' area. The architecture of the neighborhood consists of a wide-ranging variety of popular twentieth-century building styles including: Colonial Revival; Beaux Arts; Georgian Revival; American Foursquare; and Federal and Neoclassical Revival.⁴² In most of Charleston's other residential districts this attribute would detract from the character of place and negatively impact the area's urban design and consistency. However this does not occur in the 'Boulevard' neighborhood. The hodge-podge of building styles positively interrupts Charleston's architectural paradigm, allowing for the modern and historic to harmoniously exist aside one another.

-

⁴² Poston, 1997, 295.

Building Types, Elements, and Materials

Building type refers to the physical arrangement of the plan and façade of a structure. This aspect coincides with building elements and materials or the specific features that make up a structure such as roof shape or exterior wall materials. Combined, building types, elements, and materials are used to identify and describe the overall form of an individual structure as well as the general rhythm of a district or neighborhood. For the most part, the building types of the 'Boulevard' district are similar and cohesive in visual form. The homes of the area are predominately large single-family residences constructed by the middle to upper-middle socioeconomic classes. The majority of houses range from heights of two to two and a half stories arranged most commonly in a square, rectangle, or t-shaped plan. This aspect greatly enhances the neighborhood rhythm however due to the large lot size, avoids the bland repetition inherent in other residential districts. The expansive building lots allow the houses an individual expression of character whilst the vibrant growth of live oaks and respective landscaping lends to seamlessly tie the general flow of the neighborhood character. Other improving attributes are evident in the use of building materials. Out of the 91 houses surveyed, 71 featured exterior walls built of brick, while only 9 featured weatherboarding and 11 featured stucco. The combined physical arrangement of all of the elements discussed above result in a smooth continuity of physical form and building type within the general district yet the large variety of architectural styles, maintains the character of the individual dwelling house effectively avoiding monotony.

Association

Association is defined by the NPS as a "direct link between a property and the event or person for which the property is significant." In this context, there exists little significance of association outside of the local atmosphere of Charleston society. The most significant event to occur in the area is perhaps the construction

_

⁴³ Ibid.

of the landmass itself, converting wild waters into inhabitable real estate. However the definition continues including in this aspect, "integrity of setting, location, design, workmanship, materials, and feeling combine to convey integrity of association."⁴⁴ In this regard, the 'Boulevard' area exhibits a great level of integrity of association as it displays significant and successful attributes pertaining to all of the elements stated above. As mentioned before, the location, setting, and feeling of this area exist almost absolutely with not only the built environment but also the natural environment. The meeting of these two worlds can often result in a brutish compromise of character and aesthetic from one or the other. However due to the steadfast dedication and ingenuity of its planning efforts as well as a bit of chance, the residential district of Murray Boulevard and adjacent streets has accomplished this feat in an almost ideal form.

Similar to the success of its form, the function of the 'Boulevard' area has not only been preserved but also has improved throughout the years. Originally, more or less reserved for the more affluent, the form and function of the area now effectively contributes to the community and enhances the association of the greater public of Charleston and abroad. Today, all locals and visitors from all socioeconomic classes enjoy on a daily basis the plentiful amenities of the 'Boulevard'. Tourists abound to this destination in search of the rewarding scenery, architectural significance, and welcoming character of this residential district. All the while, resident families do not seek refuge from the masses of visitors but instead embrace the sense of community and partaking in any excuse to get outdoors and engage in social activities. The area is also frequented by fisherman hoping to catch the night's meal as well as by recreationalist of all sorts taking advantage of the invigorating breeze and multi-functionality of the 'Boulevard'.

All of the elements aforementioned culminate at the 'Boulevard" area to provide an unwavering sense of association and a vibrant sense of community unique among Charleston's traditional society and historic urban fabric.

_

⁴⁴ Ibid.

Analysis Summary

During the planning process and evolving over the duration of this HRS project several questions were put forth concerning the survey area: How has the historic and architectural form changed and developed over the years? Similarly, how well or poorly has the functionality 'Boulevard" area been maintained and evolved since its originally intended use? What is the role to be played by the exceptional setting and circumstances of this residential district in the context of the greater city of Charleston? And above all, has the integrity of the 'Boulevard' area's character been preserved in the past, present, and will it continue into the future. At first uncertain, the answers to these questions have become more evident.

The expectations of the intended form and function for the originators of the 'Boulevard' reclamation project have been well realized if not exceeded. Today, the neighborhood remains one of Charleston's finest residential districts and has increased significantly in value and desired locale since the first houses were erected in 1912. It has achieved this level of notoriety because of the dedicated perseverance of its form and design. Although its purposes have expanded with the changing times, the 'Boulevard' still functions as a charming waterfront drive open to all as a destination of magnificent beauty and association. Whether a visitor wishes to be among many or to seek solitude, the neighborhood provides a setting from which one can escape the urban realm and enter into a more personal and intimate sense of place. In the broader context of the peninsula, this area plays many roles in contributing to the urban dynamics. It is both a private and public space that successfully reconciles the more often than not contrasting realms of life. It is a neighborhood of homes and an expansive urban park, with dual yet harmonious personalities to match. Yet most significantly, the South Battery is one of the most sought after and memorable destinations in Charleston, where both local and visitor alike is likely to trace some of their most fondest experiences. In conclusion, the Murray Boulevard residential district is still young in its developmental history relative to the settlement of historic city of Charleston. However what it lacks in historical age it makes up for in its brilliantly unique

character and the overwhelmingly successful dynamics of its form and function. There is truly no other place in Charleston where the drama of urban existence unfolds so naturally and harmoniously within the greater context of human civilization and society.

CHAPTER VII

Conclusion

Upon completion of the 'Boulevard' historic resource survey the author's understanding of not only the lower western peninsula but also the city of Charleston was immensely broadened yet at the same time refined. The city is a creature, incessantly changing in relation to its dynamics and its form, not driven by the forces of nature but by the hands of humankind. Progress, in the modern understanding, is what propels individuals to strive for the advancement of civilization and results in the ever evolving built environment the majority of the world's population now inhabits. This inherent desire for upward mobility is most evident in the United States, where one enjoys the opportunity to control their destiny. It is sentiments such as these that enabled Andrew B. Murray, who grew up in an orphan house, to become one the most successful and generous denizens of twentieth century Charleston. Yet the time of individuals is fleeting, so after his passing Mr. Murray bestowed upon the community a gift—Murray Boulevard.

Thus, my understanding of this project was expanded well beyond its initial intentions. Equally, my comprehension of historic preservation was elevated to the realization that without the efforts by unlikely individuals to improve and preserve their civilization human advancement would cease to exist.

It is my hope that like-minded individuals as well as the preservation professionals in the city of Charleston can use the HRS of the 'Boulevard' area in the future for research and advancement. My intentions on completing this report are that my efforts and findings can somehow apply to all who either have or are willing to invest their time, creativity, and intellect into the respective communities of which without they would not be the individuals they are today. Similarly, my efforts were intended to produce an accurate and updated final historic resource survey of the lower western peninsula residential district that could potentially facilitate the formulation of future preservation plans within the city of Charleston.

The physical and social state of the 'Boulevard' area is positive and inspiring. The success of this area is contingent on not only the planners of the original design but also to the municipal governments dedication to its historic integrity as well as the people who live and recreate in this neighborhood. Without public interest and support, this locale would not have ever realized the unique and benevolent character of setting, feeling, and community that it enjoys today. From its initial construction in 1909 until present day, the "dream" of a "great Palmetto avenue" of Mayor Rhett's "City of To-morrow" has been actualized today, marking a triumph for not only the city of Charleston but also the advancement of civilization.⁴⁵

_

⁴⁵ Charleston City Yearbook, 1909, appendix 19.

References

Book/Journal Sources

Charleston City Yearbook, 1909. Charleston: Walker, Evans, and Cogswell Co., 1910. Charleston City Yearbook, 19010. Charleston: Walker, Evans, and Cogswell Co., 1911. Charleston City Yearbook, 1911. Charleston: Walker, Evans, and Cogswell Co., 1912 Charleston City Yearbook, 1912. Charleston: Walker, Evans, and Cogswell Co., 1913 Charleston City Yearbook, 1917. Charleston: Walker, Evans, and Cogswell Co., 1918 Charleston City Yearbook, 1918. Charleston: Walker, Evans, and Cogswell Co., 1919 Charleston City Yearbook, 1919. Charleston: Walker, Evans, and Cogswell Co., 1920 Fleetwood, William C.. Tidecraft: The Boats of South Carolina, Georgia, and Northeastern Florida, 1550-1950. First Edition Thus ed. Tybee Island: Wbg Marine Press, 1995.

Pinckney, Lawrence M.. *Sale of Boulevard Lots.* City Council Journal, Charleston, SC, 5/13/1913.

Poston, Jonathan H.. *The Buildings of Charleston: A Guide to the City's Architecture*. Columbia, South Carolina: University of South Carolina Press, 1997.

Rosen, Robert N.. *A Short History of Charleston*. Columbia, South Carolina: The University of South Carolina Press, 1997.

Wells, John E., and Robert E. Dalton. *The South Carolina Architects, 1885-1935: A Biographical Dictionary.* Richmond, Virginia: The New South Architectural Press, 1992.

Whitelaw, Robert N.S., and Alice F. Levkoff. *Charleston Come Hell or High Water: A History in Photographs*. Columbia, South Carolina: R. L Bryan Co., 1975.

Newspaper Sources

The Charleston Evening Post, "Before Murray Boulevard Came Into Existence,"

August 29, 1938.

The Charleston Evening Post, "Before Murray Boulevard Changed Charleston's Shoreline," December 2, 1938.

The State (Columbia), "Before the Boulevard Boats Tied Up Here," February 12, 1938.

Cauthen, Jennings. "Boulevard Was Financial Nightmare." *The Charleston Evening Post*, December 14, 1951, sec. Third.

The News and Courier (Charleston), "Do You Know Your Charleston: Battery and Boulevard?," December 4, 1933.

The News and Courier (Charleston), "Do You Know Your Charleston: Murray Boulevard," October 2, 1933.

The News and Courier (Charleston), "Do You Know Your Charleston: The Boulevard," January 19, 1931.

Fitzgerald, Hortense. "Boulevard Rose From Mire." *The Charleston Evening Post*, August 23, 1957.

The News and Courier (Charleston), "New Murray Boulevard Lights Proposed," June 9, 1962.

Web Sources

"Integrity: Guidelines for Evaluating and Documenting Historic Aids to Navigation to the National Register of Historic Places (Bulletin 34)." U.S. National Park Service - Experience Your America.

http://www.nps.gov/history/nr/publications/bulletins/nrb34/nrb34_8.htm (accessed August 4, 2010)

Photographic Sources

Figure

1.1: Changes in the Land Mass of the Peninsula

Whitelaw, Robert N.S., and Alice F. Levkoff. *Charleston Come Hell or High Water: A History in Photographs*. Columbia, South Carolina: R. L Bryan Co., 1975. (Taken from pg. XII of the Introduction)

- 2.1: Boulevard Area Survey Map
- 2.2: Intensive Survey From, pg. 1
- 2.3: Intensive Survey From, pg. 2
- 3.1: 1872 Lithograph of the Charleston Peninsula, by C.N. Drie

"Historical Map - Charleston, SC - 1872." 1-World Maps Online. http://www.worldmapsonline.com/historicalmaps/kr-1872-charleston.htm (accessed July 5, 2010).

3.2: The Bombardment of Fort Sumter

Rosen, Robert N.. *A Short History of Charleston*. Columbia, South Carolina: The University of South Carolina Press, 1997. (Taken from pg. 100)

4.1: Gibbes Street Prior to 1909 Boulevard Project

The Charleston Evening Post, "Before Murray Boulevard Changed Charleston's Shoreline," December 2, 1938.

4.2: Commercial Establishments on Ashley River

Whitelaw, Robert N.S., and Alice F. Levkoff. *Charleston Come Hell or High Water: A History in Photographs*. Columbia, South Carolina: R. L Bryan Co., 1975. (Taken from pg. 149)

4.3: Chisolm Mill

Whitelaw, Robert N.S., and Alice F. Levkoff. *Charleston Come Hell or High Water: A History in Photographs*. Columbia, South Carolina: R. L Bryan Co., 1975. (Taken from pg. 98)

<u>4.4</u>: South Battery and *Gibbes Street, circa 1909*

Poston, Jonathan H.. The Buildings of Charleston: A Guide to the City's Architecture.

Columbia, South Carolina: University of South Carolina Press, 1997. (Taken from pg. 295)

4.5: A Long Line of Piles

The Charleston Evening Post, "Before Murray Boulevard Came Into Existence," August 29, 1938.

4.6: The Boulevard Sea-wall

Whitelaw, Robert N.S., and Alice F. Levkoff. *Charleston Come Hell or High Water: A History in Photographs*. Columbia, South Carolina: R. L Bryan Co., 1975. (Taken from pg. 205)

4.7: Sea-wall after Filling

Cauthen, Jennings. "Boulevard Was Financial Nightmare." *The Charleston Evening Post*, December 14, 1951, sec. Third.

4.8: East Battery Wall and Promenade

Charleston City Yearbook, 1911, 252.

4.9: White Point Gardens Riverfront Walk

Whitelaw, Robert N.S., and Alice F. Levkoff. *Charleston Come Hell or High Water: A History in Photographs*. Columbia, South Carolina: R. L Bryan Co., 1975. (Taken from pg. 160)

4.10: Development along the Boulevard

Unknown, 'Murray Boulevard Flyer'

4.11: The Completed Murray Boulevard

The News and Courier (Charleston), "Do You Know Your Charleston: The Boulevard," January 19, 1931.

<u>5.1</u>: *C. Bissell Jenkins House*

Photographed by author

5.2: Dr. R. Barnwell Rhett House

Photographed by author

5.3: Tristram Hyde House

Photographed by author

APPENDIX A

Historic Resource Surveys of Boulevard Area

Statewide Survey of Historic Properties

State Historic Preservation Office South Carolina Department of Archives and History 8301 Parklane Road

tympanum.

Columbia, SC 29223-4905 (803) 896-6100

Status County Site No.

Quadrangle Name:

Control Number:

Tax Number:

intensive Su	rvey Form								
Identificatio	n								
Historic Name:	N/A								
Common Name	e: N/A								
Address/Location	on: 32 Murray Bo	oulevard							
City: Charlestor	ı			Coun	ty: Charles	ston			
Vicinity of: Sout	h Battery								
Ownership:	☑ Private☐ Corporate☐ City☐ County	☐ State ☐ Federal ☐ Unknown/Other		0 ,		☑ Building☐ Site☐ Structure☐ Object			
Historical Use:	☒ single dwelling☐ multi dwelling	☐ commercial ☐ other			nt Use:	Single dwelling			
SHPO National ☐ Eligible ☐ Not Eligible ☐ Contributes to E ☒ Contributes to Li Other Designati	isted District	☐ Pote☐ ☐ List☐ ☐ Det	entially Eligible	r Object	ion				
Property De	scription								
Construction Da	onstruction Date: 1929 Stories:				Construction Method: ⊠ Frame				
Alteration Date: N/A		2 Stories	Log						
Commercial Form: N/A		☐ 2 ½ Stories ☐ Stories ☐ Other:		☐ Steel ☐ Other:		:			
Historic Core SI ⊠ Rectangular □ Square □ L □ T □ U	hape: H Octagonal Irregular Other:		Exterior Walls: Weatherboard Beaded Weatherboard Shiplap Flushboard Wood Shingle Stucco	oard	☐ Tabby ☐ Brick ☐ Brick Ver ☐ Stone Ver ☐ Cast-Sto ☐ Marble	eneer	Asphalt Synthet Asbesto Pigmen Other:	ic siding	
Roof Features Materials: Slat Shape: Gabled			Foundation: Not Visible Brick Pier Brick Pier with Fill Brick		Stuccoed Stone Pic Stone Concrete	er	· [☐ Slab Construction☐ Basement☐ Raised Basement☐ Other:	
Porch Features Width: N/A Shape: Two-tie	ered front portice	0							

Significant Architectural Features: The two-tiered pedimented front-portico features an oversized elliptical window in the

Intensive Survey Form

Alterations: N/A

Architect(s)/Builder(s): N/A

Historical Information

Historical Information: N/A

Source of Information:

"Charleston County GIS." Charleston County Government. ccgisweb.charlestoncounty.org/website/Charleston/viewer.htm (accessed June 14, 2010).

Photographs

Roll No. Neg. No. View of

Use Grid for Sketching



Attach Photographs Here



Program Management Recorded by: Wren Farrar

Recorded by: Wren Farra Date Recorded: 6/18/10

Statewide Survey of Historic Properties Control Number: **State Historic Preservation Office** Status County Site No. South Carolina Department of Archives and History Quadrangle Name: 8301 Parklane Road Columbia, SC 29223-4905 (803) 896-6100 Tax Number: Intensive Survey Form Identification Historic Name: Archibald Baker Jr. House Common Name: N/A Address/Location: 36 Murray Boulevard City: Charleston, SC County: Charleston Vicinity of: South Battery Ownership: Category: □ Private ☐ State ■ Building ☐ Federal ☐ Corporate ☐ Site ☐ City ☐ Unknown/Other ☐ Structure ☐ County ☐ Object Historical Use: ⊠ single dwelling commercial Current Use: ☐ commercial multi dwelling ☐ other multi dwelling ☐ other SHPO National Register Determination of Eligibility: ☐ Eligible ☐ Not Eligible ☐ Potentially Eligible Listed ☐ Contributes to Eligible District ☐ Determined Eligible/Owner Objection □ Contributes to Listed District ☐ Removed from NR Other Designation: **Property Description** Construction Date: 1938 Stories: Construction Method: ☐ 1 ½ Stories Alteration Date: N/A Log Steel ☐ 2 Stories 2 ½ Stories Commercial Form: N/A ☐ Stories Other: Other: Historic Core Shape: **Exterior Walls:** Rectangular Square L T □Н ☐ Weatherboard ☐ Tabby ☐ Asphalt roll ☐ Beaded Weatherboard Brick ☐ Octagonal ☐ Synthetic siding Irregular ☐ Shiplap ☐ Brick Veneer ☐ Asbestos shingle Other: ☐ Pigmented Structural Glass ☐ Flushboard Stone Veneer ☐ Wood Shingle Cast-Stone ☐ Other: ☐ Stucco ☐ Marble Roof Features Foundation: ☐ Not Visible ☐ Stuccoed Masonry ☐ Slab Construction Materials: Asphalt Shingles ☐ Brick Pier ☐ Stone Pier ☐ Basement Shape: Cross-gabled

Porch Features Width: N/A

Shape: 2-story pedimented portico

Significant Architectural Features: Temple of the Winds columns supporting the impressive pedimented portico featuring an oval window in the tympanum.

☐ Stone

☐ Concrete Block

☐ Raised Basement

Other:

☐ Brick Pier with Fill

Brick

Intensive Survey Form

Site No.:

Alterations: N/A

Architect(s)/Builder(s): N/A

Historical Information

Historical Information: This Colonial Revival house with Neoclassical features was built by Charleston physician Dr. Archibald Baker Jr., son of the founder of Baker Memorial Hospital.

Source of Information:

"Charleston County GIS." Charleston County Government. ccgisweb.charlestoncounty.org/website/Charleston/viewer.htm (accessed June 14, 2010).

Poston, Jonathan H.. *The Buildings of Charleston: A Guide to the City's Architecture*. Columbia, South Carolina: University of South Carolina Press, 1997.

Photographs

Roll No. Neg. No. View of

Use Grid for Sketching



Attach Photographs Here



Program Management

Recorded by: Wren Farrar Date Recorded: 6/16/10

Statewide Survey of Historic Properties Control Number: **State Historic Preservation Office** Status County Site No. South Carolina Department of Archives and History Quadrangle Name: 8301 Parklane Road Columbia, SC 29223-4905 (803) 896-6100 Tax Number: Intensive Survey Form Identification Historic Name: N/A Common Name: N/A Address/Location: 38 Murray Boulevard City: Charleston County: Charleston Vicinity of: South Battery Ownership: Category: □ Private ☐ State ■ Building ☐ Corporate ☐ Federal ☐ Site ☐ Unknown/Other ☐ City ☐ Structure ☐ County ☐ Object Historical Use: ⊠ single dwelling commercial Current Use: \square commercial multi dwelling ☐ other multi dwelling ☐ other SHPO National Register Determination of Eligibility: ☐ Eligible ☐ Not Eligible ☐ Potentially Eligible Listed ☐ Contributes to Eligible District ☐ Determined Eligible/Owner Objection □ Contributes to Listed District ☐ Removed from NR Other Designation: **Property Description** Construction Date: 1910 Construction Method: Stories: ☐ 1 ½ Stories Alteration Date: N/A Log Steel □ 2 Stories 2 ½ Stories Commercial Form: N/A ☐ Stories Other: Other: **Exterior Walls:** Historic Core Shape: ☐ Rectangular ☐ Square ☐ L □Н ☐ Weatherboard ☐ Tabby ☐ Asphalt roll ☐ Beaded Weatherboard Brick ☐ Octagonal ☐ Synthetic siding Irregular ☐ Shiplap ☐ Brick Veneer ☐ Asbestos shingle Other: ☐ Pigmented Structural Glass ☐ Flushboard Stone Veneer ☐ Wood Shingle Cast-Stone ☐ Other: ☐ Stucco ☐ Marble Roof Features Foundation:

Porch Features Width: 4 Bay

Shape: 2nd story on south elevation

Materials: Asphalt shingles

Shape: Gable-ended

Significant Architectural Features: N/A

☐ Stuccoed Masonry

☐ Stone Pier

☐ Concrete Block

☐ Stone

☐ Slab Construction

☐ Raised Basement

☐ Basement

Other:

☐ Not Visible

☐ Brick Pier

Brick

☐ Brick Pier with Fill

Intensive Survey Form Site No.:

Alterations: N/A

Architect(s)/Builder(s): N/A

Historical Information

Historical Information: N/A

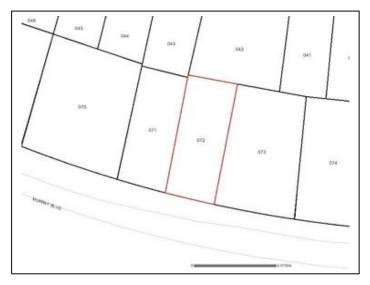
Source of Information:

"Charleston County GIS." Charleston County Government. ccgisweb.charlestoncounty.org/website/Charleston/viewer.htm (accessed June 14, 2010).

Photographs

Roll No. Neg. No. View of

Use Grid for Sketching



Attach Photographs Here



Program Management Recorded by: Wren Farrar

Date Recorded: 6/18/10

Statewide Survey of Historic Properties Control Number: **State Historic Preservation Office** Status County Site No. South Carolina Department of Archives and History Quadrangle Name: 8301 Parklane Road Columbia, SC 29223-4905 (803) 896-6100 Tax Number: Intensive Survey Form Identification Historic Name: N/A Common Name: N/A Address/Location: 40 Murray Boulevard City: Charleston County: Charleston Vicinity of: South Battery Ownership: Category: □ Private ☐ State ■ Building ☐ Corporate ☐ Federal ☐ Site ☐ City ☐ Unknown/Other ☐ Structure ☐ County ☐ Object Historical Use: ⊠ single dwelling commercial Current Use: ☐ commercial multi dwelling ☐ other multi dwelling ☐ other SHPO National Register Determination of Eligibility: ☐ Eligible ☐ Not Eligible ☐ Potentially Eligible Listed ☐ Contributes to Eligible District ☐ Determined Eligible/Owner Objection □ Contributes to Listed District ☐ Removed from NR Other Designation: **Property Description** Construction Date: 1935 Stories: Construction Method: ☐ 1 ½ Stories Alteration Date: N/A Log Steel ☐ 2 Stories 2 ½ Stories Commercial Form: N/A ☐ Stories Other: Other: Historic Core Shape: **Exterior Walls:** Rectangular □Н ☐ Weatherboard ☐ Tabby ☐ Asphalt roll ☐ Beaded Weatherboard Brick ☐ Octagonal ☐ Synthetic siding Irregular ☐ Shiplap ☐ Brick Veneer ☐ Asbestos shingle Other: ☐ Pigmented Structural Glass ☐ Flushboard Stone Veneer ☐ Wood Shingle Cast-Stone ☐ Other: ☐ Stucco ☐ Marble

Porch Features
Width: N/A

Shape: Gabled

Roof Features

Shape: Two-tiered front piazza

Materials: Asphalt shingles

Significant Architectural Features: Many elements reflect the numerous Colonial revival dwellings in the surrounding area such as the front piazza.

☐ Stuccoed Masonry

☐ Stone Pier

☐ Concrete Block

☐ Stone

☐ Slab Construction

☐ Raised Basement

☐ Basement

Other:

Foundation:

☐ Not Visible

☐ Brick Pier

Brick

☐ Brick Pier with Fill

Intensive Survey Form Site No.:

Alterations: N/A

Architect(s)/Builder(s): N/A

Historical Information

Historical Information: N/A

Source of Information:

"Charleston County GIS." Charleston County Government. ccgisweb.charlestoncounty.org/website/Charleston/viewer.htm (accessed June 14, 2010).

Photographs

Roll No. Neg. No. View of

Use Grid for Sketching



Attach Photographs Here



Program Management Recorded by: Wren Farrar

Recorded by: Wren Farr Date Recorded: 6/18/10

Statewide Survey of Historic Properties Control Number: **State Historic Preservation Office** Status County Site No. South Carolina Department of Archives and History Quadrangle Name: 8301 Parklane Road Columbia, SC 29223-4905 (803) 896-6100 Tax Number: Intensive Survey Form Identification Historic Name: Dr. Robert Barnwell Rhett House Common Name: N/A Address/Location: 46 Murray Boulevard City: Charleston, SC County: Charleston Vicinity of: South Battery Ownership: Category: □ Private ☐ State ■ Building ☐ Corporate ☐ Federal ☐ Site ☐ City ☐ Unknown/Other ☐ Structure ☐ County ☐ Object Historical Use: ⊠ single dwelling ☐ commercial Current Use: \square commercial multi dwelling ☐ other multi dwelling ☐ other SHPO National Register Determination of Eligibility: ☐ Eligible ☐ Not Eligible ☐ Potentially Eligible Listed ☐ Contributes to Eligible District ☐ Determined Eligible/Owner Objection □ Contributes to Listed District ☐ Removed from NR Other Designation: **Property Description** Construction Date: 1928 Stories: Construction Method: ☐ 1 ½ Stories Alteration Date: N/A Log Steel ☐ 2 Stories 2 ½ Stories Commercial Form: N/A ☐ Stories Other: Other: Historic Core Shape: **Exterior Walls:** Rectangular Square L T □Н ☐ Weatherboard ☐ Tabby ☐ Asphalt roll ☐ Beaded Weatherboard Brick ☐ Octagonal ☐ Synthetic siding Irregular Asbestos shingle ☐ Shiplap ☐ Brick Veneer Other: ☐ Pigmented Structural Glass ☐ Flushboard Stone Veneer ☐ Wood Shingle Cast-Stone ☐ Other: ☐ Stucco ☐ Marble Roof Features Foundation:

Porch Features
Width: N/A

Shape: Hipped

Shape: 2-story East-facing piazza

Materials: Slate crowned with ridge tile

Significant Architectural Features: A double curvilinear stair rises onto the Neoclassical portico supported by Tuscan columns.

☐ Not Visible

☐ Brick Pier

Brick

☐ Brick Pier with Fill

☐ Stuccoed Masonry

☐ Stone Pier

☐ Concrete Block

☐ Stone

☐ Slab Construction

☐ Raised Basement

☐ Basement

Other:

Intensive Survey Form

Alterations: N/A

Architect(s)/Builder(s): Albert Simmons and Samuel Lapham, architects.

Historical Information

Historical Information: Well-versed in Charleston's Neoclassical tradition, the architectural partnership of Simmons and Lapham designed this home for Dr. and Mrs. Robert Barnwell Rhett intending to reflect other Federal dwellings in the city.

Source of Information:

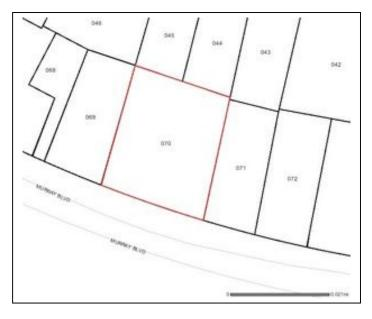
"Charleston County GIS." Charleston County Government. ccgisweb.charlestoncounty.org/website/Charleston/viewer.htm (accessed June 14, 2010).

Poston, Jonathan H.. *The Buildings of Charleston: A Guide to the City's Architecture*. Columbia, South Carolina: University of South Carolina Press, 1997.

Photographs

Roll No. Neg. No. View of

Use Grid for Sketching



Attach Photographs Here

Site No.:



Program ManagementRecorded by: Wren Farrar

Date Recorded: 6/16/10

Statewide Survey of Historic Properties

State Historic Preservation Office South Carolina Department of Archives and History 8301 Parklane Road

Columbia, SC 29223-4905 (803) 896-6100 Tax Number:

Control Number:

Quadrangle Name:

Status County Site No.

Intensive	Survey	Form
-----------	--------	-------------

intensive Su	irvey Form								
Identificatio	n								
Historic Name:	G. Abbott Middle	eton House							
Common Name	e: N/A								
Address/Location	on: 48 Murray Bo	oulevard							
City: Charlestor	า			Coun	ty: Charles	ston			
Vicinity of: Sout	h Battery								
Ownership:	☑ Private☐ Corporate☐ City☐ County	☐ State ☐ Federal ☐ Unknown/Other		Cate	Category:		☑ Building☐ Site☐ Structure☐ Object		
Historical Use:	☑ single dwelling☐ multi dwelling	☐ commercial ☐ other		Curre			e dwelling dwelling	☐ commercial ☐ other	
SHPO National Register Determination of Eligibility: Eligible									
Property De	Property Description								
Construction Date: 1930 Stories:				Construction Method:					
Alteration Date: N/A		☐ 1 ½ Stories ☐ 2 Stories ☐ 2 ½ Stories ☐ Stories ☐ Other:	⊠ Frame □ Log □ Steel □ Other:						
Commercial Fo	rm: N/A		☐ Otner.						
Historic Core Sl □ Rectangular ⊠ Square □ L □ T □ U	hape: H Octagonal Irregular Other:		Exterior Walls: Weatherboard Beaded Weatherb Shiplap Flushboard Wood Shingle Stucco	oard	☐ Tabby ☐ Brick ☐ Brick Vei ☐ Stone Vei ☐ Cast-Sto	neer eneer	☐ Asphalt ☐ Synthet ☐ Asbesto ☐ Pigmen ☐ Other:	ic siding	
Roof Features Materials: Asp Shape: Cross-			Foundation: Not Visible Brick Pier Brick Pier with Fill Brick		Stuccoed Stone Pi Stone Concrete	ier	· [Slab Construction Basement Raised Basement Other:	
Porch Features Width: N/A									

Shape: front portico

Significant Architectural Features: This house displays a variety of stylistic precedents evident in elements such as the Georgian Revival door architrave sheltered by the large Neoclassical Revival portico with elongated columns.

Intensive Survey Form

Alterations: N/A

Architect(s)/Builder(s): N/A

Historical Information

Historical Information: This large, early-twentieth century house was constructed for G. Abbott Middleton, a member of the Charleston's leading cotton exporting family. Lt. John F. Kennedy rented a room in the main house while stationed in Charleston in 1942.

Source of Information:

"Charleston County GIS." Charleston County Government. ccgisweb.charlestoncounty.org/website/Charleston/viewer.htm (accessed June 14, 2010).

Poston, Jonathan H.. The Buildings of Charleston: A Guide to the City's Architecture. Columbia, South Carolina: University of South Carolina Press, 1997.

Photographs

Roll No. Neg. No. View of

Use Grid for Sketching



Attach Photographs Here

Site No.:



Program Management

Recorded by: Wren Farrar Date Recorded: 6/16/10

Statewide Survey of Historic Properties Control Number: **State Historic Preservation Office** Status County Site No. South Carolina Department of Archives and History Quadrangle Name: 8301 Parklane Road Columbia, SC 29223-4905 (803) 896-6100 Tax Number: Intensive Survey Form Identification Historic Name: C. Bissell Jenkins House Common Name: N/A Address/Location: 52 Murray Boulevard City: Charleston County: Charleston Vicinity of: South Battery Ownership: □ Private ☐ State Category: ■ Building ☐ Federal ☐ Corporate ☐ Site ☐ City ☐ Unknown/Other ☐ Structure □ County ☐ Object Historical Use: ⊠ single dwelling ☐ commercial Current Use: ☐ commercial multi dwelling ☐ other multi dwelling ☐ other SHPO National Register Determination of Eligibility: ☐ Eligible ☐ Not Eligible ☐ Potentially Eligible Listed ☐ Contributes to Eligible District ☐ Determined Eligible/Owner Objection □ Contributes to Listed District ☐ Removed from NR Other Designation: **Property Description** Construction Date: 1913 Stories: Construction Method: ☐ 1 ½ Stories Alteration Date: 1992 Log Steel ☐ 2 Stories 2 ½ Stories Commercial Form: N/A Other: ☐ Stories Other: Historic Core Shape: **Exterior Walls:** ☐ Rectangular □н ☐ Weatherboard □ Tabby ☐ Asphalt roll Square L ☐ Beaded Weatherboard Brick ☐ Octagonal ☐ Synthetic siding ☐ Shiplap ☐ Brick Veneer ☐ Asbestos shingle ☐ Pigmented Structural Glass Other: ☐ Flushboard Stone Veneer ☐ Wood Shingle Cast-Stone ☐ Other: ☐ Stucco ☐ Marble Roof Features Foundation: ☐ Not Visible ☐ Stuccoed Masonry ☐ Slab Construction Materials: Terra cotta tile ☐ Brick Pier ☐ Stone Pier ☐ Basement Shape: Hipped with gabled-portico ☐ Brick Pier with Fill ☐ Stone ☐ Raised Basement Brick Other: ☐ Concrete Block

Significant Architectural Features: An imposing Tuscan-order front portico built of Summerville brick and trimmed in limestone dominates the front elevation. Heavy modillions are featured on the decorative cornice that serves to accentuate the limestone trim. The hipped roof is covered in striking red-tile and terminates at the roof-top deck enclosed by a balustrade.

Porch Features Width: N/A

Shape: front portico and west side porch

Intensive Survey Form Site No.:

Alterations: renovated and restored 1992.

Architect(s)/Builder(s): Walker and Burden, architects.

Historical Information

Historical Information: C. Bissell Jenkins, the originator of the reclamation project that led to the extension of Murray Boulevard and surrounding streets, was the first to construct a residence on the new thoroughfare. The architectural firm of Walker and Burden delivered to Mr. Jenkins one of the most impressive Colonial Revival style houses built on the peninsula in the early-twentieth century. Sold to president of the Charleston Country Club John B. Farrow in 1927, the house was central as a meeting place for early-twentieth century Charleston high society.

Source of Information:

"Charleston County GIS." Charleston County Government. ccgisweb.charlestoncounty.org/website/Charleston/viewer.htm (accessed June 14, 2010).

Poston, Jonathan H.. *The Buildings of Charleston: A Guide to the City's Architecture*. Columbia, South Carolina: University of South Carolina Press, 1997.

Photographs

Roll No. Neg. No. View of

Use Grid for Sketching



Attach Photographs Here



Program Management

Recorded by: Wren Farrar Date Recorded: 6/16/10

Statewide Survey of Historic Properties Control Number: **State Historic Preservation Office** Status County Site No. South Carolina Department of Archives and History Quadrangle Name: 8301 Parklane Road Columbia, SC 29223-4905 (803) 896-6100 Tax Number: Intensive Survey Form Identification Historic Name: N/A Common Name: N/A Address/Location: 58 Murray Boulevard City: Charleston County: Charleston Vicinity of: South Battery Ownership: Category: □ Private ☐ State ■ Building ☐ Corporate ☐ Federal ☐ Site ☐ Unknown/Other ☐ City ☐ Structure ☐ County ☐ Object Historical Use: ⊠ single dwelling commercial Current Use: \square commercial multi dwelling ☐ other multi dwelling ☐ other SHPO National Register Determination of Eligibility: ☐ Eligible ☐ Not Eligible ☐ Potentially Eligible Listed Contributes to Eligible District ☐ Determined Eligible/Owner Objection ☐ Contributes to Listed District ☐ Removed from NR Other Designation: **Property Description** Construction Date: 1990 Construction Method: Stories: ☐ 1 ½ Stories Alteration Date: N/A Log Steel ☐ 2 Stories 2 ½ Stories Commercial Form: N/A ☐ Stories Other: Other: Historic Core Shape: **Exterior Walls:** Rectangular Square L T □Н ☐ Weatherboard ☐ Tabby ☐ Asphalt roll ☐ Beaded Weatherboard Brick ☐ Octagonal ☐ Synthetic siding Irregular ☐ Shiplap ☐ Brick Veneer ☐ Asbestos shingle Other: ☐ Pigmented Structural Glass ☐ Flushboard Stone Veneer ☐ Wood Shingle Cast-Stone ☐ Other: ☐ Stucco ☐ Marble

Porch Features

Width: N/A

Roof Features

Shape: front porches on both stories

Shape: Gabled-ended; cross-gabled

Materials: Asphalt shingles

Significant Architectural Features: N/A

☐ Stuccoed Masonry

☐ Stone Pier

☐ Concrete Block

☐ Stone

☐ Slab Construction

☐ Raised Basement

☐ Basement

Other:

Foundation:

⊠ Not Visible

☐ Brick Pier

Brick

☐ Brick Pier with Fill

Intensive Survey Form Site No.:

Alterations: N/A

Architect(s)/Builder(s): N/A

Historical Information

Historical Information: N/A

Source of Information:

"Charleston County GIS." Charleston County Government. ccgisweb.charlestoncounty.org/website/Charleston/viewer.htm (accessed June 14, 2010).

PhotographsRoll No. Neg. No. View of

Use Grid for Sketching



Program Management Recorded by: Wren Farrar

Date Recorded: 6/16/10

Attach Photographs Here



Statewide Survey of Historic Properties Control Number: **State Historic Preservation Office** Status County Site No. South Carolina Department of Archives and History Quadrangle Name: 8301 Parklane Road Columbia, SC 29223-4905 (803) 896-6100 Tax Number: Intensive Survey Form Identification Historic Name: N/A Common Name: N/A Address/Location: 60 Murray Boulevard City: Charleston County: Charleston

☐ County ☐ Object Historical Use: ⊠ single dwelling commercial Current Use: \square commercial multi dwelling ☐ other multi dwelling ☐ other SHPO National Register Determination of Eligibility: ☐ Eligible ☐ Not Eligible ☐ Potentially Eligible Listed ☐ Contributes to Eligible District ☐ Determined Eligible/Owner Objection □ Contributes to Listed District ☐ Removed from NR Other Designation:

Category:

■ Building

☐ Structure

☐ Site

☐ Stuccoed Masonry

☐ Stone Pier

☐ Concrete Block

☐ Stone

☐ Slab Construction

☐ Raised Basement

☐ Basement

Other:

Property Description Construction Date: 1918 Construction Method: Stories: ☐ 1 ½ Stories Alteration Date: N/A Log Steel □ 2 Stories 2 ½ Stories Commercial Form: N/A ☐ Stories Other: Other: **Exterior Walls:** Historic Core Shape: Rectangular
Square
L
T
U
U
U □Н ☐ Weatherboard ☐ Tabby ☐ Asphalt roll ☐ Beaded Weatherboard Brick ☐ Octagonal ☐ Synthetic siding Irregular ☐ Shiplap ☐ Brick Veneer ☐ Asbestos shingle Other: ☐ Pigmented Structural Glass ☐ Flushboard Stone Veneer ☐ Wood Shingle Cast-Stone ☐ Other: ☐ Stucco ☐ Marble Roof Features Foundation:

☐ Not Visible

☐ Brick Pier

Brick

☐ Brick Pier with Fill

Materials: Metal Shape: Hipped

Vicinity of: South Battery

□ Private

☐ City

☐ Corporate

☐ State

☐ Federal

☐ Unknown/Other

Ownership:

Porch Features Width: N/A

Shape: Front porch and 2-story piazza on

west elevation

Significant Architectural Features: N/A

Intensive Survey Form

Alterations: N/A

Architect(s)/Builder(s): N/A

Historical Information

Historical Information: N/A

Source of Information:

"Charleston County GIS." Charleston County Government. ccgisweb.charlestoncounty.org/website/Charleston/viewer.htm (accessed June 14, 2010).

Photographs

Roll No. Neg. No. View of

Use Grid for Sketching



Attach Photographs Here



Program Management Recorded by: Wren Farrar

Recorded by: Wren Farra Date Recorded: 6/16/10

Statewide Survey of Historic Properties

State Historic Preservation Office South Carolina Department of Archives and History 8301 Parklane Road

Columbia, SC 29223-4905 (803) 896-6100 Tax Number:

Control Number:

Quadrangle Name:

Status County Site No.

Intensive Su	ırvey Form								
Identificatio	n								
Historic Name:	Alfred Huger H	ouse							
Common Name	e: N/A								
Address/Location	on: 62 Murray E	Boulevard							
City: Charleston	n, SC			County: Charleston					
Vicinity of: South	th Battery								
Ownership:		ner	Category:		Building Site Structure Object				
Historical Use:	orical Use: ⊠ single dwelling □ commercial □ multi dwelling □ other			Current Use:		⊠ single dwellin ☐ multi dwellin			
SHPO National Eligible Not Eligible Contributes to E Contributes to L Other Designat	isted District	☐ Pot ☐ List ☐ Det	entially Eligible	er Object	ion				
Property De	scription								
Construction Da	ate: 1913		Stories:	Construction Method:					
Alteration Date: N/A			☐ 1 ½ Stories ☐ 2 Stories ☑ 2 ½ Stories ☐ Stories	⊠ Frame □ Log □ Steel □ Other:					
Commercial Fo	rm: N/A		Other:						
Historic Core S ☐ Rectangular ☐ Square ☐ L ☐ T ☐ U	hape: H Octagonal Irregular Other:		Exterior Walls: Weatherboard Beaded Weatherb Shiplap Flushboard Wood Shingle Stucco	ooard	☐ Tabby ☐ Brick ☐ Brick Ve ☐ Stone Ve ☐ Cast-Sto	neer	hetic siding estos shingle nented Structural Glass		
Roof Features Materials: standing-seam metal Shape: gabled		Foundation: Not Visible Brick Pier Brick Pier with Fill Brick		Stuccoed Stone Pi Stone Concrete	er	☐ Slab Construction ☐ Basement ☐ Raised Basement ☐ Other:			
Porch Features Width: 3 bays									

Shape: two-tiered front piazza

Significant Architectural Features: This Colonial Revival style variant features a noteworthy front door architrave set within an elliptical arched entryway with multi-paned fanlight and sidelights.

Intensive Survey Form

Alterations: N/A

Architect(s)/Builder(s): N/A

Historical Information

Historical Information: The Broad Street attorney, Alfred Huger, constructed this house on the recently reclaimed land that now makes up lower western peninsula. Completed in 1913, this dwelling marks one of the first houses to be constructed along the new thoroughfare.

Source of Information:

"Charleston County GIS." Charleston County Government. ccgisweb.charlestoncounty.org/website/Charleston/viewer.htm (accessed June 14, 2010).

Poston, Jonathan H.. The Buildings of Charleston: A Guide to the City's Architecture. Columbia, South Carolina: University of South Carolina Press, 1997.

Photographs

Roll No. Neg. No. View of

Use Grid for Sketching



Attach Photographs Here

Site No.:



Program Management

Recorded by: Wren Farrar Date Recorded: 6/16/10

Statewide Survey of Historic Properties

State Historic Preservation Office
South Carolina Department of Archives and History
8301 Parklane Road
Calumbia SC 2022 4005 (202) 805 5400

Columbia, SC 29223-4905 (803) 896-6100

Significant Architectural Features: N/A

Status County Site No.

Control Number: / /

Quadrangle Name:

Tax Number:

Identificatio	n							
Historic Name:	N/A							
Common Name	e: N/A							
Address/Location	on: 64 Murray B	oulevard						
City: Charlestor	-			Coun	ty: Charle	ston		
Vicinity of: Sout	th Battery							
Ownership:			ner	Category:		☑ Building☐ Site☐ Structure☐ Object		
Historical Use:		☐ commercial ☐ other		Curre	_ ~ ~ ~ ~ ~ _			☐ commercial ☐ other
SHPO National □ Eligible □ Not Eligible □ Contributes to E □ Contributes to L Other Designat	isted District	☐ Poi ☐ Lis ☐ De	tentially Eligible	r Object	tion			
Property De	scription							
Construction Da	ate: 1921		Stories:		С	onstruct	ion Met	:hod:
Alteration Date	: N/A		☐ 1 ½ Stories ☐ Frame ☐ Log					
Commercial Fo	ommercial Form: N/A		☐ 2 ½ Stories ☐ Stories ☐ Other:		☐ Steel ☐ Other:			
Historic Core S ☐ Rectangular ☑ Square ☐ L ☐ T ☐ U	hape:		Exterior Walls: Weatherboard Beaded Weatherb Shiplap Flushboard Wood Shingle Stucco	oard	□ Tabby □ Asphalt roll rd □ Brick □ Synthetic siding □ Brick Veneer □ Asbestos shingle □ Stone Veneer □ Pigmented Structural C □ Cast-Stone □ Other:		tic siding os shingle	
Roof Features Materials: Tile Shape: Hippe			Foundation: Not Visible Brick Pier Brick Pier with Fill Brick		Stuccoe Stone P Stone Concret	ier		☐ Slab Construction ☐ Basement ☐ Raised Basement ☐ Other:
<i>Porch Features</i> Width: Full-ler	s ngth of south ele	vation						
Shape: 1 st floo	or front porch							

Intensive Survey Form Site No.:

Alterations: N/A

Architect(s)/Builder(s): N/A

Historical Information

Historical Information: N/A

Source of Information:

"Charleston County GIS." Charleston County Government. ccgisweb.charlestoncounty.org/website/Charleston/viewer.htm (accessed June 14, 2010).

PhotographsRoll No. Neg. No. View of

Use Grid for Sketching



Attach Photographs Here



Program Management Recorded by: Wren Farrar

Date Recorded: 6/16/10

Statewide Survey of Historic Properties Control Number: **State Historic Preservation Office** Status County Site No. South Carolina Department of Archives and History Quadrangle Name: 8301 Parklane Road Columbia, SC 29223-4905 (803) 896-6100 Tax Number: Intensive Survey Form Identification Historic Name: N/A Common Name: N/A Address/Location: 68 Murray Boulevard City: Charleston County: Charleston Vicinity of: South Battery Ownership: Category: □ Private ☐ State ■ Building ☐ Corporate ☐ Federal ☐ Site ☐ Unknown/Other ☐ City ☐ Structure ☐ County ☐ Object Historical Use: ⊠ single dwelling commercial Current Use: \square commercial multi dwelling ☐ other multi dwelling □ other SHPO National Register Determination of Eligibility: ☐ Eligible ☐ Not Eligible ☐ Potentially Eligible Listed ☐ Contributes to Eligible District ☐ Determined Eligible/Owner Objection □ Contributes to Listed District ☐ Removed from NR Other Designation: **Property Description** Construction Date: 1958 Construction Method: Stories: ☐ 1 ½ Stories Alteration Date: N/A Log Steel ☐ 2 Stories 2 ½ Stories Commercial Form: N/A ☐ Stories Other: Other: **Exterior Walls:** Historic Core Shape: Rectangular Square L T □Н ☐ Weatherboard ☐ Tabby ☐ Asphalt roll ☐ Beaded Weatherboard Brick ☐ Octagonal ☐ Synthetic siding Irregular ☐ Shiplap ☐ Brick Veneer ☐ Asbestos shingle Other: ☐ Pigmented Structural Glass ☐ Flushboard Stone Veneer ☐ Wood Shingle Cast-Stone ☐ Other: ☐ Stucco ☐ Marble

Porch Features Width: N/A Shape: N/A

Shape: Hipped

Roof Features

Materials: Asphalt shingles

Significant Architectural Features: N/A

☐ Stuccoed Masonry

☐ Stone Pier

☐ Concrete Block

☐ Stone

☐ Slab Construction

☐ Raised Basement

☐ Basement

Other:

Foundation:

☐ Brick Pier

Brick

☐ Brick Pier with Fill

Intensive Survey Form

Alterations: N/A

Architect(s)/Builder(s): N/A

Historical Information

Historical Information: N/A

Source of Information:

"Charleston County GIS." Charleston County Government. ccgisweb.charlestoncounty.org/website/Charleston/viewer.htm (accessed June 14, 2010).

Photographs

Roll No. Neg. No. View of

Use Grid for Sketching



Attach Photographs Here



Program Management Recorded by: Wren Farrar

Recorded by: Wren Farra Date Recorded: 6/16/10

Statewide Survey of Historic Properties Control Number: **State Historic Preservation Office** Status County Site No. South Carolina Department of Archives and History Quadrangle Name: 8301 Parklane Road Columbia, SC 29223-4905 (803) 896-6100 Tax Number: Intensive Survey Form Identification Historic Name: Archibald Baker Sr. House Common Name: N/A Address/Location: 70 Murray Boulevard City: Charleston, SC County: Charleston Vicinity of: South Battery Ownership: Category: □ Private ☐ State ■ Building ☐ Federal ☐ Corporate ☐ Site ☐ City ☐ Unknown/Other ☐ Structure ☐ County ☐ Object Historical Use: ⊠ single dwelling ☐ commercial Current Use: ☐ commercial multi dwelling ☐ other multi dwelling □ other SHPO National Register Determination of Eligibility: ☐ Eligible ☐ Not Eligible ☐ Potentially Eligible Listed ☐ Contributes to Eligible District ☐ Determined Eligible/Owner Objection □ Contributes to Listed District ☐ Removed from NR Other Designation: **Property Description** Construction Date: 1914 Stories: Construction Method: ☐ 1 ½ Stories Alteration Date: N/A Log Steel ☐ 2 Stories 2 ½ Stories ☐ Stories Other: Other: Commercial Form: N/A Historic Core Shape: **Exterior Walls:** Rectangular ☐ Weatherboard □ Tabby ☐ Asphalt roll ⊠ Square □ L ☐ Octagonal ☐ Beaded Weatherboard ☐ Brick ☐ Synthetic siding ☐ Shiplap ☐ Irregular ☐ Brick Veneer ☐ Asbestos shingle □ T ☐ Pigmented Structural Glass ☐ Other: Flushboard ☐ Stone Veneer ☐ Wood Shingle \square U Other: ☐ Cast-Stone ☐ Stucco ☐ Marble Roof Features Foundation: ■ Not Visible ☐ Stuccoed Masonry ☐ Slab Construction Materials: slate

Porch Features
Width: N/A

Shape: hipped

Shape: two-story, double-tiered front

piazza

Significant Architectural Features: An impressive two-story, double-tiered piazza fills the south elevation and features handsome Tuscan-style columns that were added during recent alterations replacing the original square columns.

☐ Brick Pier

☐ Brick

☐ Brick Pier with Fill

☐ Stone Pier

☐ Concrete Block

☐ Stone

☐ Basement

☐ Other:

☐ Raised Basement

Intensive Survey Form

Site No.:

Alterations: The front Tuscan style columns are not original to the house yet were added during recent alterations.

Architect(s)/Builder(s): N/A

Historical Information

Historical Information: An example of one of the early dwellings constructed on the new boulevard, this house was built by Dr. Archibald Baker Sr., founder of the Baker Sanitorium (later Baker Hospital) and father of the builder of the Archibald Baker Jr. House on *36 Murray Boulevard*.

Source of Information:

"Charleston County GIS." Charleston County Government. ccgisweb.charlestoncounty.org/website/Charleston/viewer.htm (accessed June 14, 2010).

Poston, Jonathan H.. *The Buildings of Charleston: A Guide to the City's Architecture*. Columbia, South Carolina: University of South Carolina Press, 1997.

Photographs

Roll No. Neg. No. View of

Use Grid for Sketching



Attach Photographs Here



Program Management

Recorded by: Wren Farrar Date Recorded: 6/16/10

Statewide Survey of Historic Properties Control Number: **State Historic Preservation Office** Status County Site No. South Carolina Department of Archives and History Quadrangle Name: 8301 Parklane Road Columbia, SC 29223-4905 (803) 896-6100 Tax Number: Intensive Survey Form Identification Historic Name: N/A Common Name: N/A Address/Location: 72 Murray Boulevard City: Charleston County: Charleston Vicinity of: South Battery Ownership: Category: □ Private ☐ State ■ Building ☐ Corporate ☐ Federal ☐ Site ☐ City ☐ Unknown/Other ☐ Structure ☐ County ☐ Object Historical Use: ⊠ single dwelling commercial Current Use: ☐ commercial multi dwelling □ other multi dwelling □ other SHPO National Register Determination of Eligibility: ☐ Eligible ☐ Not Eligible ☐ Potentially Eligible Listed ☐ Contributes to Eligible District ☐ Determined Eligible/Owner Objection □ Contributes to Listed District ☐ Removed from NR Other Designation: **Property Description** Construction Date: 1950 Construction Method: Stories: ☐ 1 ½ Stories Alteration Date: N/A Log Steel □ 2 Stories 2 ½ Stories Commercial Form: N/A ☐ Stories Other: Other: Historic Core Shape: **Exterior Walls:** Rectangular Square L T ☐ Asphalt roll □Н ☐ Weatherboard ☐ Tabby ☐ Beaded Weatherboard Brick □ Octagonal ☐ Synthetic siding ☐ Shiplap ☐ Brick Veneer ☐ Asbestos shingle ☐ Pigmented Structural Glass Other: ☐ Flushboard Stone Veneer ☐ Wood Shingle Cast-Stone ☐ Other: ☐ Stucco ☐ Marble

Porch Features Width: N/A Shape: N/A

Roof Features

Materials: Asphalt shingles

Shape: Irregular hipped

Significant Architectural Features: The irregular floor plan is unique among residences in the immediate area.

Foundation:

☐ Not Visible

☐ Brick Pier

Brick

☐ Brick Pier with Fill

☐ Stuccoed Masonry

☐ Stone Pier

☐ Concrete Block

☐ Stone

☐ Slab Construction

☐ Raised Basement

☐ Basement

Other:

Intensive Survey Form Site No.:

Alterations: N/A

Architect(s)/Builder(s): N/A

Historical Information

Historical Information: N/A

Source of Information:

"Charleston County GIS." Charleston County Government. ccgisweb.charlestoncounty.org/website/Charleston/viewer.htm (accessed June 14, 2010).

Photographs

Roll No. Neg. No. View of

Use Grid for Sketching



Attach Photographs Here



Program Management Recorded by: Wren Farrar

Recorded by: Wren Farra Date Recorded: 6/26/10

Statewide Survey of Historic Properties Control Number: **State Historic Preservation Office** Status County Site No. South Carolina Department of Archives and History Quadrangle Name: 8301 Parklane Road Columbia, SC 29223-4905 (803) 896-6100 Tax Number: Intensive Survey Form Identification Historic Name: Tristram Hyde House Common Name: N/A Address/Location: 74 Murray Boulevard City: Charleston County: Charleston Vicinity of: South Battery Ownership: □ Private ☐ State Category: ■ Building ☐ Federal ☐ Corporate ☐ Site ☐ City ☐ Unknown/Other ☐ Structure □ County ☐ Object ☐ commercial Historical Use: ⊠ single dwelling Current Use: ☐ commercial multi dwelling □ other multi dwelling □ other SHPO National Register Determination of Eligibility: ☐ Eligible ☐ Not Eligible ☐ Potentially Eligible Listed ☐ Contributes to Eligible District ☐ Determined Eligible/Owner Objection □ Contributes to Listed District ☐ Removed from NR Other Designation: **Property Description** Construction Date: 1914 Stories: Construction Method: ☐ 1 ½ Stories Alteration Date: N/A Log Steel □ 2 Stories 2 ½ Stories Commercial Form: N/A ☐ Stories Other: ☐ Other: Historic Core Shape: **Exterior Walls:** ☐ Rectangular □Н ☐ Weatherboard ☐ Tabby ☐ Asphalt roll Square L ☐ Beaded Weatherboard Brick □ Octagonal ☐ Synthetic siding ☐ Irregular ☐ Shiplap ☐ Brick Veneer ☐ Asbestos shingle Other: ☐ Pigmented Structural Glass ☐ Flushboard Stone Veneer ☐ Wood Shingle Cast-Stone ☐ Other: ☐ Stucco ☐ Marble Roof Features Foundation: ☐ Not Visible ☐ Stuccoed Masonry ☐ Slab Construction Materials: slate crowned by ridge tile

Porch Features Width: N/A

Shape: hipped

Shape: Two-story piazza on west elevation

Significant Architectural Features: This Neoclassical Revival style residence features a prominent two-story lonic-columned portico topped by an accessible deck. Many features are reminiscent of the Federal Style including the front entry bordered by exquisitely trimmed fanlight and sidelights.

☐ Stone Pier

☐ Concrete Block

☐ Stone

☐ Basement

Other:

☐ Raised Basement

☐ Brick Pier

Brick

☐ Brick Pier with Fill

Intensive Survey Form Site No.:

Alterations: N/A

Architect(s)/Builder(s): Albert W. Todd

Historical Information

Historical Information: South Carolina-born Albert W. Todd designed this house in the Neoclassical Revival style for Mayor Tristram T. Hyde who served two-four year terms from 1915-1923.

Source of Information:

"Charleston County GIS." Charleston County Government. ccgisweb.charlestoncounty.org/website/Charleston/viewer.htm (accessed June 14, 2010).

Poston, Jonathan H.. *The Buildings of Charleston: A Guide to the City's Architecture*. Columbia, South Carolina: University of South Carolina Press, 1997.

Photographs

Roll No. Neg. No. View of

Use Grid for Sketching



Attach Photographs Here



Program Management

Recorded by: Wren Farrar Date Recorded: 6.16.10

Statewide Survey of Historic Properties

State Historic Preservation Office South Carolina Department of Archives and History 8301 Parklane Road

Tax Number:

Control Number:

Quadrangle Name:

Status County Site No.

Columbia, SC 29223-4905 (803) 896-6100

Intensive .	Survey I	Form
-------------	----------	------

intensive Su	irvey Form								
Identificatio	n								
Historic Name:	N/A								
Common Name	e: N/A								
Address/Location	on: 76 Murray Bo	oulevard							
City: Charlestor	า			Coun	ty: Charles	ston			
Vicinity of: Sout	h Battery								
Ownership:	Ownership:		Category:		gory:	☑ Building☐ Site☐ Structure☐ Object			
Historical Use:	Single dwelling☐ multi dwelling	☐ commercial ☐ other		Curre	ent Use:		le dwelling ti dwelling	☐ commercial ☐ other	
SHPO National ☐ Eligible ☐ Not Eligible ☐ Contributes to E ☒ Contributes to Li Other Designati	isted District	☐ Pot ☐ List ☐ Det	entially Eligible	r Object	ion				
Property De	scription								
Construction Da	ate: 1922		Stories:	Construction Method:				nod:	
Alteration Date:	N/A		☐ 1 ½ Stories ☐ Frame ☐ 2 Stories ☐ Log						
Commercial Fo	rm: N/A					:			
Historic Core SI ☐ Rectangular ☑ Square ☐ L ☐ T ☐ U	hape:		Exterior Walls: Weatherboard Beaded Weatherboard Shiplap Flushboard Wood Shingle Stucco	oard	☐ Tabby ☐ Brick ☐ Brick Vei ☐ Stone Vei ☐ Cast-Sto ☐ Marble	eneer	Asphalt Syntheti Asbesto Pigment Other:	ic siding	
Roof Features Materials: Red Shape: Hipped			Foundation: ⊠ Not Visible □ Brick Pier □ Brick Pier with Fill □ Brick		☐ Stuccoed ☐ Stone Pic ☐ Stone ☐ Concrete	er		☐ Slab Construction☐ Basement☐ Raised Basement☐ Other:	
Porch Features Width: 5 bays Shape: 1 st floo									

Significant Architectural Features: The front façade is adorned heavy bracketing along the cornice.

Intensive Survey Form Site No.:

Alterations: N/A

Architect(s)/Builder(s): N/A

Historical Information

Historical Information: N/A

Source of Information:

"Charleston County GIS." Charleston County Government. ccgisweb.charlestoncounty.org/website/Charleston/viewer.htm (accessed June 14, 2010).

Photographs

Roll No. Neg. No. View of

Use Grid for Sketching



Attach Photographs Here



Program Management Recorded by: Wren Farrar

Recorded by: Wren Farr Date Recorded: 6/17/10

Statewide Survey of Historic Properties Control Number: **State Historic Preservation Office** Status County Site No. South Carolina Department of Archives and History Quadrangle Name: 8301 Parklane Road Columbia, SC 29223-4905 (803) 896-6100 Tax Number: Intensive Survey Form Identification Historic Name: N/A Common Name: N/A Address/Location: 78 Murray Boulevard City: Charleston County: Charleston Vicinity of: South Battery Ownership: Category: □ Private ☐ State ■ Building ☐ Federal ☐ Corporate ☐ Site ☐ City ☐ Unknown/Other ☐ Structure ☐ County ☐ Object Historical Use: ⊠ single dwelling commercial Current Use: ☐ commercial multi dwelling □ other multi dwelling ☐ other SHPO National Register Determination of Eligibility: ☐ Eligible ☐ Not Eligible ☐ Potentially Eligible Listed ☐ Contributes to Eligible District ☐ Determined Eligible/Owner Objection □ Contributes to Listed District ☐ Removed from NR Other Designation: **Property Description** Construction Date: 1931 Stories: Construction Method: ☐ 1 ½ Stories Alteration Date: N/A Log Steel ☐ 2 Stories 2 ½ Stories Commercial Form: N/A ☐ Stories Other: Other: Historic Core Shape: **Exterior Walls:** Rectangular Square L T \square H ☐ Weatherboard ☐ Tabby ☐ Asphalt roll ☐ Beaded Weatherboard Brick □ Octagonal ☐ Synthetic siding ☐ Irregular ☐ Shiplap ☐ Brick Veneer ☐ Asbestos shingle Other: ☐ Pigmented Structural Glass ☐ Flushboard Stone Veneer ☐ Wood Shingle Cast-Stone ☐ Other: ☐ Stucco ☐ Marble Roof Features Foundation: ☐ Not Visible ☐ Stuccoed Masonry ☐ Slab Construction Materials: Slate ☐ Brick Pier ☐ Stone Pier ☐ Basement Shape: Side-gabled with cross-gables ☐ Brick Pier with Fill ☐ Stone ☐ Raised Basement Brick Other:

Porch Features Width: N/A Shape: N/A

Significant Architectural Features: Federal elements decorate the front façade of this residence including: quoins texturing the corners of the central pavilion; dentils adorning the cornice; the pediment crowning the fanlight above the front entryway

☐ Concrete Block

Intensive Survey Form Site No.:

Alterations: N/A

Architect(s)/Builder(s): N/A

Historical Information

Historical Information: N/A

Source of Information:

"Charleston County GIS." Charleston County Government. ccgisweb.charlestoncounty.org/website/Charleston/viewer.htm (accessed June 14, 2010).

Photographs

Roll No. Neg. No. View of

Use Grid for Sketching



Attach Photographs Here



Program Management Recorded by: Wren Farrar

Recorded by: Wren Farra

Date Recorded: 6/17/10

Statewide Survey of Historic Properties Control Number: **State Historic Preservation Office** Status County Site No. South Carolina Department of Archives and History Quadrangle Name: 8301 Parklane Road Columbia, SC 29223-4905 (803) 896-6100 Tax Number: Intensive Survey Form Identification Historic Name: N/A Common Name: N/A Address/Location: 82 Murray Boulevard City: Charleston County: Charleston Vicinity of: South Battery Ownership: Category: □ Private ☐ State ■ Building ☐ Corporate ☐ Federal ☐ Site ☐ Unknown/Other ☐ City ☐ Structure ☐ County ☐ Object Historical Use: ⊠ single dwelling commercial Current Use: \square commercial multi dwelling □ other multi dwelling □ other SHPO National Register Determination of Eligibility: ☐ Eligible ☐ Not Eligible ☐ Potentially Eligible Listed ☐ Contributes to Eligible District ☐ Determined Eligible/Owner Objection □ Contributes to Listed District ☐ Removed from NR Other Designation: **Property Description** Construction Date: 1965 Construction Method: Stories: ☐ 1 ½ Stories Alteration Date: N/A Log Steel ☐ 2 Stories 2 ½ Stories Commercial Form: N/A ☐ Stories Other: ☐ Other: **Exterior Walls:** Historic Core Shape: Rectangular Square L T □Н ☐ Weatherboard ☐ Tabby ☐ Asphalt roll ☐ Beaded Weatherboard Brick ☐ Octagonal ☐ Synthetic siding Irregular ☐ Shiplap ☐ Brick Veneer ☐ Asbestos shingle Other: ☐ Pigmented Structural Glass ☐ Flushboard Stone Veneer ☐ Wood Shingle Cast-Stone ☐ Other: ☐ Stucco ☐ Marble

Shape: Side-gabled

Roof Features

Porch Features
Width: N/A

Materials: Asphalt shingles

Shape: 2-tiered front piazza

Significant Architectural Features: N/A

☐ Stuccoed Masonry

☐ Stone Pier

☐ Concrete Block

☐ Stone

☐ Slab Construction

☐ Raised Basement

☐ Basement

Other:

Foundation:

☐ Not Visible

☐ Brick Pier

Brick

☐ Brick Pier with Fill

Intensive Survey Form Site No.:

Alterations: N/A

Architect(s)/Builder(s): N/A

Historical Information

Historical Information: N/A

Source of Information:

"Charleston County GIS." Charleston County Government. ccgisweb.charlestoncounty.org/website/Charleston/viewer.htm (accessed June 14, 2010).

Photographs

Roll No. Neg. No. View of

Use Grid for Sketching



Attach Photographs Here



Program Management Recorded by: Wren Farrar

Recorded by: Wren Farra Date Recorded: 6/17/10

Statewide Survey of Historic Properties Control Number: **State Historic Preservation Office** Status County Site No. South Carolina Department of Archives and History Quadrangle Name: 8301 Parklane Road Columbia, SC 29223-4905 (803) 896-6100 Tax Number: Intensive Survey Form Identification Historic Name: N/A Common Name: N/A Address/Location: 84 Murray Boulevard City: Charleston County: Charleston Vicinity of: South Battery Ownership: Category: □ Private ☐ State ■ Building ☐ Corporate ☐ Federal ☐ Site ☐ Unknown/Other ☐ City ☐ Structure ☐ County ☐ Object Historical Use: ⊠ single dwelling commercial Current Use: \square commercial multi dwelling ☐ other multi dwelling □ other SHPO National Register Determination of Eligibility: ☐ Eligible ☐ Not Eligible ☐ Potentially Eligible Listed ☐ Contributes to Eligible District ☐ Determined Eligible/Owner Objection □ Contributes to Listed District ☐ Removed from NR Other Designation: **Property Description** Construction Date: 1964 Construction Method: Stories: ☐ 1 ½ Stories Alteration Date: N/A Log Steel □ 2 Stories 2 ½ Stories Commercial Form: N/A ☐ Stories Other: Other: **Exterior Walls:** Historic Core Shape: ☐ Rectangular □Н ☐ Weatherboard ☐ Tabby ☐ Asphalt roll Square L T U ☐ Beaded Weatherboard Brick ☐ Octagonal ☐ Synthetic siding Irregular ☐ Shiplap ☐ Brick Veneer ☐ Asbestos shingle

Materials: Asphalt shingles Shape: Hipped

Roof Features

Porch Features Width: N/A Shape: N/A

Significant Architectural Features: N/A

Other:

☐ Flushboard

Foundation:

☐ Not Visible

☐ Brick Pier

Brick

☐ Brick Pier with Fill

☐ Stucco

☐ Wood Shingle

☐ Pigmented Structural Glass

☐ Slab Construction

☐ Raised Basement

☐ Basement

Other:

☐ Other:

Stone Veneer

☐ Stuccoed Masonry

Cast-Stone

☐ Marble

☐ Stone

☐ Stone Pier

☐ Concrete Block

Intensive Survey Form Site No.:

Alterations: N/A

Architect(s)/Builder(s): N/A

Historical Information

Historical Information: N/A

Source of Information:

"Charleston County GIS." Charleston County Government. ccgisweb.charlestoncounty.org/website/Charleston/viewer.htm (accessed June 14, 2010).

Photographs

Roll No. Neg. No. View of

Use Grid for Sketching



Attach Photographs Here



Program Management Recorded by: Wren Farrar

Recorded by: Wren Farra Date Recorded: 6/17/10

Statewide Survey of Historic Properties

State Historic Preservation Office South Carolina Department of Archives and History 8301 Parklane Road

Columbia, SC 29223-4905

(803) 896-6100

Status County Site No.

Quadrangle Name:

Control Number:

Tax Number:

Intensive Su	ırvey Form								
Identificatio	n								
Historic Name:	N/A								
Common Name	e: N/A								
Address/Location	on: 86 Murray Bo	oulevard							
City: Charlesto	า			Coun	ty: Charles	ston			
Vicinity of: Sou	th Battery								
Ownership:	Ownership:		Category		gory: ⊠ Building □ Site □ Structure □ Object		e ucture		
Historical Use:	☑ single dwelling☐ multi dwelling	☐ commercial ☐ other			⊠ single dwelling				
☐ Eligible ☐ Not Eligible ☐ Contributes to E ☑ Contributes to L Other Designat	isted District	☐ Pot ☐ Lisi ☐ Det	entially Eligible	r Object	ion				
Property De Construction Da	-		Stories:		C	onetru	otion Mot	·hod·	
			1 ½ Stories		Σ	Construction Method: ☑ Frame			
Alteration Date: N/A Commercial Form: N/A			☐ 2 Stories ☐ 2 ½ Stories ☑ 3 Stories ☐ Other:		☐ Log ☐ Steel ☐ Othe		:		
Historic Core S ☑ Rectangular ☐ Square ☐ L ☐ T ☐ U	hape:		Exterior Walls: Weatherboard Beaded Weatherboard Shiplap Flushboard Wood Shingle Stucco	oard	☐ Tabby ☐ Brick ☐ Brick Ve ☐ Stone Vo ☐ Cast-Sto ☐ Marble	eneer			
Roof Features Materials: Asphalt shingles Shape: Side-gabled with portico cross- gable		co cross-	Foundation: Not Visible Brick Pier Brick Pier with Fill Brick		☐ Stuccoed☐ Stone Pi☐ Stone☐ Concrete	er	·	☐ Slab Construction☐ Basement☐ Raised Basement☐ Other:	
Porch Features Width: 3 bays Shape: two-st	ory pedimented	portico							

Significant Architectural Features: Neoclassical doorway with elliptical fanlight and sidelights; 2nd story center balcony sheltered by portico; handsome ironwork on fence, staircase to front entryway, and 2nd story balcony.

Intensive Survey Form Site No.:

Alterations: N/A

Architect(s)/Builder(s): N/A

Historical Information

Historical Information: N/A

Source of Information:

"Charleston County GIS." Charleston County Government. ccgisweb.charlestoncounty.org/website/Charleston/viewer.htm (accessed June 14, 2010).

Photographs

Roll No. Neg. No. View of

Use Grid for Sketching



Attach Photographs Here



Program Management Recorded by: Wren Farrar

Recorded by: Wren Farra Date Recorded: 6/18/10

Statewide Survey of Historic Properties Control Number: **State Historic Preservation Office** Status County Site No. South Carolina Department of Archives and History Quadrangle Name: 8301 Parklane Road Columbia, SC 29223-4905 (803) 896-6100 Tax Number: Intensive Survey Form Identification Historic Name: N/A Common Name: N/A Address/Location: 88 Murray Boulevard City: Charleston County: Charleston Vicinity of: South Battery Ownership: Category: □ Private ☐ State ■ Building ☐ Corporate ☐ Federal ☐ Site ☐ City ☐ Unknown/Other ☐ Structure ☐ County ☐ Object Historical Use: ⊠ single dwelling commercial Current Use: \square commercial multi dwelling □ other multi dwelling □ other SHPO National Register Determination of Eligibility: ☐ Eligible ☐ Not Eligible ☐ Potentially Eligible Listed ☐ Contributes to Eligible District ☐ Determined Eligible/Owner Objection □ Contributes to Listed District ☐ Removed from NR Other Designation: **Property Description** Construction Date: 1940 Construction Method: Stories: ☐ 1 ½ Stories Alteration Date: N/A Log Steel ☐ 2 Stories 2 ½ Stories Commercial Form: N/A ☐ Stories Other: Other: Historic Core Shape: **Exterior Walls:** Rectangular Square L T □Н ☐ Weatherboard ☐ Tabby ☐ Asphalt roll ☐ Beaded Weatherboard Brick □ Octagonal ☐ Synthetic siding Irregular ☐ Shiplap ☐ Brick Veneer ☐ Asbestos shingle Other: ☐ Pigmented Structural Glass ☐ Flushboard Stone Veneer ☐ Wood Shingle Cast-Stone ☐ Other:

Porch Features Width: N/A Shape: N/A

Shape: Hipped

Roof Features

Materials: Slate trimmed on ridges with tile

Significant Architectural Features: Neoclassical entryway with unbroken hood pediment supported by pilasters; cornice features heavy modillions.

☐ Stucco

Foundation:

☐ Not Visible

☐ Brick Pier

Brick

☐ Brick Pier with Fill

☐ Marble

☐ Stone

☐ Stone Pier

☐ Concrete Block

☐ Stuccoed Masonry

☐ Slab Construction

☐ Raised Basement

☐ Basement

Other:

Intensive Survey Form Site No.:

Alterations: N/A

Architect(s)/Builder(s): N/A

Historical Information

Historical Information: N/A

Source of Information:

"Charleston County GIS." Charleston County Government. ccgisweb.charlestoncounty.org/website/Charleston/viewer.htm (accessed June 14, 2010).

Photographs

Roll No. Neg. No. View of

Use Grid for Sketching



Attach Photographs Here



Program Management Recorded by: Wren Farrar

Recorded by: Wren Farra Date Recorded: 6/18/10

Statewide Survey of Historic Properties

State Historic Preservation Office South Carolina Department of Archives and History 8301 Parklane Road Columbia, SC 29223-4905 (803) 896-6100

(803) 896-6100 Tax Number:

Control Number:

Quadrangle Name:

Status County Site No.

Intensive Survey Form

	cy . c								
Identificatio	n								
Historic Name:	N/A								
Common Name	e: N/A								
Address/Locati	on: 90 Murray B	oulevard							
City: Charleston	n			Coun	ity: Charles	ston			
Vicinity of: Sou	th Battery								
		☐ State ☐ Federal ☐ Unknown/Otl			gory:	☑ Building☐ Site☐ Structure☐ Object			
Historical Use:	Single dwelling multi dwelling mul	☐ commercial ☐ other		Curre	ent Use:	Single dwelling			
SHPO National Eligible Not Eligible Contributes to E Contributes to L Other Designat	isted District	☐ Po ☐ Lis ☐ De	tentially Eligible	er Objec	tion				
Property De	escription								
Construction D	ate: 1934		Stories: Construction Method:				ethod:		
Alteration Date	: N/A		☐ 1 ½ Stories ☐ 2 Stories	□ Lo		Log			
Commercial Fo	orm: N/A		 2 ½ Stories Stories Other:] Steel] Other:			
Historic Core S ⊠ Rectangular □ Square □ L □ T □ U	hape: H Octagonal Irregular Other:		Exterior Walls: Weatherboard Beaded Weatherl Shiplap Flushboard Wood Shingle Stucco	board	☐ Tabby ☐ Brick ☐ Brick Ve ☐ Stone Ve ☐ Cast-Sto ☐ Marble	neer	hetic siding estos shingle nented Structural Glass		
Roof Features Materials: Sta Shape: Side-g	nding seam met gabled	al	Foundation: Not Visible Brick Pier Brick Pier with Fil Brick	I	☐ Stuccoed ☐ Stone Pi ☐ Stone ☐ Concrete	er	☐ Slab Construction ☐ Basement ☐ Raised Basement ☐ Other:		
Porch Features Width: 3 bays Shape: Two-s balcony		3 rd story							

Significant Architectural Features: Southern Colonial Revival two-story portico with a 3rd story balcony; Neoclassical front doorway with fanlight and sidelights; ball ornaments capping the intermittent brick piers with handsome ironwork fence between.

Intensive Survey Form Site No.:

Alterations: N/A

Architect(s)/Builder(s): N/A

Historical Information

Historical Information: N/A

Source of Information:

"Charleston County GIS." Charleston County Government. ccgisweb.charlestoncounty.org/website/Charleston/viewer.htm (accessed June 14, 2010).

Photographs

Roll No. Neg. No. View of

Use Grid for Sketching



Attach Photographs Here



Program Management Recorded by: Wren Farrar

Date Recorded: 6/18/10

Statewide Survey of Historic Properties Control Number: **State Historic Preservation Office** Status County Site No. South Carolina Department of Archives and History Quadrangle Name: 8301 Parklane Road Columbia, SC 29223-4905 (803) 896-6100 Tax Number: Intensive Survey Form Identification Historic Name: N/A Common Name: N/A Address/Location: 92 Murray Boulevard City: Charleston County: Charleston Vicinity of: South Battery Ownership: Category: □ Private ☐ State ■ Building ☐ Corporate ☐ Federal ☐ Site ☐ Unknown/Other ☐ City ☐ Structure ☐ County ☐ Object Historical Use: ⊠ single dwelling commercial Current Use: \square commercial multi dwelling □ other multi dwelling □ other SHPO National Register Determination of Eligibility: ☐ Eligible ☐ Not Eligible ☐ Potentially Eligible Listed ☐ Contributes to Eligible District ☐ Determined Eligible/Owner Objection □ Contributes to Listed District ☐ Removed from NR Other Designation: **Property Description** Construction Date: 1974 Construction Method: Stories: ☐ 1 ½ Stories Alteration Date: N/A Log Steel □ 2 Stories 2 ½ Stories Commercial Form: N/A ☐ Stories Other: Other: **Exterior Walls:** Historic Core Shape: ☐ Rectangular ☐ Square ☐ L □Н ☐ Weatherboard ☐ Tabby ☐ Asphalt roll ☐ Beaded Weatherboard Brick □ Octagonal ☐ Synthetic siding Irregular ☐ Shiplap ☐ Brick Veneer ☐ Asbestos shingle Other: ☐ Pigmented Structural Glass ☐ Flushboard Stone Veneer ☐ Wood Shingle Cast-Stone ☐ Other: ☐ Marble Roof Features Foundation:

Porch Features Width: 3 bays

Shape: 2nd story balcony

Materials: Asphalt shingles

Shape: Hipped with cross-gable

Significant Architectural Features: Ironwork on front entryway;

☐ Stuccoed Masonry

☐ Stone Pier

☐ Concrete Block

☐ Stone

☐ Slab Construction

☐ Raised Basement

☐ Basement

Other:

☐ Brick Pier

Brick

☐ Brick Pier with Fill

Intensive Survey Form Site No.:

Alterations: N/A

Architect(s)/Builder(s): N/A

Historical Information

Historical Information: N/A

Source of Information:

"Charleston County GIS." Charleston County Government. ccgisweb.charlestoncounty.org/website/Charleston/viewer.htm (accessed June 14, 2010).

Photographs

Roll No. Neg. No. View of

Use Grid for Sketching



Attach Photographs Here



Program Management Recorded by: Wren Farrar

Recorded by: Wren Farr Date Recorded: 6/18/10

Statewide Survey of Historic Properties Control Number: **State Historic Preservation Office** Status County Site No. South Carolina Department of Archives and History Quadrangle Name: 8301 Parklane Road Columbia, SC 29223-4905 (803) 896-6100 Tax Number: Intensive Survey Form Identification Historic Name: N/A Common Name: N/A Address/Location: 94 Murray Boulevard City: Charleston County: Charleston Vicinity of: South Battery Ownership: Category: □ Private ☐ State ■ Building ☐ Corporate ☐ Federal ☐ Site ☐ City ☐ Unknown/Other ☐ Structure ☐ County ☐ Object Historical Use: ⊠ single dwelling ☐ commercial Current Use: ☐ commercial multi dwelling □ other multi dwelling □ other SHPO National Register Determination of Eligibility: ☐ Eligible ☐ Not Eligible ☐ Potentially Eligible Listed ☐ Contributes to Eligible District ☐ Determined Eligible/Owner Objection □ Contributes to Listed District ☐ Removed from NR Other Designation: **Property Description** Construction Date: 1957 Stories: Construction Method: ☐ 1 ½ Stories Alteration Date: N/A Log Steel □ 2 Stories 2 ½ Stories Commercial Form: N/A ☐ Stories Other: Other: Historic Core Shape: **Exterior Walls:** Rectangular □Н ☐ Weatherboard ☐ Tabby ☐ Asphalt roll ☐ Beaded Weatherboard Brick □ Octagonal ☐ Synthetic siding Irregular ☐ Shiplap ☐ Brick Veneer ☐ Asbestos shingle Other: ☐ Pigmented Structural Glass ☐ Flushboard Stone Veneer ☐ Wood Shingle Cast-Stone ☐ Other: ☐ Stucco ☐ Marble

Porch Features Width: N/A Shape: N/A

Shape: Hipped

Roof Features

Materials: Asphalt Shingles

Significant Architectural Features: Brick detailing, including quoins on the corners of the dwelling as well as a horizontal course separating the lower story from the upper story; iron work on the stairwell to front entryway.

Foundation:

☐ Not Visible

☐ Brick Pier

Brick

☐ Brick Pier with Fill

☐ Stuccoed Masonry

☐ Stone Pier

☐ Concrete Block

☐ Stone

☐ Slab Construction

☐ Raised Basement

☐ Basement

Other:

Intensive Survey Form

Alterations: N/A

Architect(s)/Builder(s): N/A

Historical Information

Historical Information: N/A

Source of Information:

"Charleston County GIS." Charleston County Government. ccgisweb.charlestoncounty.org/website/Charleston/viewer.htm (accessed June 14, 2010).

Photographs

Roll No. Neg. No. View of

Use Grid for Sketching



Attach Photographs Here



Program Management Recorded by: Wren Farrar

Recorded by: Wren Farr Date Recorded: 6/18/10

Statewide Survey of Historic Properties Control Number: **State Historic Preservation Office** Status County Site No. South Carolina Department of Archives and History Quadrangle Name: 8301 Parklane Road Columbia, SC 29223-4905 (803) 896-6100 Tax Number: Intensive Survey Form Identification Historic Name: N/A Common Name: N/A Address/Location: 96 Murray Boulevard City: Charleston County: Charleston Vicinity of: South Battery Ownership: Category: □ Private ☐ State ■ Building ☐ Corporate ☐ Federal ☐ Site ☐ City ☐ Unknown/Other ☐ Structure ☐ County ☐ Object Historical Use: ⊠ single dwelling ☐ commercial Current Use: ☐ commercial multi dwelling □ other multi dwelling □ other SHPO National Register Determination of Eligibility: ☐ Eligible ☐ Not Eligible ☐ Potentially Eligible Listed ☐ Contributes to Eligible District ☐ Determined Eligible/Owner Objection □ Contributes to Listed District ☐ Removed from NR Other Designation: **Property Description** Construction Date: 1960 Stories: Construction Method: ☐ 1 ½ Stories Alteration Date: N/A Log Steel ☐ 2 Stories 2 ½ Stories Commercial Form: N/A ☐ Stories Other: Other: Historic Core Shape: **Exterior Walls:** ☐ Rectangular □Н ☐ Weatherboard ☐ Tabby ☐ Asphalt roll Square L ☐ Beaded Weatherboard Brick □ Octagonal ☐ Synthetic siding ☐ Irregular ☐ Shiplap ☐ Brick Veneer ☐ Asbestos shingle Other: ☐ Pigmented Structural Glass ☐ Flushboard Stone Veneer ☐ Wood Shingle Cast-Stone ☐ Other: ☐ Stucco ☐ Marble

Porch Features Width: 3 bays

Roof Features

Shape: Front two-story portico

Materials: Asphalt shingles

Shape: Side-gabled

Significant Architectural Features: This Southern Colonial Revival style dwelling features a two-story front portico with a 3rd story balcony supported by accentuated Corinthian columns; Neoclassical doorway with an elliptical fanlight and sidelights; detailed cornice features dentils

☐ Stuccoed Masonry

☐ Stone Pier

☐ Concrete Block

☐ Stone

☐ Slab Construction

☐ Raised Basement

☐ Basement

Other:

Foundation:

☐ Not Visible

☐ Brick Pier

Brick

☐ Brick Pier with Fill

Intensive Survey Form

Alterations: N/A

Architect(s)/Builder(s): N/A

Historical Information

Historical Information: N/A

Source of Information:

"Charleston County GIS." Charleston County Government. ccgisweb.charlestoncounty.org/website/Charleston/viewer.htm (accessed June 14, 2010).

Photographs

Roll No. Neg. No. View of

Use Grid for Sketching



Attach Photographs Here



Program Management Recorded by: Wren Farrar

Date Recorded: 6/18/10

Statewide Survey of Historic Properties Control Number: **State Historic Preservation Office** Status County Site No. South Carolina Department of Archives and History Quadrangle Name: 8301 Parklane Road Columbia, SC 29223-4905 (803) 896-6100 Tax Number: Intensive Survey Form Identification Historic Name: N/A Common Name: N/A Address/Location: 98 Murray Boulevard City: Charleston County: Charleston Vicinity of: South Battery Ownership: Category: □ Private ☐ State ■ Building ☐ Corporate ☐ Federal ☐ Site ☐ City ☐ Unknown/Other ☐ Structure ☐ County ☐ Object Historical Use: ⊠ single dwelling commercial Current Use: ☐ commercial multi dwelling □ other multi dwelling □ other SHPO National Register Determination of Eligibility: ☐ Eligible ☐ Not Eligible ☐ Potentially Eligible Listed ☐ Contributes to Eligible District ☐ Determined Eligible/Owner Objection □ Contributes to Listed District ☐ Removed from NR Other Designation: **Property Description** Construction Date: 1941 Stories: Construction Method: ☐ 1 ½ Stories Alteration Date: N/A Log Steel □ 2 Stories 2 ½ Stories Commercial Form: N/A ☐ Stories Other: Other: Historic Core Shape: **Exterior Walls:** ☐ Rectangular □Н ☐ Weatherboard ☐ Tabby ☐ Asphalt roll Square L ☐ Beaded Weatherboard Brick □ Octagonal ☐ Synthetic siding Irregular ☐ Shiplap ☐ Brick Veneer ☐ Asbestos shingle Other: ☐ Pigmented Structural Glass ☐ Flushboard Stone Veneer ☐ Wood Shingle Cast-Stone ☐ Other: ☐ Stucco ☐ Marble

Porch Features Width: N/A Shape: N/A

Roof Features

Materials: Asbestos shingles

Shape: Cross-gabled

Significant Architectural Features: pressed brick, white pilastered front façade with wooden cornice detailing featuring triglyphs; 1st-story windows are capped by unbroken hood and triangular pediments

Foundation:

☐ Not Visible

☐ Brick Pier

Brick

☐ Brick Pier with Fill

☐ Stuccoed Masonry

☐ Stone Pier

☐ Concrete Block

☐ Stone

☐ Slab Construction

☐ Raised Basement

☐ Basement

Other:

Intensive Survey Form Site No.:

Alterations: N/A

Architect(s)/Builder(s): N/A

Historical Information

Historical Information: N/A

Source of Information:

"Charleston County GIS." Charleston County Government. ccgisweb.charlestoncounty.org/website/Charleston/viewer.htm (accessed June 14, 2010).

Photographs

Roll No. Neg. No. View of

Use Grid for Sketching



Attach Photographs Here



Program Management Recorded by: Wren Farrar

Recorded by: Wren Farra Date Recorded: 6/18/10

Statewide Survey of Historic Properties Control Number: **State Historic Preservation Office** Status County Site No. South Carolina Department of Archives and History Quadrangle Name: 8301 Parklane Road Columbia, SC 29223-4905 (803) 896-6100 Tax Number: Intensive Survey Form Identification Historic Name: N/A Common Name: N/A Address/Location: 100 Murray Boulevard City: Charleston, SC County: Charleston Vicinity of: South Battery Ownership: Category: □ Private ☐ State ■ Building ☐ Corporate ☐ Federal ☐ Site ☐ City ☐ Unknown/Other ☐ Structure ☐ County ☐ Object Historical Use: ⊠ single dwelling commercial Current Use: ☐ commercial multi dwelling □ other multi dwelling □ other SHPO National Register Determination of Eligibility: ☐ Eligible ☐ Not Eligible ☐ Potentially Eligible Listed ☐ Contributes to Eligible District ☐ Determined Eligible/Owner Objection □ Contributes to Listed District ☐ Removed from NR Other Designation: **Property Description** Construction Date: 1967 Stories: Construction Method: ☐ 1 ½ Stories Alteration Date: N/A Log Steel ☐ 2 Stories 2 ½ Stories Commercial Form: N/A 3 Stories Other: ☐ Other: Historic Core Shape: **Exterior Walls:** ☐ Asphalt roll ☐ Rectangular □Н ☐ Weatherboard ☐ Tabby ☐ Beaded Weatherboard Brick □ Octagonal ☐ Synthetic siding Irregular ☐ Shiplap ☐ Brick Veneer ☐ Asbestos shingle Other: ☐ Pigmented Structural Glass ☐ Flushboard Stone Veneer ☐ Wood Shingle Cast-Stone ☐ Other: ☐ Stucco ☐ Marble Roof Features Foundation: Materials: Asphalt shingles ☐ Not Visible ☐ Stuccoed Masonry ☐ Slab Construction

Porch Features Width: N/A Shape: N/A

Shape: Gabled

Significant Architectural Features: Dentil detailing on cornice; handsome ironwork on gate and fence.

☐ Brick Pier

Brick

☐ Brick Pier with Fill

☐ Stone Pier

☐ Concrete Block

☐ Stone

☐ Basement

Other:

Raised Basement

Intensive Survey Form

Alterations: N/A

Architect(s)/Builder(s): N/A

Historical Information

Historical Information: N/A

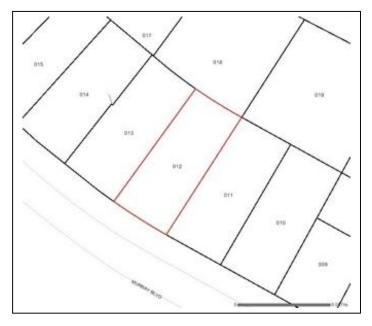
Source of Information:

"Charleston County GIS." Charleston County Government. ccgisweb.charlestoncounty.org/website/Charleston/viewer.htm (accessed June 14, 2010).

Photographs

Roll No. Neg. No. View of

Use Grid for Sketching



Attach Photographs Here



Program Management

Recorded by: Wren Farrar Date Recorded: 6/18/10

Statewide Survey of Historic Properties Control Number: **State Historic Preservation Office** Status County Site No. South Carolina Department of Archives and History Quadrangle Name: 8301 Parklane Road Columbia, SC 29223-4905 (803) 896-6100 Tax Number: Intensive Survey Form Identification Historic Name: N/A Common Name: N/A Address/Location: 102 Murray Boulevard City: Charleston, SC County: Charleston Vicinity of: South Battery Ownership: Category: □ Private ☐ State ■ Building ☐ Corporate ☐ Federal ☐ Site ☐ City ☐ Unknown/Other ☐ Structure ☐ County ☐ Object Historical Use: ⊠ single dwelling ☐ commercial Current Use: ☐ commercial multi dwelling □ other multi dwelling □ other SHPO National Register Determination of Eligibility: ☐ Eligible ☐ Not Eligible ☐ Potentially Eligible Listed ☐ Contributes to Eligible District ☐ Determined Eligible/Owner Objection □ Contributes to Listed District ☐ Removed from NR Other Designation: **Property Description** Construction Date: 1972 Stories: Construction Method: ☐ 1 ½ Stories Alteration Date: N/A Log Steel □ 2 Stories 2 ½ Stories Commercial Form: N/A ☐ 3 Stories Other: ☐ Other: Historic Core Shape: **Exterior Walls:** Rectangular □Н ☐ Weatherboard ☐ Tabby ☐ Asphalt roll ☐ Beaded Weatherboard Brick ☐ Octagonal ☐ Synthetic siding Irregular ☐ Shiplap ☐ Brick Veneer ☐ Asbestos shingle Other: ☐ Pigmented Structural Glass ☐ Flushboard Stone Veneer ☐ Wood Shingle Cast-Stone ☐ Other: ☐ Stucco ☐ Marble Roof Features Foundation:

Porch Features Width: N/A

Shape: Hipped

Shape: two-story back porch

Materials: Asphalt Shingles

Significant Architectural Features: Hipped roof terminates at rooftop balcony and balustrade; curved portico entrance supported by fluted Doric columns with Neoclassical door; dentil detailing on cornice; ironwork; brick quoins

☐ Not Visible

☐ Brick Pier

Brick

☐ Brick Pier with Fill

☐ Stuccoed Masonry

☐ Stone Pier

☐ Concrete Block

☐ Stone

☐ Slab Construction

☐ Raised Basement

☐ Basement

Other:

Intensive Survey Form Site No.:

Alterations: N/A

Architect(s)/Builder(s): N/A

Historical Information

Historical Information: N/A

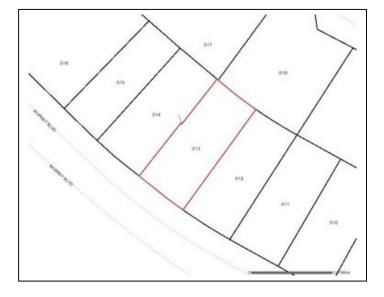
Source of Information:

"Charleston County GIS." Charleston County Government. ccgisweb.charlestoncounty.org/website/Charleston/viewer.htm (accessed June 14, 2010).

Photographs

Roll No. Neg. No. View of

Use Grid for Sketching



Attach Photographs Here



Program Management

Recorded by: Wren Farrar

Date Recorded: 6.18.10

State Historic Preservation Office
South Carolina Department of Archives and History
8301 Parklane Road
Columbia, SC 29223-4905 (803) 896-6100

Control Number:

Status County Site No.

Quadrangle Name:

Tax Number:

Intensive Survey Form Identification Historic Name: Louis Fischer House Common Name: N/A Address/Location: 104 Murray Boulevard City: Charleston, SC County: Charleston Vicinity of: South Battery Ownership: ☑ Private ☐ State Category: □ Building ☐ Corporate ☐ Federal ☐ Site ☐ City ☐ Unknown/Other ☐ Structure ☐ County ☐ Object Historical Use: ☐ commercial Current Use: ☐ commercial multi dwelling □ other multi dwelling ☐ other SHPO National Register Determination of Eligibility: ☐ Eligible ☐ Potentially Eligible ☐ Not Eligible Listed ☐ Contributes to Eligible District ☐ Determined Eligible/Owner Objection ☐ Contributes to Listed District ☐ Removed from NR Other Designation: **Property Description** Construction Date: 1924 Stories: Construction Method: ☐ 1 ½ Stories Alteration Date: N/A 2 Stories ☐ Log 2 ½ Stories ☐ Steel Commercial Form: N/A Other: ☐ Stories ☐ Other: Historic Core Shape: **Exterior Walls:** □ Rectangular □ H □ Tabby ☐ Asphalt roll ☐ Octagonal ☐ Synthetic siding □ Square ☐ Beaded Weatherboard ☐ Brick ☐ Irregular ☐ Shiplap Brick Veneer ☐ Asbestos shingle Other: Flushboard Stone Veneer ☐ Pigmented Structural Glass ☐ Wood Shingle Cast-Stone Other: ☐ Stucco ☐ Marble Roof Features Foundation: ☐ Not Visible ☐ Slab Construction ☐ Stuccoed Masonry Materials: Standing seem metal ☐ Brick Pier ☐ Stone Pier ☐ Basement Shape: Cross-gabled ☐ Brick Pier with Fill Raised Basement Stone ☐ Brick ☐ Concrete Block Other: Porch Features

Shape: double-tiered pedimented portico

Width: N/A

Significant Architectural Features: Double-tiered, pedimented portico with a lunette window in the tympanum reminiscent of other Federal style southern houses; front door with elliptical fanlight and sidelights; ironwork; dentils and modillions on cornice.

Intensive Survey Form Site No.:

Alterations: N/A

Architect(s)/Builder(s): N/A

Historical Information

Historical Information: N/A

Source of Information:

"Charleston County GIS." Charleston County Government. ccgisweb.charlestoncounty.org/website/Charleston/viewer.htm (accessed June 14, 2010).

Poston, Jonathan H.. *The Buildings of Charleston: A Guide to the City's Architecture*. Columbia, South Carolina: University of South Carolina Press, 1997.

Photographs

Roll No. Neg. No. View of

Use Grid for Sketching



Attach Photographs Here



Program Management

Recorded by: Wren Farrar Date Recorded: 6.18.10

State Historic Preservation Office South Carolina Department of Archives and History 8301 Parklane Road Columbia, SC 29223-4905 (803) 896-6100

Control Number:

Quadrangle Name:

Status County Site No.

Tax Number:

Intensive Survey Form

	y								
Identificatio	n								
Historic Name:	N/A								
Common Name	e: N/A								
Address/Location	on: 106 Murray E	Boulevard							
City: Charlestor	n, SC				County:	: Charl	eston		
Vicinity of: Sout	h Battery								
Ownership:	☑ Private☐ Corporate☐ City☐ County	☐ State ☐ Federal ☐ Unknown/Oth	er	Cate	gory:	⊠ Buil □ Site □ Stru □ Obje	ıcture		
Historical Use:	Single dwelling multi dwelling mul	☐ commercial ☐ other		Curre	ent Use:		le dwelling ti dwelling	☐ commercial ☐ other	
SHPO National ☐ Eligible ☐ Not Eligible ☐ Contributes to E ☒ Contributes to L Other Designati	isted District	☐ Pot ☐ List ☐ Det	entially Eligible	r Object	ion				
Property De	scription								
Construction Da	ate: 2001		Stories:	Construction Method:					
Alteration Date:	N/A		☐ 1 ½ Stories ☐ 2 Stories			Frame Log			
Commercial Fo	rm: N/A		☐ 2 ½ Stories ☑ 3 Stories ☐ Other:		☐ Steel ☐ Other:				
Historic Core S ⊠ Rectangular □ Square □ L □ T □ U	hape:		Exterior Walls:	oard	☐ Tabby☐ Brick☐ Brick Ve☐ Stone Ve☐ Cast-Sto☐ Marble	eneer	☐ Asphal ☐ Synthe ☐ Asbest ☐ Pigmer ☐ Other:	tic siding	
Roof Features Materials: Met Shape: Gabled			Foundation: ☑ Not Visible ☐ Brick Pier ☐ Brick Pier with Fill ☐ Brick		☐ Stuccoed☐ Stone Pi☐ Stone☐ Concrete	er	•	☐ Slab Construction☐ Basement☐ Raised Basement☐ Other:	
Porch Features Width: N/A Shape: two-sto balcony	ory front piazza	with 3 rd -story							

Significant Architectural Features: door with fanlights and sidelights; curvilinear stairwell to front entryway

Intensive Survey Form Site No.:

Alterations: N/A

Architect(s)/Builder(s): N/A

Historical Information

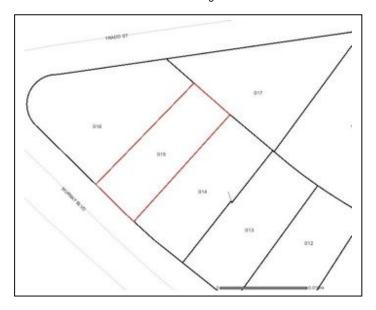
Historical Information: N/A

Source of Information:

"Charleston County GIS." Charleston County Government. ccgisweb.charlestoncounty.org/website/Charleston/viewer.htm (accessed June 14, 2010).

Photographs
Roll No. Neg. No. View of

Use Grid for Sketching



Attach Photographs Here



Program Management

Recorded by: Wren Farrar Date Recorded: 6.18.10

Statewide Survey of Historic Properties Control Number: **State Historic Preservation Office** Status County Site No. South Carolina Department of Archives and History **Quadrangle Name:** 8301 Parklane Road Columbia, SC 29223-4905 (803) 896-6100 Tax Number: Intensive Survey Form Identification Historic Name: N/A Common Name: N/A Address/Location: 108 Murray Boulevard City: Charleston, SC County: Charleston Vicinity of: South Battery Ownership: Category: □ Private ☐ State ■ Building ☐ Corporate ☐ Federal ☐ Site ☐ City ☐ Unknown/Other ☐ Structure ☐ County ☐ Object Historical Use: ⊠ single dwelling Current Use: ☐ commercial commercial □ other ☐ multi dwelling ☐ multi dwelling ☐ other SHPO National Register Determination of Eligibility: ☐ Eligible ☐ Potentially Eligible ☐ Not Eligible Listed ☐ Determined Eligible/Owner Objection ☐ Contributes to Eligible District Removed from NR □ Contributes to Listed District Other Designation: **Property Description** Construction Date: 1990 Construction Method: Stories: ☐ 1 ½ Stories Alteration Date: N/A ☐ 2 Stories ☐ Log 2 ½ Stories ☐ Steel Commercial Form: N/A Other: ☐ 3 Stories ☐ Other: **Historic Core Shape: Exterior Walls:** ☐ Rectangular □Н ☐ Asphalt roll ☐ Tabby Square L ☐ Octagonal Beaded Weatherboard Brick ☐ Synthetic siding Shiplap ☐ Asbestos shingle Brick Veneer Other: Flushboard ☐ Stone Veneer Pigmented Structural Glass U ☐ Wood Shingle ☐ Cast-Stone ☐ Other: ☐ Stucco ☐ Marble Roof Features Foundation: ☐ Not Visible ☐ Stuccoed Masonry ☐ Slab Construction Materials: Standing Seam Metal ☐ Brick Pier Stone Pier ☐ Basement Shape: Irregular (hipped with cross-gables) ☐ Stone ☐ Raised Basement ☐ Brick Pier with Fill □ Brick ☐ Concrete Block ☐ Other: Porch Features Width: N/A Shape: two-story front portico; irregular

Significant Architectural Features: two-story pedimented portico with lunette window in the tympanum; front door with elliptical fanlight and sidelights; cornice adorned with dentils and modillions; ironwork on fence and gate.

pentagon side porch

Intensive Survey Form Site No.:

Alterations: N/A

Architect(s)/Builder(s): N/A

Historical Information

Historical Information: N/A

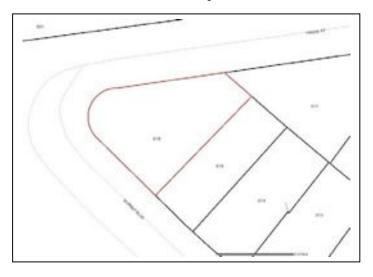
Source of Information:

"Charleston County GIS." Charleston County Government. ccgisweb.charlestoncounty.org/website/Charleston/viewer.htm (accessed June 14, 2010).

Photographs

Roll No. Neg. No. View of

Use Grid for Sketching



Attach Photographs Here



Program Management Recorded by: Wren Farrar

Date Recorded: 6.18.10

State Historic Preservation Office South Carolina Department of Archives and History 8301 Parklane Road

Columbia, SC 29223-4905 (803) 896-6100

Intensive Sเ	ırvey Form								
Identificatio	n								
Historic Name:	N/A								
Common Name	e: N/A								
Address/Location	on: 74 South Ba	ttery Street							
City: Charlestor	า			Coun	ty: Charles	ston			
Vicinity of: Sout	th Battery								
Ownership:	☑ Private☐ Corporate☐ City☐ County	☐ State ☐ Federal ☐ Unknown/Oth	er	Cate	Category:		ding cture ect		
Historical Use:	Single dwelling □ multi dwelling	☐ commercial ☐ other					le dwelling i dwelling	☐ commercial ☐ other	
SHPO National Eligible Not Eligible Contributes to E Contributes to L Other Designat	isted District	☐ Pot ☐ Lisi ☐ Def	entially Eligible	r Object	tion				
Construction Da	•		Stories:	Construction Method:					
Alteration Date:			☐ 1 ½ Stories ☐ 2 Stories		⊠ Frame □ Log				
Commercial Fo	rm: N/A		☐ 2 ½ Stories☐ Stories☐ Other:						
Historic Core S ☐ Rectangular ☐ Square ☑ L ☐ T ☐ U	hape:		Exterior Walls: Weatherboard Beaded Weatherb Shiplap Flushboard Wood Shingle Stucco	oard	☐ Tabby ☐ Brick ☐ Brick Ve ☐ Stone Vo ☐ Cast-Sto ☐ Marble	eneer	Asphalt Synthet Asbesto Pigmen Other:	tic siding	3
Roof Features Materials: Slat Shape: Hipped	te crowned in rid	ge tile	Foundation: Not Visible Brick Pier Brick Pier with Fill Brick		☐ Stuccoe ☐ Stone Pi ☐ Stone ☐ Concrete	ier	· [☐ Slab Construction☐ Basement☐ Raised Basemen☐ Other:	
Porch Features Width: N/A Shape: N/A									

Control Number:

Quadrangle Name:

Tax Number:

Status County Site No.

Significant Architectural Features: N/A

Intensive Survey Form

Alterations: N/A

Architect(s)/Builder(s): N/A

Historical Information

Historical Information: N/A

Source of Information:

"Charleston County GIS." Charleston County Government. ccgisweb.charlestoncounty.org/website/Charleston/viewer.htm (accessed June 14, 2010).

Photographs

Roll No. Neg. No. View of

Use Grid for Sketching



Attach Photographs Here



Program Management Recorded by: Wren Farrar

Date Recorded: 7/6/10

State Historic Preservation Office South Carolina Department of Archives and History 8301 Parklane Road

Columbia, SC 29223-4905 (803) 896-6100

Status County Site No.

Quadrangle Name:

Tax Number:

Control Number:

Intensive Sเ	ırvey Form								
Identificatio	n								
Historic Name:	N/A								
Common Name	e: N/A								
Address/Location	on: 17 Lenwood	Boulevard							
City: Charleston	n			Coun	ty: Charle	ston			
Vicinity of: Sout	th Battery								
Ownership:	☑ Private☐ Corporate☐ City☐ County	☐ State ☐ Federal ☐ Unknown/Oth	er	Category:		☑ Building☐ Site☐ Structure☐ Object			
Historical Use:	Single dwelling □ multi dwelling	☐ commercial ☐ other		Curre	nt Use:				
☐ Eligible ☐ Not Eligible ☐ Contributes to E ☐ Contributes to L Other Designat	isted District	☐ Pot ☐ List ☐ Det	entially Eligible	er Object	ion				
Property De	•		01 :				N 4 4 4		
Construction Date			Stories:			Constructio ☑ Frame	n ivieti	100:	
Alteration Date Commercial Fo			☐ 2 Stories ☐ 2 ½ Stories ☐ Stories ☐ Other:			☐ Log ☐ Steel ☐ Other:			
Historic Core S ☑ Rectangular ☐ Square ☐ L ☐ T ☐ U	hape: H Octagonal Irregular Other:		Exterior Walls: Weatherboard Beaded Weatherb Shiplap Flushboard Wood Shingle Stucco	ooard	☐ Tabby ☐ Brick ☐ Brick Ve ☐ Stone Ve ☐ Cast-Ste ☐ Marble	eneer	Asbesto	roll ic siding os shingle ted Structural Glass	
Roof Features Materials: Met Shape: Side-g			Foundation: Not Visible Brick Pier Brick Pier with Fill Brick		☐ Stuccoe ☐ Stone P ☐ Stone ☐ Concret	Pier]	☐ Slab Construction☐ Basement☐ Raised Basement☐ Other:	
Porch Features Width: N/A Shape: N/A									

Significant Architectural Features: This pleasing brick residence reflects Federal Revival style influences in the arrangement of its interior plan and exterior façade as well as in features such as the beautifully-trimmed front entryway and the course of solider bricks with keystones crowning the windows.

Intensive Survey Form

Alterations: N/A

Architect(s)/Builder(s): N/A

Historical Information

Historical Information: N/A

Source of Information:

"Charleston County GIS." Charleston County Government. ccgisweb.charlestoncounty.org/website/Charleston/viewer.htm (accessed June 14, 2010).

Photographs

Roll No. Neg. No. View of

Use Grid for Sketching



Attach Photographs Here



Program Management

Recorded by: Wren Farrar Date Recorded: 6/19/10

State Historic Preservation Office South Carolina Department of Archives and History 8301 Parklane Road

Columbia, SC 29223-4905 (803) 896-6100 Tax Number:

Control Number:

Quadrangle Name:

Status County Site No.

	Inter	nsive	Surve	y Form
--	-------	-------	-------	--------

Shape: N/A

ıntensive Si	ırvey Form								
Identificatio	n								
Historic Name:	N/A								
Common Name	e: N/A								
Address/Location	on: 75 South Ba	ttery Street							
City: Charlesto	n			Coun	ty: Charle:	ston			
Vicinity of: Sou	th Battery								
Ownership:	☑ Private☐ Corporate☐ City☐ County	☐ State ☐ Federal ☐ Unknown/Oth	er	Category:		☑ Building☐ Site☐ Structure☐ Object			
Historical Use:	⊠ single dwelling □ multi dwelling □	☐ commercial ☐ other		Curre			Single dwelling		
SHPO National Eligible Not Eligible Contributes to E Contributes to L Other Designat	isted District	☐ Pot ☐ List ☐ Det	entially Eligible	er Object	ion				
Property De	scription								
Construction Da	ate: 1953		Stories:	Construction Method:					
Alteration Date	: N/A		☐ 1 ½ Stories ☐ 2 Stories	⊠ Frame □ Log			Э		
Commercial Fo	rm: N/A		☐ 2 ½ Stories ☐ Stories ☐ Other:		☐ Steel ☐ Other:				
Historic Core S ☑ Rectangular ☐ Square ☐ L ☐ T ☐ U	hape:		Exterior Walls: Weatherboard Beaded Weatherb Shiplap Flushboard Wood Shingle Stucco	oard	☐ Tabby☐ Brick☐ Brick Ve☐ Stone V☐ Cast-Sto☐ Marble	eneer	☐ Asphali ☐ Synthe ☐ Asbesti ☐ Pigmer ☐ Other:	tic siding	
Roof Features Materials: Asp Shape: Side-g			Foundation: Not Visible Brick Pier Brick Pier with Fill Brick		Stuccoe Stone P Stone Concrete	ier	,	☐ Slab Construction☐ Basement☐ Raised Basement☐ Other:	
Porch Features Width: N/A	3								

Significant Architectural Features: Brick textures abounds on the front façade featured in the quoins on either corner as well as in the dentils below the cornice.

Intensive Survey Form

Alterations: N/A

Architect(s)/Builder(s): N/A

Historical Information

Historical Information: N/A

Source of Information:

"Charleston County GIS." Charleston County Government. ccgisweb.charlestoncounty.org/website/Charleston/viewer.htm (accessed June 14, 2010).

Photographs

Roll No. Neg. No. View of

Use Grid for Sketching



Attach Photographs Here

Site No.:



Program Management Recorded by: Wren Farrar

Recorded by: Wren Farra Date Recorded: 6/19/10

State Historic Preservation Office South Carolina Department of Archives and History 8301 Parklane Road

Columbia, SC 29223-4905 (803) 896-6100

Intensive Survey Form

Significant Architectural Features: N/A

ilitelisive su	nvey ronn								
Identificatio	n								
Historic Name:	N/A								
Common Name	e: N/A								
Address/Location	on: 77 South Ba	ttery Street							
City: Charlestor	City: Charleston					ton			
Vicinity of: South Battery									
Ownership:	☑ Private☐ Corporate☐ City☐ County	☐ State ☐ Federal ☐ Unknown/Other		Cateo			☑ Building☐ Site☐ Structure☐ Object		
Historical Use:	Single dwelling☐ multi dwelling	☐ commercial ☐ other		Curre			gle dwelling ti dwelling	☐ commercial ☐ other	
☐ Eligible ☐ Not Eligible ☐ Contributes to E ☑ Contributes to L Other Designati	isted District	☐ Pot ☐ List ☐ Det	entially Eligible	r Object	ion				
Property De	scription								
Construction Da	ate: 1962		Stories: ☐ 1 ½ Stories	Construction Method: ⊠ Frame					
Alteration Date:	2010		☐ 2 Stories ☐ 2½ Stories		⊠ Frame □ Log □ Steel				
Commercial Fo	rm: N/A		Stories Other:		_		Steel Other:		
Historic Core Sl □ Rectangular □ Square ⊠ L □ T □ U	hape:		Exterior Walls: Weatherboard Beaded Weatherboard Shiplap Flushboard Wood Shingle Stucco	oard	☐ Tabby ☐ Brick ☐ Brick Ver ☐ Stone Ve ☐ Cast-Stol ☐ Marble	eneer	Asphalt Synthet Asbesto Pigmen Other:	ic siding	
Roof Features Materials: Asp Shape: Cross-			Foundation: Not Visible Brick Pier Brick Pier with Fill Brick		Stuccoed Stone Pic Stone Concrete	er	· [☐ Slab Construction☐ Basement☐ Raised Basement☐ Other:	
Porch Features Width: N/A Shape: Front e	entryway porch								

Control Number:

Quadrangle Name:

Tax Number:

Status County Site No.

A69

Intensive Survey Form

Site No.:

Alterations: In 2010 this residence underwent alterations executed by the contracting company Harper James Finurcan Inc.

Architect(s)/Builder(s): N/A

Historical Information

Historical Information: N/A

Source of Information:

"Charleston County GIS." Charleston County Government.

ccgisweb.charlestoncounty.org/website/Charleston/viewer.htm (accessed June 14, 2010).

Photographs

Roll No. Neg. No. View of

Use Grid for Sketching



Attach Photographs Here



Program Management

Recorded by: Wren Farrar Date Recorded: 6/19/10

State Historic Preservation Office South Carolina Department of Archives and History 8301 Parklane Road

Columbia, SC 29223-4905 (803) 896-6100 Tax Number:

Control Number:

Quadrangle Name:

Status County Site No.

Intensive	Survey	Form
-----------	--------	-------------

inchisive ou	ii vey i oi iii								
Identificatio	n								
Historic Name:	N/A								
Common Name	e: N/A								
Address/Location	on: 79 South Ba	ttery Street							
City: Charlestor	า		County: Charleston						
Vicinity of: Sout	th Battery								
Ownership:	☑ Private☐ Corporate☐ City☐ County	☐ State ☐ Federal ☐ Unknown/Other		Categ	Category:		☑ Building☐ Site☐ Structure☐ Object		
Historical Use:	Single dwelling □ multi dwelling	☐ commercial ☐ other		Curre	nt Use:	⊠ single dwelling □ multi dwelling □		☐ commercial ☐ other	
SHPO National ☐ Eligible ☐ Not Eligible ☐ Contributes to E ☑ Contributes to L Other Designat	isted District	☐ Pot ☐ List ☐ Det	entially Eligible	r Object	ion				
Property De	scription								
Construction Da	ate: 1929		Stories:	Construction Method:					
Alteration Date:	: N/A		☐ 1 ½ Stories☑ 2 Stories		⊠ Frame □ Log				
Commercial Fo	rm: N/A		☐ 2 ½ Stories ☐ Stories ☐ Other:		☐ Steel ☐ Other:				
Historic Core S ☑ Rectangular ☐ Square ☐ L ☐ T ☐ U	hape:		Exterior Walls: Weatherboard Beaded Weatherbo Shiplap Flushboard Wood Shingle Stucco	oard	☐ Tabby ☐ Brick ☐ Brick Vei ☐ Stone Vei ☐ Cast-Stoi ☐ Marble	eneer	Asphalt Syntheti Asbesto Pigment Other:	ic siding	
Roof Features Materials: Asp Shape: Side-g			Foundation: Not Visible Brick Pier Brick Pier with Fill Brick		Stuccoed Stone Pi Stone Concrete	er	, [☐ Slab Construction☐ Basement☐ Raised Basement☐ Other:	
Porch Features Width: N/A Shape: N/A	•								

Significant Architectural Features: N/A

Intensive Survey Form Site No.:

Alterations: N/A

Architect(s)/Builder(s): N/A

Historical Information

Historical Information: N/A

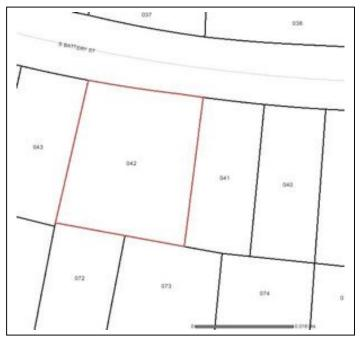
Source of Information:

"Charleston County GIS." Charleston County Government. ccgisweb.charlestoncounty.org/website/Charleston/viewer.htm (accessed June 14, 2010).

Photographs

Roll No. Neg. No. View of

Use Grid for Sketching



Attach Photographs Here



Program Management Recorded by: Wren Farrar

Date Recorded: 6/19/10

Statewide Survey of Historic Properties Control Number: **State Historic Preservation Office** Status County Site No. South Carolina Department of Archives and History Quadrangle Name: 8301 Parklane Road Columbia, SC 29223-4905 (803) 896-6100 Tax Number: Intensive Survey Form Identification Historic Name: N/A Common Name: N/A Address/Location: 80 South Battery Street City: Charleston County: Charleston Vicinity of: South Battery Ownership: Category: □ Private ☐ State ■ Building ☐ Corporate ☐ Federal ☐ Site ☐ Unknown/Other ☐ City ☐ Structure ☐ County ☐ Object Historical Use: ⊠ single dwelling commercial Current Use: \square commercial multi dwelling □ other multi dwelling □ other SHPO National Register Determination of Eligibility: ☐ Eligible ☐ Not Eligible ☐ Potentially Eligible Listed ☐ Contributes to Eligible District ☐ Determined Eligible/Owner Objection □ Contributes to Listed District ☐ Removed from NR Other Designation: **Property Description** Construction Date: 1953 Construction Method: Stories: ☐ 1 ½ Stories Alteration Date: N/A Log Steel □ 2 Stories 2 ½ Stories Commercial Form: N/A ☐ Stories Other: Other: **Exterior Walls:** Historic Core Shape: Rectangular Square L T □Н ☐ Weatherboard ☐ Tabby ☐ Asphalt roll ☐ Beaded Weatherboard Brick ☐ Octagonal ☐ Synthetic siding Irregular ☐ Shiplap ☐ Brick Veneer ☐ Asbestos shingle Other: ☐ Pigmented Structural Glass ☐ Flushboard Stone Veneer ☐ Wood Shingle Cast-Stone ☐ Other: ☐ Stucco ☐ Marble

Porch Features Width: N/A Shape: N/A

Roof Features

Materials: Tile

Shape: Hipped

Significant Architectural Features: N/A

☐ Stuccoed Masonry

☐ Stone Pier

☐ Concrete Block

☐ Stone

☐ Slab Construction

☐ Raised Basement

☐ Basement

Other:

Foundation:

☐ Not Visible

☐ Brick Pier

Brick

☐ Brick Pier with Fill

Intensive Survey Form

Alterations: N/A

Architect(s)/Builder(s): N/A

Historical Information

Historical Information: N/A

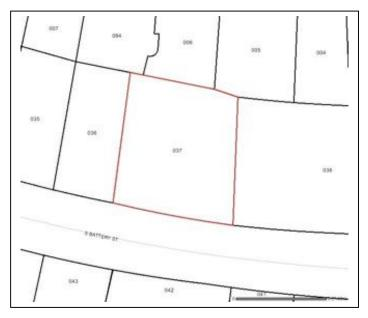
Source of Information:

"Charleston County GIS." Charleston County Government. ccgisweb.charlestoncounty.org/website/Charleston/viewer.htm (accessed June 14, 2010).

Photographs

Roll No. Neg. No. View of

Use Grid for Sketching



Attach Photographs Here



Program Management Recorded by: Wren Farrar

Recorded by: Wren Fari Date Recorded: 7/6/10

Statewide Survey of Historic Properties Control Number: **State Historic Preservation Office** Status County Site No. South Carolina Department of Archives and History Quadrangle Name: 8301 Parklane Road Columbia, SC 29223-4905 (803) 896-6100 Tax Number: Intensive Survey Form Identification Historic Name: N/A Common Name: N/A Address/Location: 83 South Battery Street City: Charleston County: Charleston Vicinity of: South Battery Ownership: Category: □ Private ☐ State ■ Building ☐ Corporate ☐ Federal ☐ Site ☐ City ☐ Unknown/Other ☐ Structure ☐ County ☐ Object Historical Use: ⊠ single dwelling commercial Current Use: ☐ commercial multi dwelling □ other multi dwelling □ other SHPO National Register Determination of Eligibility: ☐ Eligible ☐ Not Eligible ☐ Potentially Eligible Listed ☐ Contributes to Eligible District ☐ Determined Eligible/Owner Objection □ Contributes to Listed District ☐ Removed from NR Other Designation: **Property Description** Construction Date: 1924 Construction Method: Stories: ☐ 1 ½ Stories Alteration Date: N/A Log Steel ☐ 2 Stories 2 ½ Stories Commercial Form: N/A ☐ Stories Other: Other: Historic Core Shape: **Exterior Walls:** Rectangular □Н ☐ Weatherboard ☐ Tabby ☐ Asphalt roll Square L T U ☐ Beaded Weatherboard Brick ☐ Octagonal ☐ Synthetic siding Irregular Asbestos shingle ☐ Shiplap ☐ Brick Veneer Other: ☐ Pigmented Structural Glass ☐ Flushboard Stone Veneer ☐ Wood Shingle Cast-Stone ☐ Other: ☐ Marble

Porch Features Width: N/A Shape: N/A

Roof Features

Shape: Hipped

Materials: Terra cotta tile

Significant Architectural Features: Elliptical fanlights crown the front door as well as both of the handsome French doors on the ground floor.

☐ Stuccoed Masonry

☐ Stone Pier

☐ Concrete Block

☐ Stone

☐ Slab Construction

☐ Raised Basement

☐ Basement

Other:

Foundation:

☐ Brick Pier

Brick

☐ Brick Pier with Fill

Intensive Survey Form

Alterations: N/A

Architect(s)/Builder(s): N/A

Historical Information

Historical Information: N/A

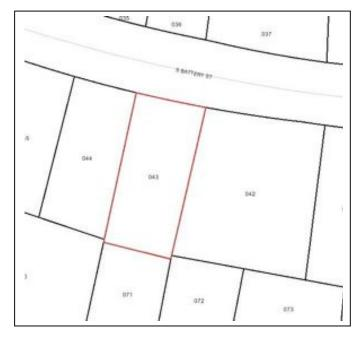
Source of Information:

"Charleston County GIS." Charleston County Government. ccgisweb.charlestoncounty.org/website/Charleston/viewer.htm (accessed June 14, 2010).

Photographs

Roll No. Neg. No. View of

Use Grid for Sketching



Attach Photographs Here



Program Management Recorded by: Wren Farrar

Date Recorded: 6/19/10

Statewide Survey of Historic Properties Control Number: **State Historic Preservation Office** Status County Site No. South Carolina Department of Archives and History Quadrangle Name: 8301 Parklane Road Columbia, SC 29223-4905 (803) 896-6100 Tax Number: Intensive Survey Form Identification Historic Name: N/A Common Name: N/A Address/Location: 84 South Battery Street City: Charleston County: Charleston Vicinity of: South Battery Ownership: Category: □ Private ☐ State ■ Building ☐ Corporate ☐ Federal ☐ Site ☐ Unknown/Other ☐ City ☐ Structure ☐ County ☐ Object Historical Use: ⊠ single dwelling commercial Current Use: \square commercial multi dwelling ☐ other multi dwelling □ other SHPO National Register Determination of Eligibility: ☐ Eligible ☐ Not Eligible ☐ Potentially Eligible Listed ☐ Contributes to Eligible District ☐ Determined Eligible/Owner Objection □ Contributes to Listed District ☐ Removed from NR Other Designation: **Property Description** Construction Date: 1920 Construction Method: Stories: ☐ 1 ½ Stories Alteration Date: N/A Log Steel ☐ 2 Stories 2 ½ Stories Commercial Form: N/A ☐ Stories Other: ☐ Other: **Exterior Walls:** Historic Core Shape: Rectangular Square L T □Н ☐ Weatherboard ☐ Tabby ☐ Asphalt roll ☐ Beaded Weatherboard Brick ☐ Octagonal ☐ Synthetic siding

Roof Features

Materials: Asphalt shingles Shape: Gable-ended

Porch Features Width: N/A

Shape: N/A

Significant Architectural Features: N/A

Irregular

Other:

☐ Brick Veneer

Cast-Stone

☐ Marble

☐ Stone

☐ Stone Pier

☐ Concrete Block

Stone Veneer

☐ Stuccoed Masonry

☐ Asbestos shingle

☐ Other:

☐ Pigmented Structural Glass

☐ Slab Construction

☐ Raised Basement

☐ Basement

Other:

☐ Shiplap

☐ Stucco

☐ Flushboard

Foundation: ☐ Not Visible

☐ Brick Pier

Brick

☐ Brick Pier with Fill

☐ Wood Shingle

Intensive Survey Form Site No.:

Alterations: N/A

Architect(s)/Builder(s): N/A

Historical Information

Historical Information: N/A

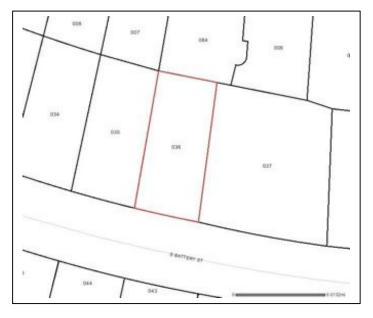
Source of Information:

"Charleston County GIS." Charleston County Government. ccgisweb.charlestoncounty.org/website/Charleston/viewer.htm (accessed June 14, 2010).

Photographs

Roll No. Neg. No. View of


Use Grid for Sketching



Program Management Recorded by: Wren Farrar

Date Recorded: 7/6/10

Attach Photographs Here



Statewide Survey of Historic Properties Control Number:

Status County Site No.

Quadrangle Name:

State Historic Preservation Office South Carolina Department of Archives and History 8301 Parklane Road

Columbia, SC 29223-4905 (803) 896-6100 Tax Number:

Intensive St	urvey Form								
Identificatio	n								
Historic Name:	N/A								
Common Name	e: N/A								
Address/Locati	on: 85 South Ba	ttery Street							
City: Charlesto	n		County: Charleston						
Vicinity of: Sou	th Battery								
Ownership:	☑ Private☐ Corporate☐ City☐ County	☐ State ☐ Federal ☐ Unknown/Oth	er	Cate	Category:		lding e ucture iect		
Historical Use:	Single dwelling multi dwelling	☐ commercial ☐ other		Curre			☑ single dwelling ☐ commercial ☐ multi dwelling ☐ other		
SHPO Nationa Eligible Not Eligible Contributes to E Contributes to L Other Designat	Listed District	☐ Pot ☐ List ☐ Det	entially Eligible	er Object	iion				
Property De	escription								
Construction D	ate: 1961		Stories:	Construction Method:					
Alteration Date	: N/A		☐ 1 ½ Stories ☐ 2 Stories		⊠ Frame □ Log				
Commercial Fo	orm: N/A		✓ 2 ½ Stories☐ Stories☐ Other:		☐ Steel ☐ Other:				
Historic Core S ☐ Rectangular ☐ Square ☐ L ☐ T ☐ U	Shape: H Octagonal Irregular Other:		Exterior Walls: Weatherboard Beaded Weatherb Shiplap Flushboard Wood Shingle Stucco	ooard	☐ Tabby ☐ Brick ☐ Brick Ve ☐ Stone Ve ☐ Cast-Ste ☐ Marble	'eneer	Asphalt Synthet Asbesto Pigmen Other:	ic siding	
Roof Features Materials: Asp Shape: Gable			Foundation: ☑ Not Visible ☐ Brick Pier ☐ Brick Pier with Fill ☐ Brick		Stuccoe Stone P Stone Concret	ier	, [☐ Slab Construction☐ Basement☐ Raised Basement☐ Other:	
Porch Features Width: N/A Shape: N/A	5								

Significant Architectural Features: N/A

Intensive Survey Form Site No.:

Alterations: N/A

Architect(s)/Builder(s): N/A

Historical Information

Historical Information: N/A

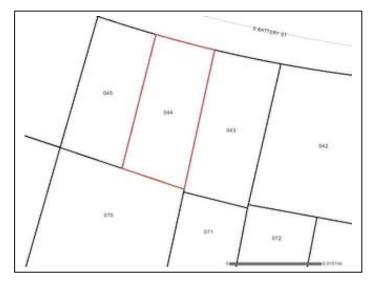
Source of Information:

"Charleston County GIS." Charleston County Government. ccgisweb.charlestoncounty.org/website/Charleston/viewer.htm (accessed June 14, 2010).

Photographs

Roll No. Neg. No. View of

Use Grid for Sketching



Attach Photographs Here



Program Management Recorded by: Wren Farrar

Recorded by: Wren Farra Date Recorded: 6/19/10

Statewide Survey of Historic Properties Control Number: **State Historic Preservation Office** Status County Site No. South Carolina Department of Archives and History Quadrangle Name: 8301 Parklane Road Columbia, SC 29223-4905 (803) 896-6100 Tax Number: Intensive Survey Form Identification Historic Name: N/A Common Name: N/A Address/Location: 86 South Battery Street City: Charleston County: Charleston Vicinity of: South Battery Ownership: Category: □ Private ☐ State ■ Building ☐ Corporate ☐ Federal ☐ Site ☐ City ☐ Unknown/Other ☐ Structure ☐ County ☐ Object Historical Use: ⊠ single dwelling commercial Current Use: ☐ commercial multi dwelling □ other multi dwelling □ other SHPO National Register Determination of Eligibility: ☐ Eligible ☐ Not Eligible ☐ Potentially Eligible Listed ☐ Contributes to Eligible District ☐ Determined Eligible/Owner Objection □ Contributes to Listed District ☐ Removed from NR Other Designation: **Property Description** Construction Date: 1911 Stories: Construction Method: ☐ 1 ½ Stories Alteration Date: N/A Log Steel ☐ 2 Stories 2 ½ Stories Commercial Form: N/A ☐ Stories Other: Other: Historic Core Shape: **Exterior Walls:** ☐ Asphalt roll ☐ Rectangular □Н ☐ Weatherboard ☐ Tabby Square L T U ☐ Beaded Weatherboard Brick ☐ Octagonal ☐ Synthetic siding Irregular ☐ Shiplap ☐ Brick Veneer ☐ Asbestos shingle Other: ☐ Pigmented Structural Glass ☐ Flushboard Stone Veneer ☐ Wood Shingle Cast-Stone ☐ Other: ☐ Stucco ☐ Marble

Porch Features Width: 3 bays

Roof Features

Materials: Metal

Shape: Hipped

Shape: 1st floor front porch

Significant Architectural Features: This American Foursquare residence was among one of the first to be constructed on the reclaimed Boulevard area.

☐ Stuccoed Masonry

☐ Stone Pier

☐ Concrete Block

☐ Stone

☐ Slab Construction

☐ Raised Basement

☐ Basement

Other:

Foundation:

⊠ Not Visible

☐ Brick Pier

Brick

☐ Brick Pier with Fill

Intensive Survey Form Site No.:

Alterations: N/A

Architect(s)/Builder(s): N/A

Historical Information

Historical Information: N/A

Source of Information:

"Charleston County GIS." Charleston County Government. ccgisweb.charlestoncounty.org/website/Charleston/viewer.htm (accessed June 14, 2010).

Photographs

Roll No. Neg. No. View of

Use Grid for Sketching



Attach Photographs Here



Program Management Recorded by: Wren Farrar

Recorded by: Wren Farra Date Recorded: 7/6/10

Statewide Survey of Historic Properties Control Number: **State Historic Preservation Office** Status County Site No. South Carolina Department of Archives and History Quadrangle Name: 8301 Parklane Road Columbia, SC 29223-4905 (803) 896-6100 Tax Number: Intensive Survey Form Identification Historic Name: N/A Common Name: N/A Address/Location: 87 South Battery Street City: Charleston County: Charleston Vicinity of: South Battery Ownership: Category: □ Private ☐ State ■ Building ☐ Corporate ☐ Federal ☐ Site ☐ Unknown/Other ☐ City ☐ Structure ☐ County ☐ Object Historical Use: ⊠ single dwelling commercial Current Use: \square commercial multi dwelling □ other multi dwelling □ other SHPO National Register Determination of Eligibility: ☐ Eligible ☐ Not Eligible ☐ Potentially Eligible Listed ☐ Contributes to Eligible District ☐ Determined Eligible/Owner Objection □ Contributes to Listed District ☐ Removed from NR Other Designation: **Property Description** Construction Date: 1985 Construction Method: Stories: ☑ 1 ½ Stories Alteration Date: N/A Log Steel ☐ 2 Stories 2 ½ Stories Commercial Form: N/A ☐ Stories Other: ☐ Other: **Exterior Walls:** Historic Core Shape: ☐ Rectangular ☐ Square ☐ L ☐ Asphalt roll □Н ☐ Weatherboard ☐ Tabby ☐ Beaded Weatherboard Brick ☐ Octagonal ☐ Synthetic siding Irregular Asbestos shingle ☐ Shiplap ☐ Brick Veneer Other: ☐ Pigmented Structural Glass ☐ Flushboard Stone Veneer ☐ Wood Shingle Cast-Stone ☐ Other: ☐ Stucco ☐ Marble

Porch Features Width: N/A Shape: N/A

Roof Features

Materials: Metal

Shape: Side-gabled

Significant Architectural Features: N/A

☐ Stuccoed Masonry

☐ Stone Pier

☐ Concrete Block

☐ Stone

☐ Slab Construction

☐ Raised Basement

☐ Basement

Other:

Foundation:

⊠ Not Visible

☐ Brick Pier

Brick

☐ Brick Pier with Fill

Intensive Survey Form

Alterations: N/A

Architect(s)/Builder(s): N/A

Historical Information

Historical Information: N/A

Source of Information:

"Charleston County GIS." Charleston County Government. ccgisweb.charlestoncounty.org/website/Charleston/viewer.htm (accessed June 14, 2010).

Photographs

Roll No. Neg. No. View of

Use Grid for Sketching



Attach Photographs Here



Program Management Recorded by: Wren Farrar

Recorded by: Wren Farra Date Recorded: 6/19/10

Statewide Survey of Historic Properties Control Number: **State Historic Preservation Office** Status County Site No. South Carolina Department of Archives and History Quadrangle Name: 8301 Parklane Road Columbia, SC 29223-4905 (803) 896-6100 Tax Number: Intensive Survey Form Identification Historic Name: N/A Common Name: N/A Address/Location: 88 South Battery Street City: Charleston County: Charleston Vicinity of: South Battery Ownership: Category: □ Private ☐ State ■ Building ☐ Corporate ☐ Federal ☐ Site ☐ Unknown/Other ☐ City ☐ Structure ☐ County ☐ Object Historical Use: ⊠ single dwelling commercial Current Use: \square commercial multi dwelling ☐ other multi dwelling □ other SHPO National Register Determination of Eligibility: ☐ Eligible ☐ Not Eligible ☐ Potentially Eligible Listed ☐ Contributes to Eligible District ☐ Determined Eligible/Owner Objection □ Contributes to Listed District ☐ Removed from NR Other Designation: **Property Description** Construction Date: 1925 Construction Method: Stories: ☐ 1 ½ Stories Alteration Date: N/A Log Steel □ 2 Stories 2 ½ Stories Commercial Form: N/A ☐ Stories Other: Other: **Exterior Walls:** Historic Core Shape: Rectangular Square L T □Н ☐ Weatherboard ☐ Tabby ☐ Asphalt roll ☐ Beaded Weatherboard Brick ☐ Octagonal ☐ Synthetic siding Irregular ☐ Shiplap ☐ Brick Veneer ☐ Asbestos shingle Other: ☐ Pigmented Structural Glass ☐ Flushboard Stone Veneer ☐ Wood Shingle Cast-Stone ☐ Other: ☐ Stucco ☐ Marble

Porch Features Width: N/A Shape: N/A

Roof Features

Shape: Hipped

Materials: Asphalt shingles

Significant Architectural Features: N/A

☐ Stuccoed Masonry

☐ Stone Pier

☐ Concrete Block

☐ Stone

☐ Slab Construction

☐ Raised Basement

☐ Basement

Other:

Foundation:

☐ Brick Pier

Brick

☐ Brick Pier with Fill

Intensive Survey Form Site No.:

Alterations: N/A

Architect(s)/Builder(s): N/A

Historical Information

Historical Information: N/A

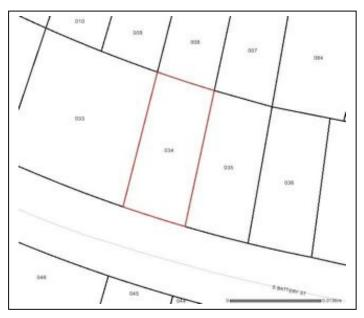
Source of Information:

"Charleston County GIS." Charleston County Government. ccgisweb.charlestoncounty.org/website/Charleston/viewer.htm (accessed June 14, 2010).


Photographs

Roll No. Neg. No. View of

Use Grid for Sketching



Attach Photographs Here



Program Management Recorded by: Wren Farrar

Recorded by: Wren Farra Date Recorded: 7/6/10

Statewide Survey of Historic Properties Control Number: **State Historic Preservation Office** Status County Site No. South Carolina Department of Archives and History Quadrangle Name: 8301 Parklane Road Columbia, SC 29223-4905 (803) 896-6100 Tax Number: Intensive Survey Form Identification Historic Name: N/A Common Name: N/A Address/Location: 91 South Battery Street City: Charleston County: Charleston Vicinity of: South Battery Ownership: Category: □ Private ☐ State ■ Building ☐ Corporate ☐ Federal ☐ Site ☐ Unknown/Other ☐ City ☐ Structure ☐ County ☐ Object Historical Use: ⊠ single dwelling commercial Current Use: \square commercial multi dwelling □ other multi dwelling □ other SHPO National Register Determination of Eligibility: ☐ Eligible ☐ Not Eligible ☐ Potentially Eligible Listed ☐ Contributes to Eligible District ☐ Determined Eligible/Owner Objection □ Contributes to Listed District ☐ Removed from NR Other Designation: **Property Description** Construction Date: 1985 Construction Method: Stories: ☐ 1 ½ Stories Alteration Date: N/A Log Steel □ 2 Stories 2 ½ Stories Commercial Form: N/A ☐ Stories Other: Other: Historic Core Shape: **Exterior Walls:** ☐ Asphalt roll ☐ Rectangular □Н ☐ Weatherboard ☐ Tabby Square L T U ☐ Beaded Weatherboard Brick ☐ Octagonal ☐ Synthetic siding Irregular Asbestos shingle ☐ Shiplap ☐ Brick Veneer Other: ☐ Pigmented Structural Glass ☐ Flushboard Stone Veneer ☐ Wood Shingle Cast-Stone ☐ Other: ☐ Marble Roof Features Foundation: Materials: Asphalt shingles ☐ Stuccoed Masonry ☐ Slab Construction

Porch Features Width: N/A

Shape: Gabled

Shape: 2nd story balcony above front door

Significant Architectural Features: N/A

☐ Stone Pier

☐ Concrete Block

☐ Stone

☐ Basement

Other:

☐ Raised Basement

☐ Brick Pier

Brick

☐ Brick Pier with Fill

Intensive Survey Form Site No.:

Alterations: N/A

Architect(s)/Builder(s): N/A

Historical Information

Historical Information: N/A

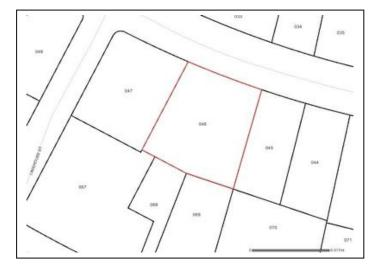
Source of Information:

"Charleston County GIS." Charleston County Government. ccgisweb.charlestoncounty.org/website/Charleston/viewer.htm (accessed June 14, 2010).

Photographs

Roll No. Neg. No. View of

Use Grid for Sketching



Attach Photographs Here



Program Management

Recorded by: Wren Farrar Date Recorded: 7/13/10

State Historic Preservation Office
South Carolina Department of Archives and History
8301 Parklane Road
Calumbia SC 2022 4005 (202) 805 5400

Columbia, SC 29223-4905 (803) 896-6100

Significant Architectural Features: N/A

Status County Site No.

Quadrangle Name:

Control Number:

Tax Number:

Intensive Su	ırvey Form									
Identificatio	n									
Historic Name:	N/A									
Common Name	e: N/A									
Address/Location	on: 92 South Bat	ttery Street								
City: Charleston	n			Coun	ty: Charles	ston				
Vicinity of: South	th Battery									
Ownership:		er	Category:		☑ Building☐ Site☐ Structure☐ Object					
Historical Use:	Single dwelling □ multi dwelling	☐ commercial Cu ☐ other			ent Use:		le dwelling ti dwelling			
SHPO National Eligible Not Eligible Contributes to E Contributes to L Other Designat	isted District	☐ Pot ☐ List ☐ Det	entially Eligible	er Object	ion					
Property De	scription									
Construction Da	ate: 1918		Stories: ☐ 1 ½ Stories	Construction Method: ☑ Frame						
Alteration Date	: N/A		2 Stories							
Commercial Fo	rm: N/A		☐ 2 ½ Stories ☐ Stories ☐ Other:		☐ Steel ☐ Other:					
Historic Core S ☐ Rectangular ☐ Square ☐ L ☐ T ☐ U	hape:		Exterior Walls: Weatherboard Beaded Weatherb Shiplap Flushboard Wood Shingle Stucco	ooard	☐ Tabby ☐ Brick ☐ Brick Vei ☐ Stone Vei ☐ Cast-Sto ☐ Marble	eneer	☐ Asbesto	ic siding		
Roof Features Materials: Slat Shape: Gable			Foundation: Not Visible Brick Pier Brick Pier with Fill Brick		☐ Stuccoed ☐ Stone Pi ☐ Stone ☐ Concrete	er	, [☐ Slab Construction ☐ Basement ☐ Raised Basement ☐ Other:		
Porch Features Width: N/A Shape: 1-story length of south	y front porch run	ning full-								

Intensive Survey Form

Alterations: N/A

Architect(s)/Builder(s): N/A

Historical Information

Historical Information: N/A

Source of Information:

"Charleston County GIS." Charleston County Government. ccgisweb.charlestoncounty.org/website/Charleston/viewer.htm (accessed June 14, 2010).

Photographs

Roll No. Neg. No. View of

Use Grid for Sketching



Attach Photographs Here



Program Management Recorded by: Wren Farrar

Recorded by: Wren Farra Date Recorded: 7/6/10

Statewide Survey of Historic Properties Control Number: **State Historic Preservation Office** Status County Site No. South Carolina Department of Archives and History Quadrangle Name: 8301 Parklane Road Columbia, SC 29223-4905 (803) 896-6100 Tax Number: Intensive Survey Form Identification Historic Name: N/A Common Name: N/A Address/Location: 94 South Battery Street City: Charleston County: Charleston Vicinity of: South Battery Ownership: Category: □ Private ☐ State ■ Building ☐ Corporate ☐ Federal ☐ Site ☐ Unknown/Other ☐ City ☐ Structure ☐ County ☐ Object Historical Use: ⊠ single dwelling commercial Current Use: \square commercial multi dwelling ☐ other multi dwelling ☐ other SHPO National Register Determination of Eligibility: ☐ Eligible ☐ Not Eligible ☐ Potentially Eligible Listed ☐ Contributes to Eligible District ☐ Determined Eligible/Owner Objection □ Contributes to Listed District ☐ Removed from NR Other Designation: **Property Description** Construction Date: 1927 Construction Method: Stories: ☐ 1 ½ Stories Alteration Date: N/A Log Steel ☐ 2 Stories 2 ½ Stories Commercial Form: N/A ☐ Stories Other: ☐ Other: **Exterior Walls:** Historic Core Shape: Rectangular Square L T □Н ☐ Weatherboard ☐ Tabby ☐ Asphalt roll ☐ Beaded Weatherboard Brick ☐ Octagonal ☐ Synthetic siding Irregular ☐ Shiplap ☐ Brick Veneer ☐ Asbestos shingle Other: ☐ Pigmented Structural Glass ☐ Flushboard Stone Veneer ☐ Wood Shingle Cast-Stone ☐ Other: ☐ Stucco ☐ Marble Roof Features Foundation:

Porch Features Width: N/A Shape: N/A

Significant Architectural Features: N/A

Materials: Asphalt shingles

Shape: Side-gabled

☐ Stuccoed Masonry

☐ Stone Pier

☐ Concrete Block

☐ Stone

☐ Slab Construction

☐ Raised Basement

☐ Basement

Other:

☐ Not Visible

☐ Brick Pier

Brick

☐ Brick Pier with Fill

Intensive Survey Form Site No.:

Alterations: N/A

Architect(s)/Builder(s): N/A

Historical Information

Historical Information: N/A

Source of Information:

"Charleston County GIS." Charleston County Government. ccgisweb.charlestoncounty.org/website/Charleston/viewer.htm (accessed June 14, 2010).

Photographs

Roll No. Neg. No. View of

Use Grid for Sketching



Attach Photographs Here



Program Management Recorded by: Wren Farrar

Recorded by: Wren Far Date Recorded: 7/6/10

Statewide Survey of Historic Properties Control Number: **State Historic Preservation Office** Status County Site No. South Carolina Department of Archives and History Quadrangle Name: 8301 Parklane Road Columbia, SC 29223-4905 (803) 896-6100 Tax Number: Intensive Survey Form Identification Historic Name: N/A Common Name: N/A Address/Location: 95 South Battery Street City: Charleston County: Charleston Vicinity of: South Battery Ownership: Category: □ Private ☐ State ■ Building ☐ Corporate ☐ Federal ☐ Site ☐ City ☐ Unknown/Other ☐ Structure ☐ County ☐ Object Historical Use: ⊠ single dwelling ☐ commercial Current Use: ☐ commercial multi dwelling ☐ other multi dwelling ☐ other SHPO National Register Determination of Eligibility: ☐ Eligible ☐ Not Eligible ☐ Potentially Eligible Listed ☐ Contributes to Eligible District ☐ Determined Eligible/Owner Objection □ Contributes to Listed District ☐ Removed from NR Other Designation: **Property Description** Construction Date: 1985 Stories: Construction Method: ☐ 1 ½ Stories Alteration Date: N/A Log Steel ☐ 2 Stories 2 ½ Stories Commercial Form: N/A ☐ Stories Other: Other: Historic Core Shape: **Exterior Walls:** Rectangular □Н ☐ Tabby ☐ Asphalt roll Beaded Weatherboard ☐ Octagonal Brick ☐ Synthetic siding Irregular ☐ Shiplap ☐ Brick Veneer ☐ Asbestos shingle Other: ☐ Pigmented Structural Glass ☐ Flushboard Stone Veneer ☐ Wood Shingle Cast-Stone ☐ Other: ☐ Stucco ☐ Marble Roof Features Foundation: ☐ Not Visible ☐ Stuccoed Masonry ☐ Slab Construction Materials: Asphalt shingles

Porch Features
Width: N/A

Shape: Hipped

Shape: Front elliptical portico

Significant Architectural Features: A curvilinear double-stairwell leads up to the elliptical portico on the north elevation which is supported by fluted Doric columns and is capped by a balcony of the same shape.

☐ Stone Pier

☐ Concrete Block

☐ Stone

☐ Basement

Other:

☐ Raised Basement

☐ Brick Pier

Brick

☐ Brick Pier with Fill

Intensive Survey Form

Alterations: N/A

Architect(s)/Builder(s): N/A

Historical Information

Historical Information: N/A

Source of Information:

"Charleston County GIS." Charleston County Government. ccgisweb.charlestoncounty.org/website/Charleston/viewer.htm (accessed June 14, 2010).

Photographs

Roll No. Neg. No. View of

Use Grid for Sketching



Attach Photographs Here



Program Management Recorded by: Wren Farrar

Recorded by: Wren Farra Date Recorded: 6/19/10

Statewide Survey of Historic Properties Control Number: **State Historic Preservation Office** Status County Site No. South Carolina Department of Archives and History Quadrangle Name: 8301 Parklane Road Columbia, SC 29223-4905 (803) 896-6100 Tax Number: Intensive Survey Form Identification Historic Name: N/A Common Name: N/A Address/Location: 96 South Battery Street City: Charleston County: Charleston Vicinity of: South Battery Ownership: Category: □ Private ☐ State ■ Building ☐ Corporate ☐ Federal ☐ Site ☐ City ☐ Unknown/Other ☐ Structure ☐ County ☐ Object Historical Use: ⊠ single dwelling commercial Current Use: ☐ commercial multi dwelling ☐ other multi dwelling ☐ other SHPO National Register Determination of Eligibility: ☐ Eligible ☐ Not Eligible ☐ Potentially Eligible Listed ☐ Contributes to Eligible District ☐ Determined Eligible/Owner Objection □ Contributes to Listed District ☐ Removed from NR Other Designation: **Property Description** Construction Date: 1918 Stories: Construction Method: ☐ 1 ½ Stories Alteration Date: N/A Log Steel ☐ 2 Stories 2 ½ Stories Commercial Form: N/A ☐ Stories Other: Other: Historic Core Shape: **Exterior Walls:** ☐ Asphalt roll ☐ Rectangular □Н ☐ Weatherboard ☐ Tabby ☐ Beaded Weatherboard Brick ☐ Octagonal ☐ Synthetic siding Irregular ☐ Shiplap ☐ Brick Veneer ☐ Asbestos shingle Other: ☐ Pigmented Structural Glass ☐ Flushboard Stone Veneer ☐ Wood Shingle Cast-Stone ☐ Other:

Porch Features

Width: N/A

Shape: Hipped

Roof Features

Materials: Red tile

Shape: Full-length ground story front porch

Significant Architectural Features: Variation of an American Foursquare residence.

☐ Marble

☐ Stone

☐ Stone Pier

☐ Concrete Block

☐ Stuccoed Masonry

☐ Slab Construction

☐ Raised Basement

☐ Basement

Other:

☐ Stucco

Foundation:

⊠ Not Visible

☐ Brick Pier

Brick

☐ Brick Pier with Fill

Intensive Survey Form

Alterations: N/A

Architect(s)/Builder(s): N/A

Historical Information

Historical Information: N/A

Source of Information:

"Charleston County GIS." Charleston County Government. ccgisweb.charlestoncounty.org/website/Charleston/viewer.htm (accessed June 14, 2010).

Photographs

Roll No. Neg. No. View of

Use Grid for Sketching



Attach Photographs Here



Program Management Recorded by: Wren Farrar

Recorded by: Wren Farra Date Recorded: 7/6/10

Statewide Survey of Historic Properties Control Number: **State Historic Preservation Office** Status County Site No. **South Carolina Department of Archives and History** Quadrangle Name: 8301 Parklane Road Columbia, SC 29223-4905 (803) 896-6100 Tax Number: Intensive Survey Form Identification Historic Name: N/A Common Name: N/A Address/Location: 97 South Battery Street City: Charleston County: Charleston Vicinity of: South Battery Ownership: ☑ Private ☐ State Category: □ Building ☐ Corporate ☐ Federal ☐ Site ☐ Unknown/Other ☐ City ☐ Structure County Object

Current Use:

multi dwelling

☐ commercial

☐ other

SHPO National Register Determination of Eligibility: ☐ Eligible ☐ Not Eligible District ☐ Potentially Eligible ☐ Listed ☐ Determined Eligible/Owner Objection

☐ commercial

☐ other

 □ Contributes to Listed District ☐ Removed from NR

Other Designation:

Property Description

Historical Use: ⊠ single dwelling

multi dwelling

Construction Date: 1956 Alteration Date: N/A Commercial Form: N/A	Stories: 1 ½ Stories 2 Stories 2 ½ Stories Stories Other:	Construction Method: ☐ Frame ☐ Log ☐ Steel ☐ Other:
Historic Core Shape: ☐ Rectangular ☐ H ☐ Square ☐ Octagonal ☑ L ☐ Irregular ☐ T ☐ Other: ☐ U	Exterior Walls: Weatherboard Beaded Weatherboard Shiplap Ilushboard Wood Shingle Stucco	☐ Tabby ☐ Asphalt roll ☐ Brick ☐ Synthetic siding ☐ Brick Veneer ☐ Asbestos shingle ☐ Stone Veneer ☐ Pigmented Structural Glass ☐ Cast-Stone ☐ Other: ☐ Marble
Roof Features Materials: Asphalt shingles Shape: Side-gabled	Foundation: ☐ Not Visible ☐ Brick Pier ☐ Brick Pier with Fill ☑ Brick	☐ Stuccoed Masonry ☐ Slab Construction ☐ Stone Pier ☐ Basement ☐ Stone ☐ Raised Basement ☐ Concrete Block ☐ Other:

Porch Features Width: N/A Shape: N/A

Significant Architectural Features: N/A

Intensive Survey Form Site No.:

Alterations: N/A

Architect(s)/Builder(s): N/A

Historical Information

Historical Information: N/A

Source of Information:

"Charleston County GIS." Charleston County Government. ccgisweb.charlestoncounty.org/website/Charleston/viewer.htm (accessed June 14, 2010).

Photographs

Roll No. Neg. No. View of

Use Grid for Sketching



Attach Photographs Here



Program Management Recorded by: Wren Farrar

Recorded by: Wren Farra Date Recorded: 6/19/10

Statewide Survey of Historic Properties Control Number: **State Historic Preservation Office** Status County Site No. South Carolina Department of Archives and History Quadrangle Name: 8301 Parklane Road Columbia, SC 29223-4905 (803) 896-6100 Tax Number: Intensive Survey Form Identification Historic Name: N/A Common Name: N/A Address/Location: 99 South Battery Street City: Charleston County: Charleston Vicinity of: South Battery Ownership: Category: □ Private ☐ State ■ Building ☐ Corporate ☐ Federal ☐ Site ☐ City ☐ Unknown/Other ☐ Structure ☐ County ☐ Object Historical Use: ⊠ single dwelling commercial Current Use: ☐ commercial multi dwelling ☐ other multi dwelling ☐ other SHPO National Register Determination of Eligibility: ☐ Eligible ☐ Not Eligible ☐ Potentially Eligible Listed ☐ Contributes to Eligible District ☐ Determined Eligible/Owner Objection □ Contributes to Listed District ☐ Removed from NR Other Designation: **Property Description** Construction Date: 1917 Stories: Construction Method: ☐ 1 ½ Stories Alteration Date: N/A Log Steel □ 2 Stories 2 ½ Stories Commercial Form: N/A ☐ Stories Other: Other: Historic Core Shape: **Exterior Walls:** ☐ Rectangular □н ☐ Weatherboard ☐ Tabby ☐ Asphalt roll Square L T U ☐ Beaded Weatherboard Brick ☐ Octagonal ☐ Synthetic siding Irregular ☐ Shiplap ☐ Brick Veneer ☐ Asbestos shingle Other: ☐ Pigmented Structural Glass ☐ Flushboard Stone Veneer ☐ Wood Shingle Cast-Stone ☐ Other: ☐ Marble

Porch Features Width: N/A Shape: N/A

Roof Features

Materials: Tile

Shape: Hipped

Significant Architectural Features: The American Foursquare residence reflects elements of the Prairie style including the overhanging eaves and the polychromatic façade separated by a horizontal runner course between the first and second floors.

☐ Stuccoed Masonry

☐ Stone Pier

☐ Concrete Block

☐ Stone

☐ Slab Construction

☐ Raised Basement

☐ Basement

Other:

Foundation:

☐ Not Visible

☐ Brick Pier

Brick

☐ Brick Pier with Fill

Intensive Survey Form Site No.:

Alterations: N/A

Architect(s)/Builder(s): N/A

Historical Information

Historical Information: N/A

Source of Information:

"Charleston County GIS." Charleston County Government. ccgisweb.charlestoncounty.org/website/Charleston/viewer.htm (accessed June 14, 2010).

Photographs

Roll No. Neg. No. View of

Use Grid for Sketching



Attach Photographs Here



Program Management Recorded by: Wren Farrar

Recorded by: Wren Farra Date Recorded: 6/19/10

Statewide Survey of Historic Properties

State Historic Preservation Office South Carolina Department of Archives and History 8301 Parklane Road Columbia, SC 29223-4905 (803) 896-6100

Significant Architectural Features: N/A

Status County Site No.

Quadrangle Name:

Control Number:

Tax Number:

Intensive Su	ırvey Form							
Identificatio	n							
Historic Name:	N/A							
Common Name	e: N/A							
Address/Location	on: 100 South Ba	attery Street						
City: Charlestor	า			Coun	ty: Charles	ston		
Vicinity of: Sout	h Battery							
Ownership:	☑ Private☐ Corporate☐ City☐ County	☐ State ☐ Federal ☐ Unknown/Oth	er	Categ	gory:	⊠ Build □ Site □ Strud □ Obje	cture	
Historical Use:	Single dwelling □ multi dwelling	☐ commercial ☐ other		Curre	ent Use:		e dwelling i dwelling	☐ commercial ☐ other
SHPO National Eligible Not Eligible Contributes to E Contributes to L Other Designat	isted District	☐ Pot ☐ List ☐ Det	entially Eligible	r Object	ion			
Property De	scription							
Construction Da	ate: 1924		Stories:		_	_	ction Meth	nod:
Alteration Date:	N/A		☐ 1 ½ Stories ☐ 2 Stories			Frame		
Commercial Fo	rm: N/A					Steel Other:		
Historic Core S ☐ Rectangular ☐ Square ☐ L ☐ T ☐ U	hape:		Exterior Walls: Weatherboard Beaded Weatherboard Shiplap Flushboard Wood Shingle Stucco	oard	☐ Tabby ☐ Brick ☐ Brick Ve ☐ Stone Vo ☐ Cast-Sto ☐ Marble	neer eneer	☐ Asphalt ☐ Syntheti ☐ Asbesto ☐ Pigmeni ☐ Other:	ic siding
Roof Features Materials: Met Shape: Hipped			Foundation: Not Visible Brick Pier Brick Pier with Fill Brick		Stuccoe	ier	, <u> </u>	☐ Slab Construction ☐ Basement ☐ Raised Basement ☐ Other:
Porch Features Width: N/A Shape: 2-story south facade	/ front porch run	ning entire						

Intensive Survey Form Site No.:

Alterations: N/A

Architect(s)/Builder(s): N/A

Historical Information

Historical Information: N/A

Source of Information:

"Charleston County GIS." Charleston County Government. ccgisweb.charlestoncounty.org/website/Charleston/viewer.htm (accessed June 14, 2010).

Photographs

Roll No. Neg. No. View of

Use Grid for Sketching



Attach Photographs Here



Program Management Recorded by: Wren Farrar

Recorded by: Wren Farra Date Recorded: 7/6/10

Statewide Survey of Historic Properties Control Number: **State Historic Preservation Office** Status County Site No. South Carolina Department of Archives and History Quadrangle Name: 8301 Parklane Road Columbia, SC 29223-4905 (803) 896-6100 Tax Number: Intensive Survey Form Identification Historic Name: N/A Common Name: N/A Address/Location: 101 South Battery Street City: Charleston County: Charleston Vicinity of: South Battery Ownership: Category: □ Private ☐ State ■ Building ☐ Corporate ☐ Federal ☐ Site ☐ City ☐ Unknown/Other ☐ Structure ☐ County ☐ Object Historical Use: ⊠ single dwelling commercial Current Use: ☐ commercial multi dwelling ☐ other multi dwelling ☐ other SHPO National Register Determination of Eligibility: ☐ Eligible ☐ Not Eligible ☐ Potentially Eligible Listed Contributes to Eligible District ☐ Determined Eligible/Owner Objection ☐ Contributes to Listed District ☐ Removed from NR Other Designation: **Property Description** Construction Date: 2007 Construction Method: Stories: ☐ 1 ½ Stories Alteration Date: N/A Log Steel □ 2 Stories 2 ½ Stories Commercial Form: N/A ☐ Stories Other: ☐ Other: Historic Core Shape: **Exterior Walls:** Rectangular Square L T ☐ Asphalt roll □Н ☐ Weatherboard ☐ Tabby ☐ Beaded Weatherboard Brick ☐ Octagonal ☐ Synthetic siding Irregular Asbestos shingle ☐ Shiplap ☐ Brick Veneer Other: ☐ Pigmented Structural Glass ☐ Flushboard Stone Veneer ☐ Wood Shingle Cast-Stone ☐ Other:

Materials: Metal Shape: Hipped variation

Roof Features

Porch Features Width: N/A Shape: N/A

Significant Architectural Features: N/A

☐ Marble

☐ Stone

☐ Stone Pier

☐ Concrete Block

☐ Stuccoed Masonry

☐ Slab Construction

☐ Raised Basement

☐ Basement

Other:

Foundation:

⊠ Not Visible

☐ Brick Pier

Brick

☐ Brick Pier with Fill

Intensive Survey Form Site No.:

Alterations: N/A

Architect(s)/Builder(s): N/A

Historical Information

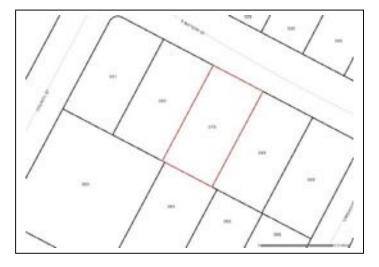
Historical Information: N/A

Source of Information:

"Charleston County GIS." Charleston County Government. ccgisweb.charlestoncounty.org/website/Charleston/viewer.htm (accessed June 14, 2010).

PhotographsRoll No. Neg. No. View of

Use Grid for Sketching



Attach Photographs Here



Program Management Recorded by: Wren Farrar

Date Recorded: 6/19/10

Statewide Survey of Historic Properties Control Number: **State Historic Preservation Office** Status County Site No. **South Carolina Department of Archives and History** Quadrangle Name:

8301 Parklane Road Columbia, SC 29223-4905 (803) 896-6100

Tax Number:

Intensive	Survey	Form

Significant Architectural Features: N/A

intensive of	nvey i Oilli								
Identificatio	n								
Historic Name:	N/A								
Common Name	e: N/A								
Address/Location	on: 102 South B	attery Street							
City: Charleston	n			Coun	ty: Charles	ton			
Vicinity of: Sout	th Battery								
Ownership:	☑ Private☐ Corporate☐ City☐ County	☐ State ☐ Federal ☐ Unknown/Oth	er	Categ		⊠ Bui □ Site □ Stru □ Obj	e ucture		
Historical Use:	Single dwelling □ multi dwelling	☐ commercial ☐ other		Curre			gle dwelling ti dwelling	☐ commercial ☐ other	
SHPO National Eligible Not Eligible Contributes to E Contributes to L Other Designat	isted District	☐ Pot ☐ List ☐ Det	entially Eligible	r Object	ion				
Property De	scription								
Construction Da	ate: 1920		Stories:				ction Met	hod:	
Alteration Date	: N/A		☐ 1 ½ Stories ☐ 2 Stories			Frame Log	Э		
Commercial Fo	rm: N/A		☐ 2 ½ Stories ☐ Stories ☐ Other:] Steel] Other	:		
Historic Core S Rectangular Square L T U U U U	hape: ☐ H ☐ Octagonal ☑ Irregular ☐ Other:		Exterior Walls: Weatherboard Beaded Weatherb Shiplap Flushboard Wood Shingle Stucco	oard	☐ Tabby ☐ Brick ☐ Brick Ver ☐ Stone Ve ☐ Cast-Stot ☐ Marble	eneer	Asphalt Synthet Asbesto Pigmen Other:	tic siding	
Roof Features Materials: Asp Shape: Hippe	-		Foundation: ☑ Not Visible ☐ Brick Pier ☐ Brick Pier with Fill ☐ Brick		Stuccoed Stone Pie	er	·	☐ Slab Construction☐ Basement☐ Raised Basement☐ Other:	
Porch Features Width: N/A Shape: Full-le	ngth front porch								

Intensive Survey Form Site No.:

Alterations: N/A

Architect(s)/Builder(s): N/A

Historical Information

Historical Information: N/A

Source of Information:

"Charleston County GIS." Charleston County Government. ccgisweb.charlestoncounty.org/website/Charleston/viewer.htm (accessed June 14, 2010).

Photographs

Roll No. Neg. No. View of

Use Grid for Sketching



Attach Photographs Here



Program Management Recorded by: Wren Farrar

Recorded by: Wren Farra Date Recorded: 7/6/10

Statewide Survey of Historic Properties Control Number:

State Historic Preservation Office South Carolina Department of Archives and History 8301 Parklane Road

Significant Architectural Features: N/A

Columbia, SC 29223-4905 (803) 896-6100 Status County Site No.

Quadrangle Name:

Tax Number:

Intensive Su	ırvey Form								
Identificatio	n								
Historic Name:	N/A								
Common Name	e: N/A								
Address/Location	on: 103 South B	attery Street							
City: Charleston	n			Coun	ty: Charle:	ston			
Vicinity of: Sout	th Battery								
Ownership:	☑ Private☐ Corporate☐ City☐ County	☐ State ☐ Federal ☐ Unknown/Oth	er	Categ	gory:	□ Building □ Site □ Structure □ Object			
Historical Use:	Single dwelling □ multi dwelling	☐ commercial ☐ other		Curre	nt Use:	⊠ single dv □ multi dwe		☐ commercial ☐ other	
☐ Eligible ☐ Not Eligible ☐ Contributes to E ☐ Contributes to L Other Designat	isted District	☐ Pot ☐ List ☐ Det	entially Eligible	er Object	ion				
Property De Construction Da	•		Stories:		_	onstruction	Moth	and:	
Alteration Date			1 ½ Stories			☑ Frame	ı ıvıcıı	iou.	
Commercial Fo						☐ Log ☐ Steel ☐ Other:			
Historic Core S ⊠ Rectangular □ Square □ L □ T □ U	hape:		Exterior Walls: Weatherboard Beaded Weatherb Shiplap Flushboard Wood Shingle Stucco	ooard	☐ Tabby☐ Brick☐ Brick Ve☐ Stone V☐ Cast-Sto☐ Marble	eneer	sbesto	roll ic siding ss shingle ted Structural Glass	
Roof Features Materials: Met Shape: Side-g			Foundation: Not Visible Brick Pier Brick Pier with Fill Brick		☐ Stuccoe ☐ Stone P ☐ Stone ☐ Concrete	ier	<u>[</u>	Slab Construction Basement Raised Basement Other:	
Porch Features Width: N/A Shape: N/A	•								

Intensive Survey Form

Alterations: N/A

Architect(s)/Builder(s): N/A

Historical Information

Historical Information: N/A

Source of Information:

"Charleston County GIS." Charleston County Government. ccgisweb.charlestoncounty.org/website/Charleston/viewer.htm (accessed June 14, 2010).

Photographs

Roll No. Neg. No. View of

Use Grid for Sketching



Attach Photographs Here



Program Management Recorded by: Wren Farrar

Date Recorded: 6/19/10

Statewide Survey of Historic Properties Control Number: **State Historic Preservation Office** Status County Site No. South Carolina Department of Archives and History Quadrangle Name: 8301 Parklane Road Columbia, SC 29223-4905 (803) 896-6100 Tax Number: Intensive Survey Form Identification Historic Name: N/A Common Name: N/A Address/Location: 104 South Battery Street City: Charleston County: Charleston Vicinity of: South Battery Ownership: Category: □ Private ☐ State ■ Building ☐ Corporate ☐ Federal ☐ Site ☐ City ☐ Unknown/Other ☐ Structure ☐ County ☐ Object Historical Use: ⊠ single dwelling commercial Current Use: ☐ commercial multi dwelling ☐ other multi dwelling ☐ other SHPO National Register Determination of Eligibility: ☐ Eligible ☐ Not Eligible ☐ Potentially Eligible Listed ☐ Contributes to Eligible District ☐ Determined Eligible/Owner Objection □ Contributes to Listed District ☐ Removed from NR Other Designation: **Property Description** Construction Date: 1930 Stories: Construction Method: ☐ 1 ½ Stories Alteration Date: N/A Log Steel ☐ 2 Stories 2 ½ Stories Commercial Form: N/A ☐ Stories Other: Other: Historic Core Shape: **Exterior Walls:** ☐ Rectangular☐ Square☐ L ☐ Asphalt roll □Н ☐ Weatherboard ☐ Tabby ☐ Beaded Weatherboard Brick ☐ Octagonal ☐ Synthetic siding Irregular ☐ Shiplap ☐ Brick Veneer ☐ Asbestos shingle Other: ☐ Pigmented Structural Glass ☐ Flushboard Stone Veneer ☐ Wood Shingle Cast-Stone ☐ Other: ☐ Stucco ☐ Marble

Porch Features Width: N/A Shape: N/A

Roof Features

Materials: Asphalt shingles

Shape: Gable-ended

Significant Architectural Features: Front façade features Palladian motif window as well as brick-detailing beneath the gabled eaves.

☐ Stuccoed Masonry

☐ Stone Pier

☐ Concrete Block

☐ Stone

☐ Slab Construction

☐ Raised Basement

☐ Basement

Other:

Foundation:

☐ Not Visible

☐ Brick Pier

Brick

☐ Brick Pier with Fill

Intensive Survey Form

Alterations: N/A

Architect(s)/Builder(s): N/A

Historical Information

Historical Information: N/A

Source of Information:

"Charleston County GIS." Charleston County Government. ccgisweb.charlestoncounty.org/website/Charleston/viewer.htm (accessed June 14, 2010).

Photographs

Roll No. Neg. No. View of

Use Grid for Sketching



Program Management Recorded by: Wren Farrar

Date Recorded: 7/6/10

Attach Photographs Here



Statewide Survey of Historic Properties

State Historic Preservation Office South Carolina Department of Archives and History 8301 Parklane Road Columbia, SC 29223-4905 (803) 896-6100

Status County Site No.

Quadrangle Name:

Control Number:

Tax Number:

Int	tensi	ve	Sur	vey	For	m

Significant Architectural Features: N/A

intensive ot	ii vey i Oilli								
Identificatio	n								
Historic Name:	N/A								
Common Name	e: N/A								
Address/Location	on: 105 South B	attery Street							
City: Charlestor	n			Count	ty: Charles	ton			
Vicinity of: Sout	th Battery								
Ownership:	☑ Private☐ Corporate☐ City☐ County	☐ State ☐ Federal ☐ Unknown/Oth	er	Categ	jory:	⊠ Buil □ Site □ Stru □ Obj	ıcture		
Historical Use:	Single dwelling □ multi dwelling	☐ commercial ☐ other		Curre	nt Use:		gle dwelling ti dwelling	☐ commercial ☐ other	
SHPO National ☐ Eligible ☐ Not Eligible ☐ Contributes to E ☑ Contributes to L Other Designat	isted District	☐ Pote☐ List☐ Det	entially Eligible	r Objecti	ion				
Property De	scription								
Construction Da	ate: 1925		Stories:				ction Meth	nod:	
Alteration Date:	: N/A		☐ 1 ½ Stories ☐ 2 Stories] Frame] Log	9		
Commercial Fo	rm: N/A		☐ 2 ½ Stories ☐ Stories ☐ Other:			Steel Other	:		
Historic Core S ☑ Rectangular ☐ Square ☐ L ☐ T ☐ U	hape:		Exterior Walls: Weatherboard Beaded Weatherboard Shiplap Flushboard Wood Shingle Stucco	oard	☐ Tabby ☐ Brick ☐ Brick Ver ☐ Stone Ver ☐ Cast-Sto ☐ Marble	eneer	☐ Asphalt ☐ Synthet ☐ Asbesto ☐ Pigmen ☐ Other:	ic siding	
Roof Features Materials: Slat Shape: Side-g			Foundation: Not Visible Brick Pier Brick Pier with Fill Brick		☐ Stuccoed ☐ Stone Pid ☐ Stone ☐ Concrete	er	, [☐ Slab Construction☐ Basement☐ Raised Basement☐ Other:	
Porch Features Width: N/A Shape: N/A									

A111

Intensive Survey Form Site No.:

Alterations: N/A

Architect(s)/Builder(s): N/A

Historical Information

Historical Information: N/A

Source of Information:

"Charleston County GIS." Charleston County Government. ccgisweb.charlestoncounty.org/website/Charleston/viewer.htm (accessed June 14, 2010).

PhotographsRoll No. Neg. No. View of

Use Grid for Sketching



Attach Photographs Here



Program Management Recorded by: Wren Farrar

Date Recorded: 6/19/10

Statewide Survey of Historic Properties

State Historic Preservation Office South Carolina Department of Archives and History 8301 Parklane Road Columbia, SC 29223-4905 (803) 896-6100

Significant Architectural Features: N/A

Quadrangle Name:

Control Number: / /

Status County Site No.

Tax Number:

Intensive Su	irvey Form								
Identification	n								
Historic Name:	N/A								
Common Name	e: N/A								
Address/Location	on: 106 South Ba	attery Street							
City: Charlestor	า			Coun	ty: Charles	ston			
Vicinity of: Sout	h Battery								
Ownership:	☑ Private☐ Corporate☐ City☐ County	State Federal Unknown/Oth	er	Categ	gory:	⊠ Buil □ Site □ Stru □ Obj	ıcture		
Historical Use:	Single dwelling □ multi dwelling	☐ commercial ☐ other		Curre	nt Use:		gle dwelling ti dwelling	☐ commercial ☐ other	
SHPO National Eligible Not Eligible Contributes to E Contributes to Li	isted District	☐ Pote☐ List☐ Det	entially Eligible	r Object	ion				
Property De	scription								
Construction Da	ate: 1920		Stories:				ction Meth	iod:	
Alteration Date:	N/A		☐ 1 ½ Stories ☐ 2 Stories			Frame	•		
Commercial Fo	rm: N/A		 2 ½ Stories ☐ Stories ☐ Other:			Steel Other:	:		
Historic Core SI ☐ Rectangular ☐ Square ☐ L ☐ T ☐ U	hape:		Exterior Walls: Weatherboard Beaded Weatherbo Shiplap Flushboard Wood Shingle Stucco	oard	☐ Tabby ☐ Brick ☐ Brick Ve ☐ Stone Ve ☐ Cast-Sto	eneer	☐ Asphalt☐ Syntheti☐ Asbesto☐ Pigment☐ Other:	c siding	
Roof Features Materials: Met Shape: Hipped			Foundation: Not Visible Brick Pier Brick Pier with Fill Brick		Stuccoed Stone Pi Stone Concrete	er	´ [Slab Construction Basement Raised Basement Other:	
	igth wrap-around / front porch wra								

Intensive Survey Form Site No.:

Alterations: N/A

Architect(s)/Builder(s): N/A

Historical Information

Historical Information: N/A

Source of Information:

"Charleston County GIS." Charleston County Government. ccgisweb.charlestoncounty.org/website/Charleston/viewer.htm (accessed June 14, 2010).

Photographs

Roll No. Neg. No. View of

Use Grid for Sketching



Attach Photographs Here



Program Management Recorded by: Wren Farrar

Date Recorded: 7/6/10

Statewide Survey of Historic Properties

State Historic Preservation Office South Carolina Department of Archives and History 8301 Parklane Road Columbia, SC 29223-4905 (803) 896-6100

(803) 896-6100 Tax Number:

Control Number:

Quadrangle Name:

Status County Site No.

Intensive Survey Form

ilitelisive su	nvey ronn								
Identificatio	n								
Historic Name:	N/A								
Common Name	e: N/A								
Address/Location	on: 108 South B	attery Street							
City: Charlestor	ı			Coun	ty: Charles	ton			
Vicinity of: Sout	h Battery								
Ownership:	☑ Private☐ Corporate☐ City☐ County	☐ State ☐ Federal ☐ Unknown/Oth	er	Cateo	gory:	⊠ Buil □ Site □ Stru □ Obj	e ucture		
Historical Use:	Single dwelling☐ multi dwelling	☐ commercial ☐ other		Curre	nt Use:		gle dwelling ti dwelling	☐ commercial ☐ other	
☐ Eligible ☐ Not Eligible ☐ Contributes to E ☑ Contributes to Li Other Designati	isted District	☐ Pot ☐ List ☐ Det	entially Eligible	r Object	ion				
Property De	scription								
Construction Da	ate: 1937		Stories:			onstru] Frame	ction Meth	nod:	
Alteration Date:	N/A		2 Stories			Log	5		
Commercial Fo	rm: N/A		✓ 2 ½ Stories☐ Stories☐ Other:] Steel] Other	:		
Historic Core SI ⊠ Rectangular □ Square □ L □ T □ U	hape:		Exterior Walls: Weatherboard Beaded Weatherboard Shiplap Flushboard Wood Shingle Stucco	oard	☐ Tabby ☐ Brick ☐ Brick Ver ☐ Stone Ver ☐ Cast-Sto ☐ Marble	eneer	Asphalt Synthet Asbesto Pigmen Other:	ic siding	
Roof Features Materials: Met Shape: Hipped			Foundation: ☑ Not Visible ☐ Brick Pier ☐ Brick Pier with Fill ☐ Brick		☐ Stuccoed ☐ Stone Pid ☐ Stone ☐ Concrete	er	· [Slab Construction Basement Raised Basemen Other:	
Porch Features Width: N/A Shape: N/A									

Significant Architectural Features: N/A

Intensive Survey Form Site No.:

Alterations: N/A

Architect(s)/Builder(s): N/A

Historical Information

Historical Information: N/A

Source of Information:

"Charleston County GIS." Charleston County Government. ccgisweb.charlestoncounty.org/website/Charleston/viewer.htm (accessed June 14, 2010).

Photographs

Roll No. Neg. No. View of

Use Grid for Sketching



Attach Photographs Here



Program Management Recorded by: Wren Farrar

Date Recorded: 7/6/10

Statewide Survey of Historic Properties

State Historic Preservation Office South Carolina Department of Archives and History 8301 Parklane Road

Columbia, SC 29223-4905 (803) 896-6100

Significant Architectural Features: N/A

Status County Site No.

Quadrangle Name:

Tax Number:

Control Number:

Intensive Sเ	ırvey Form								
Identificatio	n								
Historic Name:	N/A								
Address/Location	on: 109 South B	attery Street							
City: Charlestor	n			Count	ty: Charle	ston			
Vicinity of: Sou	th Battery								
Ownership:	☑ Private☐ Corporate☐ City☐ County	☐ State ☐ Federal ☐ Unknown/Oth	er	Categ	jory:	⊠ Buil □ Site □ Stru □ Obj	e ucture		
Historical Use:	Single dwelling multi dwelling mul	☐ commercial ☐ other		Curre	nt Use:		gle dwelling Iti dwelling	☐ commercial ☐ other	
SHPO National Eligible Not Eligible Contributes to E Contributes to L Other Designat	isted District	☐ Pot ☐ List ☐ Det	entially Eligible	r Objecti	on				
Property De	scription								
Construction Da	ate: 1951		Stories:				ction Metl	nod:	
Alteration Date	: N/A		☐ 1 ½ Stories ☐ 2 Stories			⊠ Frame	е		
Commercial Fo	rm: N/A		☐ 2 ½ Stories ☐ Stories ☐ Other:			☐ Steel ☐ Other	:		
Historic Core S ☑ Rectangular ☐ Square ☐ L ☐ T ☐ U	hape:		Exterior Walls: Weatherboard Beaded Weatherbo Shiplap Flushboard Wood Shingle Stucco	oard	☐ Tabby☐ Brick☐ Brick Ve☐ Stone V☐ Cast-Ste☐ Marble	'eneer	Asphalt Synthet Asbesto Pigmen Other:	ic siding	
Roof Features Materials: Asp Shape: Side-g			Foundation: Not Visible Brick Pier Brick Pier with Fill Brick		☐ Stuccoe ☐ Stone P ☐ Stone ☐ Concret	ier	[☐ Slab Construction☐ Basement☐ Raised Basement☐ Other:	
Porch Features Width: N/A Shape: N/A	3								

A117

Intensive Survey Form Site No.:

Alterations: N/A

Architect(s)/Builder(s): N/A

Historical Information

Historical Information: N/A

Source of Information:

"Charleston County GIS." Charleston County Government. ccgisweb.charlestoncounty.org/website/Charleston/viewer.htm (accessed June 14, 2010).

PhotographsRoll No. Neg. No. View of

Use Grid for Sketching



Attach Photographs Here



Program Management Recorded by: Wren Farrar

Date Recorded: 6/19/10

Statewide Survey of Historic Properties

State Historic Preservation Office South Carolina Department of Archives and History 8301 Parklane Road

Columbia, SC 29223-4905 (803) 896-6100

Intensive Survey Form

Significant Architectural Features: N/A

incinsive of	ii vey i oi iii								
Identificatio	n								
Historic Name:	N/A								
Common Name	e: N/A								
Address/Location	on: 111 South B	attery Street							
City: Charlestor	n			Coun	ty: Charles	ton			
Vicinity of: Sou	th Battery								
Ownership:	☑ Private☐ Corporate☐ City☐ County	☐ State ☐ Federal ☐ Unknown/Oth	er	Categ	gory:	⊠ Build □ Site □ Stru □ Obje	cture		
Historical Use:	Single dwelling □ multi dwelling	☐ commercial ☐ other		Curre	nt Use:		le dwelling i dwelling	☐ commercial ☐ other	
SHPO National Eligible Not Eligible Contributes to E Contributes to L Other Designat	isted District	☐ Pot ☐ List ☐ Det	entially Eligible	r Objecti	ion				
Construction Da	•		Stories:		Co	netruc	ction Meth	aod:	
Alteration Date			□ 1 ½ Stories		\boxtimes	Frame		iou.	
Commercial Fo			☐ 2 Stories ☐ 2 ½ Stories ☐ Stories ☐ Other:] Log] Steel] Other:			
Historic Core S ☑ Rectangular ☐ Square ☐ L ☐ T ☐ U	hape:		Exterior Walls: Weatherboard Beaded Weatherboard Shiplap Flushboard Wood Shingle Stucco	oard	☐ Tabby ☐ Brick ☐ Brick Ver ☐ Stone Ver ☐ Cast-Sto ☐ Marble	eneer	☐ Asphalt ☐ Synthet ☐ Asbesto ☐ Pigmen ☐ Other:	ic siding	
Roof Features Materials: Gre Shape: Hippe			Foundation: ⊠ Not Visible □ Brick Pier □ Brick Pier with Fill □ Brick		☐ Stuccoed ☐ Stone Pid ☐ Stone ☐ Concrete	er	, [☐ Slab Construction☐ Basement☐ Raised Basement☐ Other:	
Porch Features Width: N/A Shape: N/A	:								

Control Number:

Quadrangle Name:

Tax Number:

Status County Site No.

A119

Intensive Survey Form Site No.:

Alterations: N/A

Architect(s)/Builder(s): N/A

Historical Information

Historical Information: N/A

Source of Information:

"Charleston County GIS." Charleston County Government. ccgisweb.charlestoncounty.org/website/Charleston/viewer.htm (accessed June 14, 2010).

PhotographsRoll No. Neg. No. View of

Use Grid for Sketching



Attach Photographs Here



Program Management Recorded by: Wren Farrar

Date Recorded: 6/19/10

Statewide Survey of Historic Properties

State Historic Preservation Office South Carolina Department of Archives and History 8301 Parklane Road

Columbia, SC 29223-4905

223-4905 (803) 896-6100

Status County Site No.

Quadrangle Name:

Tax Number:

Control Number:

Intensive Su	ırvey Form							
Identificatio	n							
Historic Name:	N/A							
Common Name	e: N/A							
Address/Location	on: 112 South Ba	attery Street						
City: Charleston	n			Coun	ty: Charle:	ston		
Vicinity of: South	th Battery							
Ownership:	☑ Private☐ Corporate☐ City☐ County	☐ State ☐ Federal ☐ Unknown/Oth	er	Cate	gory:	⊠ Buil □ Site □ Stru □ Obj	e ucture	
Historical Use:	Single dwelling multi dwelling mul	☐ commercial ☐ other		Curre	ent Use:		gle dwelling ti dwelling	☐ commercial ☐ other
SHPO National Eligible Not Eligible Contributes to E Contributes to L Other Designat	isted District	☐ Pot ☐ List ☐ Det	entially Eligible	r Object	tion			
Property De	scription							
Construction Da	ate: 1937		Stories:		_	onstru ☑ Frame	ction Meth	nod:
Alteration Date	: N/A		2 Stories			Log	=	
Commercial Fo	rm: N/A		 2 ½ Stories Stories Other:		_	Steel Other	:	
Historic Core S ☐ Rectangular ☑ Square ☐ L ☐ T ☐ U	hape:		Exterior Walls: Weatherboard Beaded Weatherb Shiplap Flushboard Wood Shingle Stucco	oard	☐ Tabby ☐ Brick ☐ Brick Ve ☐ Stone V ☐ Cast-Sto	eneer	Asphalt Synthet Asbesto Pigmen Other:	ic siding
Roof Features Materials: Ter Shape: Gable	ra cotta shingles d		Foundation: Not Visible Brick Pier Brick Pier with Fill Brick		☐ Stuccoe ☐ Stone P ☐ Stone ☐ Concrete	ier	· [☐ Slab Construction ☐ Basement ☐ Raised Basement ☐ Other:
Porch Features Width: N/A Shape: 1-story the west elevat	y side porch on 1	st-story of						

Significant Architectural Features: A handsome pediment caps the exquisite Federal Revival style entryway.

Intensive Survey Form

Alterations: N/A

Architect(s)/Builder(s): N/A

Historical Information

Historical Information: N/A

Source of Information:

"Charleston County GIS." Charleston County Government. ccgisweb.charlestoncounty.org/website/Charleston/viewer.htm (accessed June 14, 2010).

Photographs

Roll No. Neg. No. View of

Use Grid for Sketching



Attach Photographs Here



Program Management Recorded by: Wren Farrar

Recorded by: Wren Farra Date Recorded: 7/6/10

Statewide Survey of Historic Properties Control Number: **State Historic Preservation Office** Status County Site No. South Carolina Department of Archives and History Quadrangle Name: 8301 Parklane Road Columbia, SC 29223-4905 (803) 896-6100 Tax Number: Intensive Survey Form Identification Historic Name: N/A Common Name: N/A Address/Location: 113 South Battery Street City: Charleston County: Charleston Vicinity of: South Battery Ownership: Category: □ Private ☐ State ■ Building ☐ Corporate ☐ Federal ☐ Site ☐ Unknown/Other ☐ City ☐ Structure ☐ County ☐ Object Historical Use: ⊠ single dwelling commercial Current Use: \square commercial multi dwelling ☐ other multi dwelling ☐ other SHPO National Register Determination of Eligibility: ☐ Eligible ☐ Not Eligible ☐ Potentially Eligible Listed Contributes to Eligible District ☐ Determined Eligible/Owner Objection ☐ Contributes to Listed District ☐ Removed from NR Other Designation: **Property Description** Construction Date: 2005 Construction Method: Stories: ☐ 1 ½ Stories Alteration Date: N/A Log Steel ☐ 2 Stories 2 ½ Stories ☑ 3 Stories Other: ☐ Other: **Exterior Walls:**

Commercial Form: N/A Historic Core Shape: Rectangular
Square
L
T □Н ☐ Octagonal Irregular Other: Roof Features Materials: Metal

Porch Features Width: N/A Shape: N/A

Shape: Hipped

Significant Architectural Features: N/A

- ☐ Asphalt roll ☐ Weatherboard ☐ Tabby ☐ Beaded Weatherboard Brick ☐ Synthetic siding
- ☐ Shiplap ☐ Brick Veneer ☐ Asbestos shingle ☐ Pigmented Structural Glass ☐ Flushboard Stone Veneer ☐ Wood Shingle Cast-Stone ☐ Other:
- ☐ Marble
- Foundation:
- ☐ Stuccoed Masonry ☐ Brick Pier ☐ Stone Pier ☐ Brick Pier with Fill ☐ Stone
- Brick ☐ Concrete Block
 - Other:

☐ Slab Construction

☐ Raised Basement

☐ Basement

Intensive Survey Form Site No.:

Alterations: N/A

Architect(s)/Builder(s): N/A

Historical Information

Historical Information: N/A

Source of Information:

"Charleston County GIS." Charleston County Government. ccgisweb.charlestoncounty.org/website/Charleston/viewer.htm (accessed June 14, 2010).

PhotographsRoll No. Neg. No. View of

Use Grid for Sketching



Program Management Recorded by: Wren Farrar Date Recorded: 6/19/10

Attach Photographs Here



Statewide Survey of Historic Properties Control Number: **State Historic Preservation Office** Status County Site No. South Carolina Department of Archives and History Quadrangle Name: 8301 Parklane Road Columbia, SC 29223-4905 (803) 896-6100 Tax Number: Intensive Survey Form Identification Historic Name: N/A Common Name: N/A Address/Location: 115 South Battery Street City: Charleston County: Charleston Vicinity of: South Battery Ownership: Category: □ Private ☐ State ■ Building ☐ Corporate ☐ Federal ☐ Site ☐ City ☐ Unknown/Other ☐ Structure ☐ County ☐ Object Historical Use: ⊠ single dwelling commercial Current Use: ☐ commercial multi dwelling ☐ other multi dwelling ☐ other SHPO National Register Determination of Eligibility: ☐ Eligible ☐ Not Eligible ☐ Potentially Eligible Listed ☐ Contributes to Eligible District ☐ Determined Eligible/Owner Objection □ Contributes to Listed District ☐ Removed from NR Other Designation: **Property Description** Construction Date: 1930 Stories: Construction Method: ☐ 1 ½ Stories Alteration Date: N/A Log Steel ☐ 2 Stories 2 ½ Stories Commercial Form: N/A ☐ Stories Other: Other: Historic Core Shape: **Exterior Walls:** Rectangular Square L T ☐ Asphalt roll □Н ☐ Weatherboard ☐ Tabby ☐ Beaded Weatherboard Brick ☐ Octagonal ☐ Synthetic siding Irregular ☐ Shiplap ☐ Brick Veneer ☐ Asbestos shingle Other: ☐ Pigmented Structural Glass ☐ Flushboard Stone Veneer ☐ Wood Shingle Cast-Stone ☐ Other: ☐ Stucco ☐ Marble

Porch Features Width: N/A Shape: N/A

Roof Features

Materials: Asphalt shingles

Shape: Gable-ended

Significant Architectural Features: Elliptical motifs such as the pediment above the front door and the attic-story window enhance the north elevation of this residence.

Foundation:

⊠ Not Visible

☐ Brick Pier

Brick

☐ Brick Pier with Fill

☐ Stuccoed Masonry

☐ Stone Pier

☐ Concrete Block

☐ Stone

☐ Slab Construction

☐ Raised Basement

☐ Basement

Other:

Intensive Survey Form Site No.:

Alterations: N/A

Architect(s)/Builder(s): N/A

Historical Information

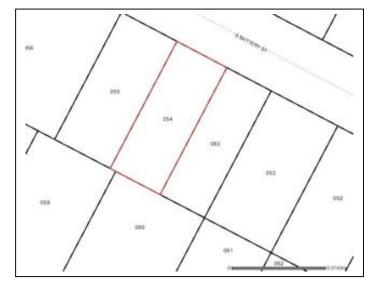
Historical Information: N/A

Source of Information:

"Charleston County GIS." Charleston County Government. ccgisweb.charlestoncounty.org/website/Charleston/viewer.htm (accessed June 14, 2010).

PhotographsRoll No. Neg. No. View of

Use Grid for Sketching



Program Management Recorded by: Wren Farrar

Date Recorded: 6/19/10

Attach Photographs Here



State Historic Preservation Office South Carolina Department of Archives and History 8301 Parklane Road Columbia, SC 29223-4905

(803) 896-6100 Tax Number:

Control Number:

Quadrangle Name:

Status County Site No.

Shape: N/A

Intensive Su	rvey Form							
Identificatio	n							
Historic Name:	N/A							
Common Name	:: N/A							
Address/Location	on: 116 South B	attery Street						
City: Charlestor	1			Count	y: Charle	ston		
Vicinity of: Sout	h Battery							
Ownership:	☑ Private☐ Corporate☐ City☐ County	☐ State ☐ Federal ☐ Unknown/Oth	er	Categ	ory:	☑ Building☐ Site☐ Structure☐ Object		
Historical Use:	Single dwelling☐ multi dwelling	☐ commercial ☐ other		Curre	nt Use:			
SHPO National ☐ Eligible ☐ Not Eligible ☐ Contributes to E ☑ Contributes to Li Other Designati	isted District	☐ Pot ☐ List ☐ Det	entially Eligible	er Objecti	on			
Property De	scription							
Construction Da	ate: 1925		Stories:		_	construction M	ethod:	
Alteration Date: Commercial Fo			☐ 1 ½ Stories ☐ 2 Stories ☐ 2 ½ Stories ☐ Stories ☐ Other:		<u>[</u>	☑ Frame ☐ Log ☐ Steel ☐ Other:		
Historic Core SI ☐ Rectangular ☑ Square ☐ L ☐ T ☐ U	hape:		Exterior Walls: Weatherboard Beaded Weatherb Shiplap Flushboard Wood Shingle Stucco	ooard	☐ Tabby ☐ Brick ☐ Brick Ve ☐ Stone V ☐ Cast-Ste ☐ Marble	eneer	netic siding estos shingle ented Structural Glass	
Roof Features Materials: Terr Shape: Hipped			Foundation: Not Visible Brick Pier Brick Pier with Fill Brick		Stuccoe Stone P Stone Concret	lier	Slab Construction Basement Raised Basement Other:	
Porch Features Width: N/A								

Significant Architectural Features: This unusual American Foursquare residence reflects Prairie style influences including the overhanging eaves and the polychromatic façade while at the same time keeps with the area's architectural history with features like the elliptical motifs above the front entryway and ground floor windows.

Intensive Survey Form

Alterations: N/A

Architect(s)/Builder(s): N/A

Historical Information

Historical Information: N/A

Source of Information:

"Charleston County GIS." Charleston County Government. ccgisweb.charlestoncounty.org/website/Charleston/viewer.htm (accessed June 14, 2010).

Photographs

Roll No. Neg. No. View of

Use Grid for Sketching



Attach Photographs Here



Program Management Recorded by: Wren Farrar

Date Recorded: 7/6/10

State Historic Preservation Office South Carolina Department of Archives and History 8301 Parklane Road

Columbia, SC 29223-4905 (803) 896-6100

Significant Architectural Features: N/A

Status County Site No.

Quadrangle Name:

Control Number:

Tax Number:

Intensive Survey Form	1							
Identification								
Historic Name: N/A								
Common Name: N/A								
Address/Location: 117 South	n Battery Street							
City: Charleston			Coun	ty: Charles	ston			
Vicinity of: South Battery								
Ownership:	☐ State ☐ Federal ☐ Unknown/Oth	er	Cateo	gory:	⊠ Buil □ Site □ Stru □ Obj	ıcture		
Historical Use: ⊠ single dwelli ☐ multi dwellir			Curre	nt Use:		gle dwelling ti dwelling	☐ commercial ☐ other	
SHPO National Register Det ☐ Eligible ☐ Not Eligible ☐ Contributes to Eligible District ☑ Contributes to Listed District Other Designation:	☐ Pot ☐ List ☐ Det	entially Eligible	r Object	ion				
Property Description								
Construction Date: 1941 Alteration Date: N/A Commercial Form: N/A		Stories: 1 ½ Stories 2 Stories 2 ½ Stories Stories Other:			onstru ☑ Frame ☑ Log ☑ Steel ☑ Other		nod:	
Historic Core Shape: ☑ Rectangular ☐ H ☐ Square ☐ Octagonal ☐ L ☐ Irregular ☐ T ☐ Other: ☐ U		Exterior Walls: Weatherboard Beaded Weatherb Shiplap Flushboard Wood Shingle Stucco	oard	☐ Tabby ☐ Brick ☐ Brick Ve ☐ Stone Ve ☐ Cast-Sto	eneer	☐ Asphalt ☐ Synthet ☐ Asbesto ☐ Pigmen ☐ Other:	ic siding	
Roof Features Materials: Asphalt shingles Shape: Gable-ended		Foundation: ⊠ Not Visible □ Brick Pier □ Brick Pier with Fill □ Brick		☐ Stuccoe ☐ Stone Pi ☐ Stone ☐ Concrete	ier	· [☐ Slab Construction☐ Basement☐ Raised Basement☐ Other:	
Porch Features Width: N/A Shape: N/A								

Intensive Survey Form Site No.:

Alterations: N/A

Architect(s)/Builder(s): N/A

Historical Information

Historical Information: N/A

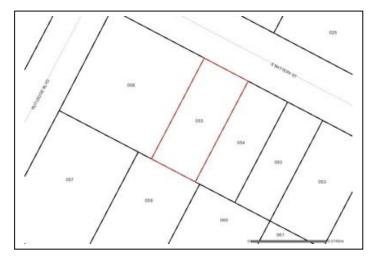
Source of Information:

"Charleston County GIS." Charleston County Government. ccgisweb.charlestoncounty.org/website/Charleston/viewer.htm (accessed June 14, 2010).

Photographs

Roll No. Neg. No. View of

Use Grid for Sketching



Attach Photographs Here



Program Management Recorded by: Wren Farrar

Date Recorded: 6/19/10

State Historic Preservation Office South Carolina Department of Archives and History 8301 Parklane Road

Columbia, SC 29223-4905 (803) 896-6100

Status County Site No.

Quadrangle Name:

Tax Number:

Control Number:

Intensive Su	ırvey Form								
Identificatio	n								
Historic Name:	N/A								
Common Name	e: N/A								
Address/Location	on: 120 South Ba	attery Street							
City: Charlestor	า			Coun	ty: Charle	ston			
Vicinity of: Sout	th Battery								
Ownership:	☑ Private☐ Corporate☐ City☐ County	☐ State ☐ Federal ☐ Unknown/Oth	er	Cate	gory:	☑ Building☐ Site☐ Structure☐ Object			
Historical Use:	Single dwelling multi dwelling mul	☐ commercial ☐ other		Current Use:		_ `		☐ commercial ☐ other	
SHPO National Eligible Not Eligible Contributes to E Contributes to L Other Designat	isted District	☐ Pot ☐ List ☐ Det	entially Eligible	er Object	ion				
Property De	scription								
Construction Da	ate: 1934		Stories:		_	onstruction	Meth	iod:	
Alteration Date:	: N/A		☐ 1 ½ Stories ☐ 2 Stories		Ī	⊠ Frame □ Log			
Commercial Fo	rm: N/A		☐ 2 ½ Stories ☐ Stories ☐ Other:			☐ Steel ☐ Other:			
Historic Core S ☐ Rectangular ☑ Square ☐ L ☐ T ☐ U	hape:		Exterior Walls: Weatherboard Beaded Weatherb Shiplap Flushboard Wood Shingle Stucco	ooard	☐ Tabby ☐ Brick ☐ Brick Ve ☐ Stone V ☐ Cast-Ste ☐ Marble	eneer Sylveneer Pi	sbesto: gment	roll c siding s shingle ed Structural Glass	
Roof Features Materials: Met Shape: Hipped			Foundation: Not Visible Brick Pier Brick Pier with Fill Brick		☐ Stuccoe ☐ Stone P ☐ Stone ☐ Concret			Slab Construction Basement Raised Basement Other:	
Porch Features Width: N/A Shape: 2-story	, v piazza on west	elevation							

Significant Architectural Features: A curvilinear double staircase approaches an elliptical front portico supported by Doric columns and sheltering the Federal Revival styled front entryway.

Intensive Survey Form

Alterations: N/A

Architect(s)/Builder(s): N/A

Historical Information

Historical Information: N/A

Source of Information:

"Charleston County GIS." Charleston County Government. ccgisweb.charlestoncounty.org/website/Charleston/viewer.htm (accessed June 14, 2010).

Photographs

Roll No. Neg. No. View of

Use Grid for Sketching



Attach Photographs Here

Site No.:



Program Management Recorded by: Wren Farrar

Date Recorded: 7/8/10

State Historic Preservation Office South Carolina Department of Archives and History 8301 Parklane Road

Columbia, SC 29223-4905

(803) 896-6100

Status County Site No.

Quadrangle Name:

Tax Number:

Control Number:

Intensive Sเ	ırvey Form								
Identificatio	n								
Historic Name:	N/A								
Common Name	e: N/A								
Address/Location	on: 29 Rutledge	Boulevard							
City: Charlestor	า			Coun	ty: Charle	ston			
Vicinity of: Sout	th Battery								
Ownership:	☑ Private☐ Corporate☐ City☐ County	☐ State ☐ Federal ☐ Unknown/Oth	er	Cateo	gory:	⊠ Bui □ Site □ Stru □ Obj	e ucture		
Historical Use:	Single dwelling multi dwelling mul	☐ commercial ☐ other		Curre	nt Use:		gle dwelling ti dwelling	☐ commercial ☐ other	
SHPO National ☐ Eligible ☐ Not Eligible ☐ Contributes to E ☑ Contributes to L Other Designat	isted District	☐ Pot ☐ List ☐ Det	entially Eligible	er Object	ion				
Property De	scription								
Construction Da	ate: 1917		Stories:		_		ction Met	hod:	
Alteration Date:	: N/A		☐ 1 ½ Stories ☐ 2 Stories		Ī	⊠ Frame	9		
Commercial Fo	rm: N/A		✓ 2 ½ Stories☐ Stories☐ Other:			☐ Steel ☐ Other	:		
Historic Core S ☑ Rectangular ☐ Square ☐ L ☐ T ☐ U	hape:		Exterior Walls: Weatherboard Beaded Weatherb Shiplap Flushboard Wood Shingle Stucco	ooard	☐ Tabby ☐ Brick ☐ Brick Ve ☐ Stone Ve ☐ Cast-Ste ☐ Marble	'eneer	Asphalt Synthet Asbeste Pigmen Other:	tic siding	
Roof Features Materials: Asp Shape: Gable	•		Foundation: Not Visible Brick Pier Brick Pier with Fill Brick		☐ Stuccoe ☐ Stone P ☐ Stone ☐ Concret	ier	Í	☐ Slab Construction☐ Basement☐ Raised Basement☐ Other:	
Porch Features Width: N/A Shape: Piazza	a on south eleva	tion							

Significant Architectural Features: This beautiful brick residence features a masonry decorative element of segmental arches above all of the windows.

Intensive Survey Form Site No.:

Alterations: N/A

Architect(s)/Builder(s): N/A

Historical Information

Historical Information: N/A

Source of Information:

"Charleston County GIS." Charleston County Government. ccgisweb.charlestoncounty.org/website/Charleston/viewer.htm (accessed June 14, 2010).

PhotographsRoll No. Neg. No. View of

Use Grid for Sketching



Attach Photographs Here



Program Management Recorded by: Wren Farrar

Date Recorded: 6/19/10

State Historic Preservation Office South Carolina Department of Archives and History 8301 Parklane Road Columbia, SC 29223-4905 (803) 896-6100

(803) 896-6100 Tax Number:

Control Number:

Quadrangle Name:

Status County Site No.

Intensive Survey Form

intensive St	arvey Form								
Identificatio	n								
Historic Name:	N/A								
Common Name	e: N/A								
Address/Locati	on: 30 Rutledge	Boulevard							
City: Charlesto	n			Coun	ty: Charle	ston			
Vicinity of: Sou	th Battery								
Ownership:	☑ Private☐ Corporate☐ City☐ County	☐ State ☐ Federal ☐ Unknown/Oth	er	Cate	gory:	⊠ Build □ Site □ Stru □ Obje	cture		
Historical Use:	Single dwelling multi dwelling mul	☐ commercial ☐ other	Curre	Current Use:		Single dwelling ☐ commercial☐ multi dwelling ☐ other			
SHPO National Eligible Not Eligible Contributes to E Contributes to L Other Designat	isted District	☐ Pot ☐ List ☐ Det	entially Eligible	er Object	tion				
Property De	escription								
Construction D	ate: 1929		Stories: ☐ 1 ½ Stories				ction Met	hod:	
Alteration Date	: N/A		2 Stories		⊠ Frame □ Log □ Steel □ Other:				
Commercial Fo	orm: N/A		☑ 2 ½ Stories☐ Stories☐ Other:						
Historic Core S ⊠ Rectangular □ Square □ L □ T □ U	chape: ☐ H ☐ Octagonal ☐ Irregular ☐ Other:		Exterior Walls: Weatherboard Beaded Weathert Shiplap Flushboard Wood Shingle Stucco	board	☐ Tabby ☐ Brick ☐ Brick Ve ☐ Stone V ☐ Cast-Ste ☐ Marble	'eneer	☐ Asphalt☐ Synthet☐ Asbesto☐ Pigmen☐ Other:	tic siding	
Roof Features Materials: Me Shape: Side-ç			Foundation: Not Visible Brick Pier Brick Pier with Fill Brick	I	☐ Stuccoe ☐ Stone P ☐ Stone ☐ Concret	ier	Í	☐ Slab Construction☐ Basement☐ Raised Basement☐ Other:	
Porch Features Width: N/A Shape: 2 nd -sto elevation	ory piazza on the	south							

Significant Architectural Features: A balcony supported by Doric columns shelters the handsome Federal Revival style front entryway of this pleasant residence. Also, the cornice is adorned with heavy modillions again reflecting this historic precedent.

Intensive Survey Form

Site No.:

Alterations: N/A

Architect(s)/Builder(s): N/A

Historical Information

Historical Information: N/A

Source of Information:

"Charleston County GIS." Charleston County Government. ccgisweb.charlestoncounty.org/website/Charleston/viewer.htm (accessed June 14, 2010).

Photographs

Roll No. Neg. No. View of

Use Grid for Sketching



Attach Photographs Here



Program Management Recorded by: Wren Farrar

Date Recorded: 7/13/10

State Historic Preservation Office South Carolina Department of Archives and History 8301 Parklane Road Columbia, SC 29223-4905 (803) 896-6100

audurungio manno

Quadrangle Name:

Status County Site No.

Control Number:

Tax Number:

Columbia, SC 29223-4905 (8

Intensive of	ii vey i oiiii								
Identificatio	n								
Historic Name:	N/A								
Common Name	e: N/A								
Address/Locati	on: 122 South B	attery Street							
City: Charleston	n			Coun	ty: Charles	ston			
Vicinity of: Sou	th Battery								
Ownership:	☑ Private☐ Corporate☐ City☐ County	☐ State ☐ Federal ☐ Unknown/Oth		Categ	gory:	☐ Build ☐ Site ☐ Struc ☐ Object	ture		
Historical Use:	⊠ single dwelling □ multi dwelling □				Current Use: ⊠ single ☐ multi d			☐ commercial ☐ other	
SHPO National Eligible Not Eligible Contributes to E Contributes to L Other Designat	isted District	☐ Pot ☐ Lisi ☐ Def	entially Eligible	Object	ion				
Property De	scription								
Construction D	ate: 1922		Stories:				tion Metl	nod:	
Alteration Date	: N/A		☐ 1 ½ Stories ☑ 2 Stories			Frame Log			
Commercial Fo	orm: N/A		☐ 2 ½ Stories ☐ Stories ☐ Other:		☐ Steel ☐ Other:				
Historic Core S ⊠ Rectangular □ Square □ L □ T □ U	hape: H Octagonal Irregular Other:		Exterior Walls: Weatherboard Beaded Weatherbo Shiplap Flushboard Wood Shingle Stucco	ard	☐ Tabby ☐ Brick ☐ Brick Ve ☐ Stone Ve ☐ Cast-Sto	neer [eneer [Asphalt Synthet Asbesto Pigmen Other:	ic siding	
Roof Features Materials: Tile Shape: Hippe			Foundation: ☑ Not Visible ☐ Brick Pier ☐ Brick Pier with Fill ☐ Brick		☐ Stuccoed☐ Stone Pi☐ Stone☐ Concrete	ier	[☐ Slab Construction☐ Basement☐ Raised Basement☐ Other:	
Porch Features Width: N/A Shape: 2-story	s y piazza on west	elevation							
Significant Arch	nitectural Feature	es: N/A							

Intensive Survey Form

Alterations: N/A

Architect(s)/Builder(s): N/A

Historical Information

Historical Information: N/A

Source of Information:

"Charleston County GIS." Charleston County Government. ccgisweb.charlestoncounty.org/website/Charleston/viewer.htm (accessed June 14, 2010).

Photographs

Roll No. Neg. No. View of

Use Grid for Sketching



Attach Photographs Here



Program Management Recorded by: Wren Farrar

Recorded by: Wren Farra Date Recorded: 7/8/10

State Historic Preservation Office South Carolina Department of Archives and History 8301 Parklane Road

Columbia, SC 29223-4905 (803) 896-6100

Significant Architectural Features: N/A

Status County Site No.

Quadrangle Name:

Control Number:

Tax Number:

Intensive Sเ	urvey Form								
Identificatio	n								
Historic Name:	N/A								
Common Name	e: N/A								
Address/Location	on: 124 South B	attery Street							
City: Charlesto	n			Coun	ty: Charle:	ston			
Vicinity of: Sou	th Battery								
Ownership:	☑ Private☐ Corporate☐ City☐ County	☐ State ☐ Federal ☐ Unknown/Othe	ır	Categ	gory:	⊠ Buil □ Site □ Stru □ Obj	e ucture		
Historical Use:	⊠ single dwelling □ multi dwelling □	☐ commercial ☐ other		Curre	Current Use:		Single dwelling ☐ commercial ☐ multi dwelling ☐ other		
SHPO National ☐ Eligible ☑ Not Eligible ☐ Contributes to E ☐ Contributes to L Other Designat	isted District	☐ Pote ☐ Liste ☐ Dete	ntially Eligible	r Object	ion				
Property De	scription								
Construction Da	ate: 2008		Stories:		_		ction Metl	hod:	
Alteration Date	: N/A		☐ 1 ½ Stories☑ 2 Stories		_	⊠ Frame ⊒ Log	Э		
Commercial Fo	orm: N/A		☐ 2 ½ Stories ☐ Stories ☐ Other:			☐ Steel ☐ Other	:		
Historic Core S ☑ Rectangular ☐ Square ☐ L ☐ T ☐ U	hape:		Exterior Walls: Weatherboard Beaded Weatherb Shiplap Flushboard Wood Shingle Stucco	oard	☐ Tabby ☐ Brick ☐ Brick Ve ☐ Stone V ☐ Cast-Sto	eneer	Asphalt Synthet Asbesto Pigmen Other:	ic siding	
Roof Features Materials: Met Shape: Hippe			Foundation: ☑ Not Visible ☐ Brick Pier ☐ Brick Pier with Fill ☐ Brick		☐ Stuccoe ☐ Stone P ☐ Stone ☐ Concrete	ier	, [☐ Slab Construction☐ Basement☐ Raised Basement☐ Other:	
Porch Features Width: N/A Shape: N/A	3								

Intensive Survey Form Site No.:

Alterations: N/A

Architect(s)/Builder(s): N/A

Historical Information

Historical Information: N/A

Source of Information:

"Charleston County GIS." Charleston County Government. ccgisweb.charlestoncounty.org/website/Charleston/viewer.htm (accessed June 14, 2010).

Photographs

Roll No. Neg. No. View of


Use Grid for Sketching



Program Management Recorded by: Wren Farrar

Date Recorded: 7/8/10

Attach Photographs Here



Statewide Survey of Historic Properties Control Number: **State Historic Preservation Office** Status County Site No. South Carolina Department of Archives and History Quadrangle Name: 8301 Parklane Road Columbia, SC 29223-4905 (803) 896-6100 Tax Number: Intensive Survey Form Identification Historic Name: N/A Common Name: N/A Address/Location: 126 South Battery Street City: Charleston County: Charleston Vicinity of: South Battery Ownership: Category: □ Private ☐ State ■ Building ☐ Corporate ☐ Federal ☐ Site ☐ City ☐ Unknown/Other ☐ Structure ☐ County ☐ Object Historical Use: ⊠ single dwelling commercial Current Use: ☐ commercial multi dwelling ☐ other multi dwelling ☐ other SHPO National Register Determination of Eligibility: ☐ Eligible ☐ Not Eligible ☐ Potentially Eligible Listed ☐ Contributes to Eligible District ☐ Determined Eligible/Owner Objection □ Contributes to Listed District ☐ Removed from NR Other Designation: **Property Description** Construction Date: 1930 Stories: Construction Method: ☐ 1 ½ Stories Alteration Date: N/A Log Steel ☐ 2 Stories 2 ½ Stories Commercial Form: N/A ☐ Stories Other: Other: Historic Core Shape: **Exterior Walls:** ☐ Rectangular☐ Square☐ L ☐ Asphalt roll □Н ☐ Weatherboard ☐ Tabby ☐ Beaded Weatherboard Brick ☐ Octagonal ☐ Synthetic siding Irregular ☐ Shiplap ☐ Brick Veneer ☐ Asbestos shingle Other: ☐ Pigmented Structural Glass ☐ Flushboard Stone Veneer ☐ Wood Shingle Cast-Stone ☐ Other: ☐ Stucco ☐ Marble

Porch Features Width: N/A

Roof Features

Materials: Asphalt shingles

Shape: Gable-ended

Shape: 2-story piazza on east elevation

Significant Architectural Features: Palladian motif windows are featured on the front facade.

Foundation:

☐ Not Visible

☐ Brick Pier

Brick

☐ Brick Pier with Fill

☐ Stuccoed Masonry

☐ Stone Pier

☐ Concrete Block

☐ Stone

☐ Slab Construction

☐ Raised Basement

☐ Basement

Other:

Intensive Survey Form

Alterations: N/A

Architect(s)/Builder(s): N/A

Historical Information

Historical Information: N/A

Source of Information:

"Charleston County GIS." Charleston County Government. ccgisweb.charlestoncounty.org/website/Charleston/viewer.htm (accessed June 14, 2010).

Photographs

Roll No. Neg. No. View of

Use Grid for Sketching



Attach Photographs Here



Program Management Recorded by: Wren Farrar

Recorded by: Wren Far Date Recorded: 7/8/10

Statewide Survey of Historic Properties Control Number: **State Historic Preservation Office** Status County Site No. **South Carolina Department of Archives and History** Quadrangle Name: 8301 Parklane Road Columbia, SC 29223-4905 (803) 896-6100 Tax Number: Intensive Survey Form Identification Historic Name: N/A Common Name: N/A Address/Location: 127 South Battery Street City: Charleston County: Charleston Vicinity of: South Battery Ownership: ☑ Private ☐ State Category: □ Building ☐ Corporate ☐ Federal ☐ Site ☐ Unknown/Other ☐ City ☐ Structure County Object ☐ commercial Historical Use: ⊠ single dwelling Current Use: ☐ commercial multi dwelling ☐ other multi dwelling ☐ other SHPO National Register Determination of Eligibility: ☐ Eligible ☐ Not Eligible District ☐ Potentially Eligible ☐ Listed ☐ Determined Eligible/Owner Objection □ Contributes to Listed District ☐ Removed from NR Other Designation:

Property Description

Troperty Description		
Construction Date: 1931 Alteration Date: N/A	Stories: ☐ 1 ½ Stories ☑ 2 Stories ☐ 2 ½ Stories	Construction Method: ☐ Frame ☐ Log ☐ Steel
Commercial Form: N/A	Stories Other:	Other:
Historic Core Shape: Rectangular	Exterior Walls: Weatherboard Beaded Weatherboard Shiplap Flushboard Wood Shingle Stucco	□ Tabby □ Asphalt roll □ Brick □ Synthetic siding □ Brick Veneer □ Asbestos shingle □ Stone Veneer □ Pigmented Structural Glass □ Cast-Stone □ Other: □ Marble
Roof Features Materials: Asphalt shingles Shape: Hipped	Foundation: ☑ Not Visible ☐ Brick Pier ☐ Brick Pier with Fill ☐ Brick	Stuccoed Masonry □ Slab Construction Stone Pier □ Basement □ Stone □ Raised Basement □ Concrete Block □ Other:

Porch Features Width: N/A Shape: N/A

Significant Architectural Features: N/A

Intensive Survey Form Site No.:

Alterations: N/A

Architect(s)/Builder(s): N/A

Historical Information

Historical Information: N/A

Source of Information:

"Charleston County GIS." Charleston County Government. ccgisweb.charlestoncounty.org/website/Charleston/viewer.htm (accessed June 14, 2010).

Photographs

Roll No. Neg. No. View of

Use Grid for Sketching



Attach Photographs Here



Program Management Recorded by: Wren Farrar

Date Recorded: 7/13/10

State Historic Preservation Office South Carolina Department of Archives and History 8301 Parklane Road

Columbia, SC 29223-4905 (803) 896-6100

Significant Architectural Features: N/A

Status County Site No.

Quadrangle Name:

Tax Number:

Control Number:

Intensive Su	ırvey Form								
Identificatio	n								
Historic Name:	N/A								
Common Name	e: N/A								
Address/Location	on: 128 South Ba	attery Street							
City: Charlestor	า			Coun	ty: Charles	ston			
Vicinity of: Sout	h Battery								
Ownership:	☑ Private☐ Corporate☐ City☐ County	☐ State ☐ Federal ☐ Unknown/Oth	er	Cateo	gory:	⊠ Build ☐ Site ☐ Stru ☐ Obje	cture		
Historical Use:	Single dwelling☐ multi dwelling	☐ commercial ☐ other	Curre	ent Use:	☐ single dwelling ☐ multi dwelling		☐ commercial ☐ other		
SHPO National Eligible Not Eligible Contributes to E Contributes to L Other Designati	isted District	☐ Pot ☐ List ☐ Det	entially Eligible	r Object	ion				
Property De	scription								
Construction Da	ate: 1936		Stories: ☐ 1 ½ Stories			onstrud ☑ Frame	ction Meth	nod:	
Alteration Date:	N/A		☐ 1 /2 Otories ☐ 2 Stories ☐ 2 ½ Stories			Log Steel			
Commercial Fo	rm: N/A		Stories Other:		_	Other:			
Historic Core SI	hape:		Exterior Walls: Weatherboard Beaded Weatherb Shiplap Flushboard Wood Shingle Stucco	oard	☐ Tabby ☐ Brick ☐ Brick Ve ☐ Stone Ve ☐ Cast-Sto	eneer	Asphalt Syntheti Asbesto Pigment Other:	ic siding	
Roof Features Materials: Asp Shape: Hipped			Foundation: Not Visible Brick Pier Brick Pier with Fill Brick		☐ Stuccoed☐ Stone Pi☐ Stone☐ Concrete	ier	· [☐ Slab Construction☐ Basement☐ Raised Basement☐ Other:	
Porch Features Width: N/A Shape: N/A									

Intensive Survey Form

Site No.:

Alterations: Originally a Single-Family Dwelling, the residence has since been converted into a duplex.

Architect(s)/Builder(s): N/A

Historical Information

Historical Information: N/A

Source of Information:

"Charleston County GIS." Charleston County Government. ccgisweb.charlestoncounty.org/website/Charleston/viewer.htm (accessed June 14, 2010).

Photographs

Roll No. Neg. No. View of

Use Grid for Sketching



Attach Photographs Here



Program Management

Recorded by: Wren Farrar Date Recorded: 7/8/10

Statewide Survey of Historic Properties Control Number: **State Historic Preservation Office** Status County Site No. South Carolina Department of Archives and History Quadrangle Name: 8301 Parklane Road Columbia, SC 29223-4905 (803) 896-6100 Tax Number: Intensive Survey Form Identification Historic Name: N/A Common Name: N/A Address/Location: 129 South Battery Street City: Charleston County: Charleston Vicinity of: South Battery Ownership: Category: □ Private ☐ State ■ Building ☐ Corporate ☐ Federal ☐ Site ☐ City ☐ Unknown/Other ☐ Structure ☐ County ☐ Object Historical Use: ⊠ single dwelling commercial Current Use: ☐ commercial multi dwelling ☐ other multi dwelling ☐ other SHPO National Register Determination of Eligibility: ☐ Eligible ☐ Not Eligible ☐ Potentially Eligible Listed ☐ Contributes to Eligible District ☐ Determined Eligible/Owner Objection □ Contributes to Listed District ☐ Removed from NR Other Designation: **Property Description** Construction Date: 1928 Stories: Construction Method: ☐ 1 ½ Stories Alteration Date: N/A Log Steel ☐ 2 Stories 2 ½ Stories Commercial Form: N/A ☐ Stories Other: Other: Historic Core Shape: **Exterior Walls:** ☐ Asphalt roll ☐ Rectangular □Н ☐ Weatherboard ☐ Tabby ☐ Beaded Weatherboard Brick ☐ Octagonal ☐ Synthetic siding Irregular ☐ Shiplap ☐ Brick Veneer ☐ Asbestos shingle Other: ☐ Pigmented Structural Glass ☐ Flushboard Stone Veneer ☐ Wood Shingle Cast-Stone ☐ Other: ☐ Stucco ☐ Marble Roof Features Foundation: ☐ Not Visible ☐ Stuccoed Masonry ☐ Slab Construction Materials: Metal ☐ Brick Pier ☐ Stone Pier ☐ Basement Shape: Hipped

Porch Features Width: N/A Shape: N/A

Significant Architectural Features: An pleasant elliptical motif sets this imposing brick residence apart from others in the area.

☐ Stone

☐ Concrete Block

☐ Raised Basement

Other:

☐ Brick Pier with Fill

Brick

Intensive Survey Form Site No.:

Alterations: N/A

Architect(s)/Builder(s): N/A

Historical Information

Historical Information: N/A

Source of Information:

"Charleston County GIS." Charleston County Government. ccgisweb.charlestoncounty.org/website/Charleston/viewer.htm (accessed June 14, 2010).

Photographs

Roll No. Neg. No. View of

Use Grid for Sketching



Attach Photographs Here



Program Management Recorded by: Wren Farrar

Date Recorded: 7/13/10

State Historic Preservation Office South Carolina Department of Archives and History 8301 Parklane Road

Significant Architectural Features: N/A

Columbia, SC 29223-4905 (803) 896-6100

Status County Site No.

Quadrangle Name:

Control Number:

Tax Number:

Intensive Su	urvey Form								
Identificatio	n								
Historic Name:	N/A								
Common Name	e: N/A								
Address/Locati	on: 130 South B	attery Street							
City: Charleston	n			Coun	ty: Charle	ston			
Vicinity of: Sou	th Battery								
Ownership:	☑ Private☐ Corporate☐ City☐ County	☐ State ☐ Federal ☐ Unknown/Oth	er	Cate	gory:	⊠ Bui □ Site □ Stru □ Obj	e ucture		
Historical Use:		☐ commercial ☐ other		Current Use:		_		☐ commercial ☐ other	
SHPO National Eligible Not Eligible Contributes to E Contributes to L Other Designat	isted District	☐ Pot ☐ List ☐ Det	entially Eligible	er Object	tion				
Property De	escription								
Construction D	ate: 1936		Stories:	Construction Method:					
Alteration Date	: N/A		☐ 1 ½ Stories ☐ 2 Stories		Ī	⊠ Frame	e		
Commercial Fo	orm: N/A		☐ 2 ½ Stories ☐ Stories ☐ Other:			☐ Steel ☐ Other	.		
Historic Core S ☐ Rectangular ☐ Square ☐ L ☐ T ☐ U	hape: H Octagonal Irregular Other:		Exterior Walls: Weatherboard Beaded Weatherb Shiplap Flushboard Wood Shingle Stucco	ooard	☐ Tabby ☐ Brick ☐ Brick Ve ☐ Stone V ☐ Cast-Ste ☐ Marble	'eneer	Asphalt Synthet Asbesto Pigmen Other:	ic siding	
Roof Features Materials: Asp Shape: Gable			Foundation: Not Visible Brick Pier Brick Pier with Fill Brick		☐ Stuccoe ☐ Stone P ☐ Stone ☐ Concret	ier	· [☐ Slab Construction☐ Basement☐ Raised Basement☐ Other:	
Porch Features Width: N/A Shape: N/A	8								

A149

Intensive Survey Form Site No.:

Alterations: N/A

Architect(s)/Builder(s): N/A

Historical Information

Historical Information: N/A

Source of Information:

"Charleston County GIS." Charleston County Government. ccgisweb.charlestoncounty.org/website/Charleston/viewer.htm (accessed June 14, 2010).

Photographs

Roll No. Neg. No. View of

Use Grid for Sketching



Attach Photographs Here



Program Management

Recorded by: Wren Farrar Date Recorded: 7/8/10

Statewide Survey of Historic Properties Control Number: **State Historic Preservation Office** Status County Site No. South Carolina Department of Archives and History Quadrangle Name: 8301 Parklane Road Columbia, SC 29223-4905 (803) 896-6100 Tax Number: Intensive Survey Form Identification Historic Name: N/A Common Name: N/A Address/Location: 131 South Battery Street City: Charleston County: Charleston Vicinity of: South Battery Ownership: Category: □ Private ☐ State ■ Building ☐ Corporate ☐ Federal ☐ Site ☐ Unknown/Other ☐ City ☐ Structure ☐ County ☐ Object Historical Use: ⊠ single dwelling commercial Current Use: ☐ commercial multi dwelling ☐ other multi dwelling ☐ other SHPO National Register Determination of Eligibility: ☐ Eligible ☐ Not Eligible ☐ Potentially Eligible Listed ☐ Contributes to Eligible District ☐ Determined Eligible/Owner Objection □ Contributes to Listed District ☐ Removed from NR Other Designation: **Property Description** Construction Date: 1935 Construction Method: Stories: ☐ 1 ½ Stories Alteration Date: N/A Log Steel ☐ 2 Stories 2 ½ Stories Commercial Form: N/A ☐ Stories Other: ☐ Other: Historic Core Shape: **Exterior Walls:** Rectangular Square L T ☐ Asphalt roll □Н ☐ Weatherboard ☐ Tabby ☐ Beaded Weatherboard Brick ☐ Octagonal ☐ Synthetic siding

Roof Features

Materials: Asphalt shingles

Shape: Gabled

Porch Features Width: N/A Shape: N/A

Significant Architectural Features: N/A

Irregular

Other:

☐ Shiplap

☐ Stucco

☐ Flushboard

Foundation:

☐ Brick Pier

Brick

☐ Brick Pier with Fill

☐ Wood Shingle

Asbestos shingle

☐ Other:

☐ Pigmented Structural Glass

☐ Slab Construction

☐ Raised Basement

☐ Basement

Other:

☐ Brick Veneer

Cast-Stone

☐ Marble

☐ Stone

☐ Stone Pier

☐ Concrete Block

Stone Veneer

☐ Stuccoed Masonry

Intensive Survey Form Site No.:

Alterations: N/A

Architect(s)/Builder(s): N/A

Historical Information

Historical Information: N/A

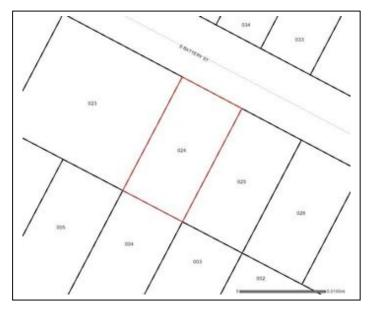
Source of Information:

"Charleston County GIS." Charleston County Government. ccgisweb.charlestoncounty.org/website/Charleston/viewer.htm (accessed June 14, 2010).

Photographs

Roll No. Neg. No. View of

Use Grid for Sketching



Attach Photographs Here



Program Management Recorded by: Wren Farrar

Recorded by: Wren Farra Date Recorded: 7/13/10

Statewide Survey of Historic Properties Control Number: **State Historic Preservation Office** Status County Site No. South Carolina Department of Archives and History Quadrangle Name: 8301 Parklane Road Columbia, SC 29223-4905 (803) 896-6100 Tax Number: Intensive Survey Form Identification Historic Name: N/A Common Name: N/A Address/Location: 132 South Battery Street City: Charleston County: Charleston Vicinity of: South Battery Ownership: Category: □ Private ☐ State ■ Building ☐ Corporate ☐ Federal ☐ Site ☐ City ☐ Unknown/Other ☐ Structure ☐ County ☐ Object Historical Use: ⊠ single dwelling commercial Current Use: ☐ commercial multi dwelling ☐ other multi dwelling ☐ other SHPO National Register Determination of Eligibility: ☐ Eligible ☐ Not Eligible ☐ Potentially Eligible Listed ☐ Contributes to Eligible District ☐ Determined Eligible/Owner Objection □ Contributes to Listed District ☐ Removed from NR Other Designation: **Property Description** Construction Date: 1914 Stories: Construction Method: ☐ 1 ½ Stories Alteration Date: N/A Log Steel □ 2 Stories 2 ½ Stories Commercial Form: N/A ☐ Stories Other: Other: Historic Core Shape: **Exterior Walls:** Rectangular Square L T □Н ☐ Tabby ☐ Asphalt roll Beaded Weatherboard ☐ Octagonal Brick ☐ Synthetic siding ☐ Irregular ☐ Shiplap ☐ Brick Veneer ☐ Asbestos shingle Other: ☐ Pigmented Structural Glass ☐ Flushboard Stone Veneer ☐ Wood Shingle Cast-Stone ☐ Other: ☐ Stucco ☐ Marble Roof Features Foundation: ☐ Stuccoed Masonry ☐ Slab Construction Materials: Metal ☐ Brick Pier ☐ Stone Pier ☐ Basement Shape: Hipped

Porch Features
Width: N/A

Shape: 2-story front porch

Significant Architectural Features: Uncommon among the survey area, this American Foursquare residences features a 2-story south-facing front porch supported by Doric-order columns on the first floor and by Ionic-order columns on the second.

☐ Stone

☐ Concrete Block

☐ Raised Basement

Other:

☐ Brick Pier with Fill

Brick

Intensive Survey Form Site No.:

Alterations: N/A

Architect(s)/Builder(s): N/A

Historical Information

Historical Information: N/A

Source of Information:

"Charleston County GIS." Charleston County Government. ccgisweb.charlestoncounty.org/website/Charleston/viewer.htm (accessed June 14, 2010).

Photographs

Roll No. Neg. No. View of

Use Grid for Sketching



Attach Photographs Here



Program Management Recorded by: Wren Farrar

Date Recorded: 7/8/10

Statewide Survey of Historic Properties Control Number: **State Historic Preservation Office** Status County Site No. South Carolina Department of Archives and History Quadrangle Name: 8301 Parklane Road Columbia, SC 29223-4905 (803) 896-6100 Tax Number: Intensive Survey Form Identification Historic Name: N/A Common Name: N/A Address/Location: 134 South Battery Street City: Charleston County: Charleston Vicinity of: South Battery Ownership: Category: □ Private ☐ State ■ Building ☐ Corporate ☐ Federal ☐ Site ☐ Unknown/Other ☐ City ☐ Structure ☐ County ☐ Object Historical Use: ⊠ single dwelling commercial Current Use: ☐ commercial multi dwelling ☐ other multi dwelling ☐ other SHPO National Register Determination of Eligibility: ☐ Eligible ☐ Not Eligible ☐ Potentially Eligible Listed Contributes to Eligible District ☐ Determined Eligible/Owner Objection ☐ Contributes to Listed District ☐ Removed from NR Other Designation: **Property Description** Construction Date: 1973 Construction Method: Stories: ☐ 1 ½ Stories Alteration Date: N/A Log Steel □ 2 Stories 2 ½ Stories Commercial Form: N/A ☐ Stories Other: ☐ Other: **Exterior Walls:** Historic Core Shape: Rectangular Square L T ☐ Asphalt roll □Н ☐ Weatherboard ☐ Tabby ☐ Beaded Weatherboard Brick ☐ Octagonal ☐ Synthetic siding Irregular ☐ Shiplap ☐ Brick Veneer ☐ Asbestos shingle Other: ☐ Pigmented Structural Glass ☐ Flushboard Stone Veneer ☐ Wood Shingle Cast-Stone ☐ Other: ☐ Stucco ☐ Marble

Shape: Gable-ended

Porch Features

Width: N/A Shape: N/A

Roof Features

Materials: Asphalt shingles

Significant Architectural Features: N/A

☐ Stuccoed Masonry

☐ Stone Pier

☐ Concrete Block

☐ Stone

☐ Slab Construction

☐ Raised Basement

☐ Basement

Other:

Foundation:

☐ Not Visible

☐ Brick Pier

Brick

☐ Brick Pier with Fill

Intensive Survey Form

Alterations: N/A

Architect(s)/Builder(s): N/A

Historical Information

Historical Information: N/A

Source of Information:

"Charleston County GIS." Charleston County Government. ccgisweb.charlestoncounty.org/website/Charleston/viewer.htm (accessed June 14, 2010).

Photographs

Roll No. Neg. No. View of

Use Grid for Sketching



Attach Photographs Here



Program Management Recorded by: Wren Farrar

Recorded by: Wren Fail Date Recorded: 7/8/10

Statewide Survey of Historic Properties Control Number: **State Historic Preservation Office** Status County Site No. South Carolina Department of Archives and History Quadrangle Name: 8301 Parklane Road Columbia, SC 29223-4905 (803) 896-6100 Tax Number: Intensive Survey Form Identification Historic Name: N/A Common Name: N/A Address/Location: 135 South Battery Street City: Charleston County: Charleston Vicinity of: South Battery Ownership: Category: □ Private ☐ State ■ Building ☐ Corporate ☐ Federal ☐ Site ☐ City ☐ Unknown/Other ☐ Structure ☐ County ☐ Object Historical Use: ⊠ single dwelling commercial Current Use: ☐ commercial multi dwelling ☐ other multi dwelling ☐ other SHPO National Register Determination of Eligibility: ☐ Eligible ☐ Not Eligible ☐ Potentially Eligible Listed ☐ Contributes to Eligible District ☐ Determined Eligible/Owner Objection □ Contributes to Listed District ☐ Removed from NR Other Designation: **Property Description** Construction Date: 1937 Stories: Construction Method: ☐ 1 ½ Stories Alteration Date: N/A Log Steel ☐ 2 Stories 2 ½ Stories Commercial Form: N/A ☐ Stories Other: Other: Historic Core Shape: **Exterior Walls:** ☐ Rectangular □н ☐ Weatherboard ☐ Tabby ☐ Asphalt roll Square L ☐ Beaded Weatherboard Brick ☐ Octagonal ☐ Synthetic siding ☐ Irregular ☐ Shiplap ☐ Brick Veneer ☐ Asbestos shingle Other: ☐ Pigmented Structural Glass ☐ Flushboard Stone Veneer ☐ Wood Shingle Cast-Stone ☐ Other: ☐ Stucco ☐ Marble Roof Features Foundation: ☐ Not Visible ☐ Stuccoed Masonry ☐ Slab Construction Materials: Slate crowned with ridge tile

Porch Features Width: N/A Shape: N/A

Shape: Gable-ended; cross-gabled

Significant Architectural Features: The residence features an irregular plan that conforms gracefully to the large lot on which it is sited. The facades are adorned with brick ornamentation above the windows and running alongside the eaves of the gable.

☐ Stone Pier

☐ Concrete Block

☐ Stone

☐ Basement

Other:

☐ Raised Basement

☐ Brick Pier

Brick

☐ Brick Pier with Fill

Intensive Survey Form Site No.:

Alterations: N/A

Architect(s)/Builder(s): N/A

Historical Information

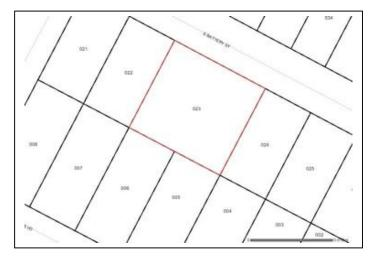
Historical Information: N/A

Source of Information:

"Charleston County GIS." Charleston County Government. ccgisweb.charlestoncounty.org/website/Charleston/viewer.htm (accessed June 14, 2010).

PhotographsRoll No. Neg. No. View of

Use Grid for Sketching



Attach Photographs Here



Program Management Recorded by: Wren Farrar

Date Recorded: 7/13/10

State Historic Preservation Office South Carolina Department of Archives and History 8301 Parklane Road

Columbia, SC 29223-4905 (803) 896-6100 Tax Number:

Control Number:

Quadrangle Name:

Status County Site No.

Intensive Survey Form

ilitelisive st	iivey roiiii									
Identificatio	n									
Historic Name:	N/A									
Common Name	e: N/A									
Address/Location	on: 136 South B	attery Street								
City: Charlestor	n			Coun	ty: Charles	ton				
Vicinity of: Sout	th Battery									
Ownership:	☑ Private☐ Corporate☐ City☐ County	☐ State ☐ Federal ☐ Unknown/Oth	er	Category:		☑ Building☐ Site☐ Structure☐ Object				
Historical Use:	Single dwelling □ multi dwelling	☐ commercial ☐ other		Current Use:			le dwelling ti dwelling	☐ commercial ☐ other		
☐ Eligible ☐ Not Eligible ☐ Contributes to E ☑ Contributes to L Other Designat	isted District	☐ Pot ☐ List ☐ Det	entially Eligible	r Object	ion					
Property De Construction Da	•		Stories:		Co	netru	ction Met	hod:		
Alteration Date:			1 ½ Stories		Construction Method: ☐ Frame					
Commercial Fo			☐ 2 ½ Stories ☐ Stories ☐ Other:	Stories			☐ Log ☐ Steel ☐ Other:			
Historic Core S ☐ Rectangular ☑ Square ☐ L ☐ T ☐ U	hape:		Exterior Walls: Weatherboard Beaded Weatherb Shiplap Flushboard Wood Shingle Stucco	oard	☐ Tabby ☐ Brick ☐ Brick Ver ☐ Stone Ve ☐ Cast-Stoi ☐ Marble	eneer	☐ Asphalt ☐ Synthet ☐ Asbesto ☐ Pigmen ☐ Other:	ic siding		
Roof Features Materials: Asp Shape: Side-g			Foundation: ☐ Not Visible ☐ Brick Pier ☐ Brick Pier with Fill ☑ Brick		Stuccoed Stone Pie	er	, [☐ Slab Construction☐ Basement☐ Raised Basement☐ Other:		
Porch Features Width: N/A Shape: N/A										

Significant Architectural Features: N/A

Intensive Survey Form

Alterations: N/A

Architect(s)/Builder(s): N/A

Historical Information

Historical Information: N/A

Source of Information:

"Charleston County GIS." Charleston County Government. ccgisweb.charlestoncounty.org/website/Charleston/viewer.htm (accessed June 14, 2010).

Photographs

Roll No. Neg. No. View of

Use Grid for Sketching



Attach Photographs Here



Program Management Recorded by: Wren Farrar

Recorded by: Wren Farra Date Recorded: 7/8/10

State Historic Preservation Office South Carolina Department of Archives and History 8301 Parklane Road (803) 896-6100 Columbia, SC 29223-4905

Quadrangle Name:

Status County Site No.

Control Number:

Tax Number:

Significant Architectural Features: N/A

intensive Su	ırvey ⊢orm								
Identificatio	n								
Historic Name:	N/A								
Common Name	e: N/A								
Address/Location	on: 138 South Ba	attery Street							
City: Charlestor	า			Count	ty: Charles	ton			
Vicinity of: Sout	th Battery								
Ownership:	☑ Private☐ Corporate☐ City☐ County	☐ State ☐ Federal ☐ Unknown/Oth	er	Categ	•	⊠ Build □ Site □ Stru □ Obje	cture		
Historical Use:	Single dwelling □ multi dwelling	☐ commercial ☐ other				☐ single dwelling ☐ commercial ☐ multi dwelling ☐ other			
SHPO National Eligible Not Eligible Contributes to E Contributes to L Other Designati	isted District	☐ Pote☐ List☐ Det	entially Eligible	r Objecti	ion				
Property De	scription								
Construction Da	ate: 1936		Stories:				ction Meth	nod:	
Alteration Date:	: N/A		☐ 1 ½ Stories ☐ 2 Stories	⊠ Frame □ Log			•		
Commercial Fo	rm: N/A		☐ 2 ½ Stories ☐ Stories ☐ Other:			Steel Other:			
Historic Core S ⊠ Rectangular □ Square □ L □ T □ U	hape:		Exterior Walls: Weatherboard Beaded Weatherbo Shiplap Flushboard Wood Shingle Stucco	oard	☐ Tabby ☐ Brick ☐ Brick Ven ☐ Stone Ve ☐ Cast-Stor ☐ Marble	neer	Asphalt Synthet Asbesto Pigmen Other:	ic siding	
Roof Features Materials: Met Shape: Hipped			Foundation: ⊠ Not Visible □ Brick Pier □ Brick Pier with Fill □ Brick		☐ Stuccoed ☐ Stone Pie ☐ Stone ☐ Concrete	er	, [☐ Slab Construction☐ Basement☐ Raised Basement☐ Other:	
Porch Features Width: N/A Shape: N/A	•								

Intensive Survey Form

Site No.:

Alterations: Built as a Single Family Residence in 1936, this house has since been converted into a duplex.

Architect(s)/Builder(s): N/A

Historical Information

Historical Information: N/A

Source of Information:

"Charleston County GIS." Charleston County Government.

ccgisweb.charlestoncounty.org/website/Charleston/viewer.htm (accessed June 14, 2010).

Photographs

Roll No. Neg. No. View of

Use Grid for Sketching



Attach Photographs Here



Program Management Recorded by: Wren Farrar

Date Recorded: 7/8/10

Statewide Survey of Historic Properties Control Number: **State Historic Preservation Office** Status County Site No. South Carolina Department of Archives and History Quadrangle Name: 8301 Parklane Road Columbia, SC 29223-4905 (803) 896-6100 Tax Number: Intensive Survey Form Identification Historic Name: N/A Common Name: N/A Address/Location: 139 South Battery Street City: Charleston County: Charleston Vicinity of: South Battery Ownership: Category: □ Private ☐ State ■ Building ☐ Corporate ☐ Federal ☐ Site ☐ City ☐ Unknown/Other ☐ Structure ☐ County ☐ Object Historical Use: ⊠ single dwelling commercial Current Use: ☐ commercial multi dwelling ☐ other multi dwelling □ other SHPO National Register Determination of Eligibility: ☐ Eligible ☐ Not Eligible ☐ Potentially Eligible Listed ☐ Contributes to Eligible District ☐ Determined Eligible/Owner Objection □ Contributes to Listed District ☐ Removed from NR Other Designation: **Property Description** Construction Date: 1937 Stories: Construction Method: ☐ 1 ½ Stories Alteration Date: N/A Log Steel ☐ 2 Stories 2 ½ Stories Commercial Form: N/A ☐ Stories Other: Other: Historic Core Shape: **Exterior Walls:** ☐ Rectangular☐ Square☐ L ☐ Asphalt roll □Н ☐ Weatherboard ☐ Tabby ☐ Beaded Weatherboard Brick ☐ Octagonal ☐ Synthetic siding Irregular ☐ Shiplap ☐ Brick Veneer ☐ Asbestos shingle Other: ☐ Pigmented Structural Glass ☐ Flushboard Stone Veneer ☐ Wood Shingle Cast-Stone ☐ Other: ☐ Stucco ☐ Marble

Porch Features Width: N/A

Roof Features

Shape: 1-story side piazza

Materials: Asphalt shingles

Shape: Gable-ended

Significant Architectural Features: Front elevation features Palladian motif windows.

Foundation:

⊠ Not Visible

☐ Brick Pier

Brick

☐ Brick Pier with Fill

☐ Stuccoed Masonry

☐ Concrete Block

☐ Stone Pier

☐ Stone

☐ Slab Construction

☐ Raised Basement

☐ Basement

Other:

Intensive Survey Form Site No.:

Alterations: N/A

Architect(s)/Builder(s): N/A

Historical Information

Historical Information: N/A

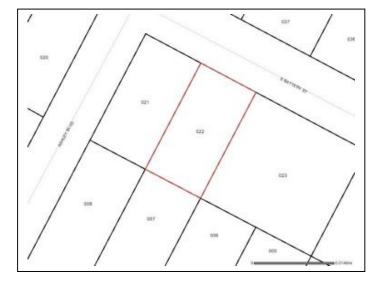
Source of Information:

"Charleston County GIS." Charleston County Government. ccgisweb.charlestoncounty.org/website/Charleston/viewer.htm (accessed June 14, 2010).

Photographs

Roll No. Neg. No. View of

Use Grid for Sketching



Attach Photographs Here



Program Management Recorded by: Wren Farrar

Date Recorded: 7/13/10

Statewide Survey of Historic Properties

State Historic Preservation Office South Carolina Department of Archives and History 8301 Parklane Road Columbia, SC 29223-4905 (803) 896-6100

23-4905 (803) 896-6100 Tax Number:

Control Number:

Quadrangle Name:

Status County Site No.

Intensive Survey Form

Significant Architectural Features: N/A

intensive Su	irvey Form								
Identificatio	n								
Historic Name:	N/A								
Common Name	e: N/A								
Address/Location	on: 140 South B	attery Street							
City: Charlestor	า			Coun	ty: Charles	ton			
Vicinity of: Sout	h Battery								
Ownership:	☑ Private☐ Corporate☐ City☐ County	☐ State ☐ Federal ☐ Unknown/Oth	er	Categ	gory:	⊠ Build □ Site □ Strud □ Obje	cture		
Historical Use:	Single dwelling multi dwelling mul	☐ commercial ☐ other		Curre	nt Use:		e dwelling dwelling	☐ commercial ☐ other	
SHPO National Eligible Not Eligible Contributes to E Contributes to L Other Designati	isted District	☐ Pot ☐ List ☐ Det	entially Eligible	r Object	ion				
Property De	scription								
Construction Da	ate: 1937		Stories:		Co	onstruc	tion Meth	nod:	
Alteration Date:	N/A		☐ 1 ½ Stories ☐ 2 Stories	⊠ Frame □ Log					
Commercial Fo	rm: N/A		☐ 2 ½ Stories ☐ Stories ☐ Other:		☐ Steel ☐ Other:				
Historic Core Sl ☐ Rectangular ☑ Square ☐ L ☐ T ☐ U	hape: ☐ H ☐ Octagonal ☐ Irregular ☐ Other:		Exterior Walls: Weatherboard Beaded Weatherb Shiplap Flushboard Wood Shingle Stucco	oard	☐ Tabby ☐ Brick ☐ Brick Vei ☐ Stone Vei ☐ Cast-Sto ☐ Marble	neer eneer	☐ Asphalt ☐ Syntheti ☐ Asbesto ☐ Pigmenti ☐ Other:	ic siding	
Roof Features Materials: Asp Shape: Hipped			Foundation: ⊠ Not Visible □ Brick Pier □ Brick Pier with Fill □ Brick		☐ Stuccoed ☐ Stone Pid ☐ Stone ☐ Concrete	er	· [Slab Construction Basement Raised Basement Other:	
Porch Features Width: N/A Shape: 2-story	/ central pavilion	ı front porch							

Intensive Survey Form

Site No.:

Alterations: Originally a Single-family residence, this house has since been converted into a duplex.

Architect(s)/Builder(s): N/A

Historical Information

Historical Information: N/A

Source of Information:

"Charleston County GIS." Charleston County Government. ccgisweb.charlestoncounty.org/website/Charleston/viewer.htm (accessed June 14, 2010).

Photographs

Roll No. Neg. No. View of

Use Grid for Sketching



Attach Photographs Here



Program Management Recorded by: Wren Farrar

Date Recorded: 7/8/10

Statewide Survey of Historic Properties Control Number: / / **State Historic Preservation Office** Status County Site No.

South Carolina Department of Archives and History 8301 Parklane Road

Columbia, SC 29223-4905 (803) 896-6100

Quadrang	le I	Name	: :

Tax Number:

oolullibla, oo	23223-4303	(003) 030-010	,,			ι αλ ινι	umber.	
Intensive Su	urvey Form							
Identificatio	n							
Historic Name:	N/A							
Common Name	e: N/A							
Address/Locati	on: 141 South B	attery Street						
City: Charlesto	n			Coun	ty: Charle	ston		
Vicinity of: Sou	th Battery							
Ownership:	☑ Private☐ Corporate☐ City☐ County	☐ State ☐ Federal ☐ Unknown/Oth	er	Categ	gory:	☑ Building☐ Site☐ Structure☐ Object		
Historical Use:	⊠ single dwelling □ multi dwelling □	☐ commercial ☐ other		Curre	nt Use:	Single dwellin multi dwelling		
SHPO National Eligible Not Eligible Contributes to E Contributes to L Other Designat	isted District	☐ Pot ☐ List ☐ Det	entially Eligible	er Object	ion			
Property De	escription							
Construction D	ate: 1935		Stories: ☐ 1 ½ Stories			onstruction Me ☑ Frame	ethod:	
Alteration Date	: N/A		☐ 2 Stories ☐ 2 Stories			Log Steel		
Commercial Fo	orm: N/A		Stories Other:					
Historic Core S ☐ Rectangular ☑ Square ☐ L ☐ T ☐ U	hape: H Octagonal Irregular Other:		Exterior Walls: Weatherboard Beaded Weatherb Shiplap Flushboard Wood Shingle Stucco	ooard	☐ Tabby ☐ Brick ☐ Brick Ve ☐ Stone V ☐ Cast-Sto	eneer	etic siding stos shingle ented Structural Glass	
Roof Features Materials: Asp Shape: Hippe	-		Foundation: Not Visible Brick Pier Brick Pier with Fill Brick		☐ Stuccoe ☐ Stone P ☐ Stone ☐ Concret	ier	☐ Slab Construction ☐ Basement ☐ Raised Basement ☐ Other:	
Porch Features Width: N/A Shape: 2-stor	s y piazza on west	elevation						

Significant Architectural Features: N/A

Intensive Survey Form

Alterations: N/A

Architect(s)/Builder(s): N/A

Historical Information

Historical Information: N/A

Source of Information:

"Charleston County GIS." Charleston County Government. ccgisweb.charlestoncounty.org/website/Charleston/viewer.htm (accessed June 14, 2010).

Photographs

Roll No. Neg. No. View of

Use Grid for Sketching



Attach Photographs Here



Program Management Recorded by: Wren Farrar

Recorded by: Wren Farr Date Recorded: 7/13/10

Statewide Survey of Historic Properties Control Number: **State Historic Preservation Office** Status County Site No. South Carolina Department of Archives and History Quadrangle Name: 8301 Parklane Road Columbia, SC 29223-4905 (803) 896-6100 Tax Number: Intensive Survey Form Identification Historic Name: N/A Common Name: N/A Address/Location: 143 South Battery Street City: Charleston County: Charleston Vicinity of: South Battery

	☐ County			☐ Object		
Historical Use:	Single dwelling □ multi dwelling	☐ commercial ☐ other	Current Use:	⊠ single dwelling □ multi dwelling □	☐ commercial ☐ other	
SHPO National	Register Detern	nination of Eligibility:				
☐ Eligible		☐ Potentially Eligil	ole			
☐ Not Eligible		☐ Listed				
☐ Contributes to F	ligible District	☐ Determined Flig	ible/Owner Objection			

Category:

■ Building

☐ Structure

Other:

☐ Concrete Block

☐ Site

☐ Contributes to Eligible District ☐ Determined Eligible/Owner Objection ☐ Removed from NR

Other Designation:

☐ State

☐ Federal

☐ Unknown/Other

Property Description

Ownership:

□ Private

☐ City

☐ Corporate

Construction Date: 1925 Stories: Construction Method: ☐ 1 ½ Stories Alteration Date: N/A Log
Steel ☐ 2 Stories 2 ½ Stories Commercial Form: N/A ☐ Stories Other: ☐ Other: **Exterior Walls:** Historic Core Shape: Rectangular
Square
L
T ☐ Asphalt roll □Н ☐ Weatherboard ☐ Tabby ☐ Beaded Weatherboard Brick ☐ Synthetic siding ☐ Octagonal Irregular Asbestos shingle ☐ Shiplap ☐ Brick Veneer Other: ☐ Pigmented Structural Glass ☐ Flushboard Stone Veneer ☐ Wood Shingle ☐ Cast-Stone ☐ Other: Stucco ☐ Marble Roof Features Foundation: ☐ Not Visible ☐ Stuccoed Masonry ☐ Slab Construction Materials: Tile ☐ Brick Pier ☐ Stone Pier ☐ Basement Shape: Hipped ☐ Brick Pier with Fill Raised Basement ☐ Stone

Brick

Porch Features

Width: Full-length of front elevation Shape: 1st-story front porch

Significant Architectural Features: American Foursquare residence

Intensive Survey Form Site No.:

Alterations: N/A

Architect(s)/Builder(s): N/A

Historical Information

Historical Information: N/A

Source of Information:

"Charleston County GIS." Charleston County Government. ccgisweb.charlestoncounty.org/website/Charleston/viewer.htm (accessed June 14, 2010).

Photographs

Roll No. Neg. No. View of

Use Grid for Sketching



Attach Photographs Here



Program Management

Recorded by: Wren Farrar

Date Recorded: 7/13/10

Statewide Survey of Historic Properties

State Historic Preservation Office South Carolina Department of Archives and History 8301 Parklane Road

Columbia, SC 29223-4905 (803) 896-6100

Significant Architectural Features: N/A

Status County Site No.

Quadrangle Name:

Tax Number:

Control Number:

Intensive Su	rvey Form								
Identificatio	n								
Historic Name: I	N/A								
Common Name	: N/A								
Address/Locatio	on: 144 South B	attery Street							
City: Charleston	1		Coun	ty: Charles	ston				
Vicinity of: Sout	h Battery								
Ownership:	□ Private □ Corporate □ City □ County	☐ State ☐ Federal ☐ Unknown/Oth	er	Categ	gory:	⊠ Buil □ Site □ Stru □ Obj	e ucture		
Historical Use:	☐ single dwelling ☐ multi dwelling	☐ commercial ☐ other		Curre	nt Use:		gle dwelling ti dwelling	☐ commercial ☐ other	
☐ Eligible ☑ Not Eligible ☐ Contributes to E ☐ Contributes to Li Other Designati	sted District on:	☐ Pot ☐ List ☐ Det	entially Eligible	r Object	ion				
Property Des	scription								
Construction Da			Stories: ☐ 1 ½ Stories	Construction Method: ☐ Frame ☐ Log ☐ Steel ☐ Other:				nod:	
Alteration Date: Commercial For									
Historic Core Sł ⊠ Rectangular □ Square □ L □ T □ U	nape:		Exterior Walls: Weatherboard Beaded Weatherboard Shiplap Flushboard Wood Shingle Stucco	oard	☐ Tabby ☐ Brick ☐ Brick Vei ☐ Stone Vei ☐ Cast-Stoi ☐ Marble	eneer	☐ Asphalt☐ Syntheti☐ Asbesto☐ Pigment☐ Other:	c siding	
Roof Features Materials: Aspl Shape: Hipped			Foundation: ☑ Not Visible ☐ Brick Pier ☐ Brick Pier with Fill ☐ Brick		☐ Stuccoed ☐ Stone Pi ☐ Stone ☐ Concrete	er	, [Slab Construction Basement Raised Basement Other:	
Porch Features Width: Full-len Shape: 1st-floo	gth of west elev or back porch	ation							

Intensive Survey Form

Alterations: N/A

Architect(s)/Builder(s): N/A

Historical InformationHistorical Information: N/A

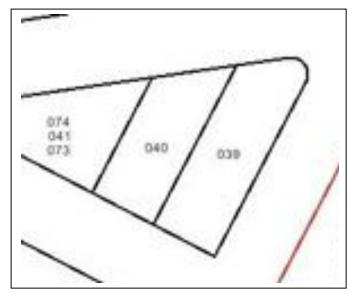
Source of Information:

"Charleston County GIS." Charleston County Government. ccgisweb.charlestoncounty.org/website/Charleston/viewer.htm (accessed June 14, 2010).

Photographs

Roll No. Neg. No. View of

Use Grid for Sketching



Program ManagementRecorded by: Wren Farrar
Date Recorded: 7/14/10

Attach Photographs Here



Statewide Survey of Historic Properties

State Historic Preservation Office South Carolina Department of Archives and History 8301 Parklane Road Columbia, SC 29223-4905 (803) 896-6100

☐ Contributes to Eligible District

☐ Contributes to Listed District

Other Designation:

Width: N/A Shape: N/A Quadrangle Name:

Control Number:

Status County Site No.

Tax Number: Intensive Survey Form Identification Historic Name: N/A Common Name: N/A Address/Location: 145 South Battery Street County: Charleston City: Charleston Vicinity of: South Battery ☑ Private Ownership: ☐ State Category: □ Building ☐ Corporate ☐ Federal ☐ Site ☐ Unknown/Other ☐ Structure ☐ City ☐ County ☐ Object Historical Use: ⊠ single dwelling Current Use: ☐ commercial ☐ commercial other multi dwelling multi dwelling □ other SHPO National Register Determination of Eligibility: ☐ Eligible ☐ Not Eligible ☐ Potentially Eligible

Property Description									
Construction Date: 1927	Stories:	Construction Method:							
Alteration Date: N/A	☐ 1 ½ Stories ☐ 2 Stories	⊠ Frame □ Log							
Commercial Form: N/A	☑ 2 ½ Stories☐ Stories☐ Other:	☐ Steel ☐ Other:							
Historic Core Shape: Rectangular	Exterior Walls: Weatherboard Beaded Weatherboard Shiplap Flushboard Wood Shingle Stucco	□ Tabby □ Asphalt roll □ Brick □ Synthetic siding □ Brick Veneer □ Asbestos shingle □ Stone Veneer □ Pigmented Structural Glass □ Cast-Stone □ Other: □ Marble							
Roof Features Materials: Slate Shape: Side-gabled	Foundation: Not Visible Brick Pier Brick Pier with Fill Brick	□ Stuccoed Masonry □ Slab Construction □ Stone Pier □ Basement □ Stone □ Raised Basement □ Concrete Block □ Other:							
Porch Features									

☐ Determined Eligible/Owner Objection

Listed

☐ Removed from NR

Significant Architectural Features: The front entryway features a broken pediment and urn above the Federal style door. The cornice is adorned with modillions and the windows are crowned by a solider course and keystone decorative element.

Intensive Survey Form Site No.:

Alterations: N/A

Architect(s)/Builder(s): N/A

Historical Information

Historical Information: N/A

Source of Information:

"Charleston County GIS." Charleston County Government.

ccgisweb.charlestoncounty.org/website/Charleston/viewer.htm (accessed June 14, 2010).

Photographs

Roll No. Neg. No. View of

Use Grid for Sketching



Attach Photographs Here



Program Management Recorded by: Wren Farrar

Statewide Survey of Historic Properties

State Historic Preservation Office South Carolina Department of Archives and History 8301 Parklane Road

Columbia, SC 29223-4905 (803) 896-6100

Status County Site No.

Quadrangle Name:

Control Number:

Tax Number:

Intensive Su	urvey Form								
Identificatio	n								
Common Name	e: N/A								
Address/Locati	on: 146 South B	attery Street							
City: Charlesto	n			Coun	ty: Charles	ston			
Vicinity of: South Battery									
Ownership:	☑ Private☐ Corporate☐ City☐ County	☐ State ☐ Federal ☐ Unknown/Other		Cateo	[☑ Building☐ Site☐ Structure☐ Object		
Historical Use:	⊠ single dwelling □ multi dwelling □	☐ commercial ☐ other		Curre			gle dwelling Iti dwelling	☐ commercial ☐ other	
SHPO National Eligible Not Eligible Contributes to E Contributes to L Other Designat	Listed District	☐ Pot ☐ List ☐ Det	entially Eligible	r Object	ion				
Property De	escription								
Construction D	ate: 1928		Stories: ☐ 1 ½ Stories		_		ction Meth	nod:	
Alteration Date	: N/A		2 Stories		⊠ Frame □ Log □ Steel □ Other:				
Commercial Fo	orm: N/A		☐ 2 ½ Stories ☐ Stories ☐ Other:						
Historic Core S ☐ Rectangular ☐ Square ☐ L ☐ T ☐ U	shape: ☐ H ☐ Octagonal ☐ Irregular ☐ Other:		Exterior Walls: Weatherboard Beaded Weatherb Shiplap Flushboard Wood Shingle Stucco	oard	□ Tabby □ Asphalt roll □ Brick □ Synthetic siding □ Brick Veneer □ Asbestos shingle □ Stone Veneer □ Pigmented Structu □ Cast-Stone □ Other:		ic siding os shingle		
Roof Features Materials: Asp Shape: Gable			Foundation: Not Visible Brick Pier Brick Pier with Fill Brick		☐ Stuccoed☐ Stone Pi☐ Stone☐ Concrete	ier	· [☐ Slab Construction☐ Basement☐ Raised Basement☐ Other:	
Porch Features Width: N/A Shape: N/A	5								

Significant Architectural Features: N/A

Intensive Survey Form

Site No.:

Alterations: Constructed as a Single-family residence, this property has since been converted into a duplex.

Architect(s)/Builder(s): N/A

Historical Information

Historical Information: N/A

Source of Information:

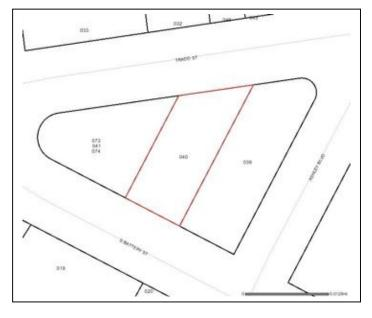
"Charleston County GIS." Charleston County Government.

ccgisweb.charlestoncounty.org/website/Charleston/viewer.htm (accessed June 14, 2010).

Photographs

Roll No. Neg. No. View of

Use Grid for Sketching



Attach Photographs Here



Program Management Recorded by: Wren Farrar

Date Recorded: 7/14/10

Statewide Survey of Historic Properties

State Historic Preservation Office South Carolina Department of Archives and History 8301 Parklane Road

Columbia, SC 29223-4905 (803) 896-6100

Significant Architectural Features: N/A

Status County Site No.

Quadrangle Name:

Control Number:

Tax Number:

Intensive Su	ırvey Form								
Identificatio	n								
Historic Name:	N/A								
Common Name	e: N/A								
Address/Location	on: 148/150 Sou	th Battery Stre	et						
City: Charlestor		Coun	ty: Charle:	ston					
Vicinity of: Sout	th Battery								
Ownership:	☑ Private☐ Corporate☐ City☐ County	☐ State ☐ Federal ☐ Unknown/Oth	er	Cate	gory:	⊠ Buil □ Site □ Stru □ Obj	e ucture		
Historical Use:	Single dwelling □ multi dwelling	☐ commercial ☐ other		Curre	ent Use:		gle dwelling ti dwelling	☐ commercial ☐ other	
SHPO National ☐ Eligible ☐ Not Eligible ☐ Contributes to E ☑ Contributes to L Other Designat	isted District	☐ Pote☐ List	entially Eligible	er Object	ion				
Property De	scription								
Construction Da	ate: 1935		Stories:	Construction Method: ☑ Frame					
Alteration Date:	: N/A		2 Stories			Log Steel	5		
Commercial Fo	rm: N/A		☐ 2 ½ Stories ☐ Stories ☐ Other:] Other	:		
Historic Core S ☐ Rectangular ☑ Square ☐ L ☐ T ☐ U	hape:		Exterior Walls: Weatherboard Beaded Weatherb Shiplap Flushboard Wood Shingle Stucco	oard	☐ Tabby ☐ Brick ☐ Brick Ve ☐ Stone V ☐ Cast-Sto	eneer	Asphalt Synthet Asbesto Pigmen Other:	ic siding	
Roof Features Materials: Gre Shape: Hipped			Foundation: Not Visible Brick Pier Brick Pier with Fill Brick		☐ Stuccoe ☐ Stone P ☐ Stone ☐ Concrete	ier	· [☐ Slab Construction☐ Basement☐ Raised Basement☐ Other:	
Porch Features Width: N/A Shape: N/A	•								

Intensive Survey Form

Site No.:

Alterations: Originally a single-family residence, this property has since been converted into a duplex.

Architect(s)/Builder(s): N/A

Historical Information

Historical Information: N/A

Source of Information:

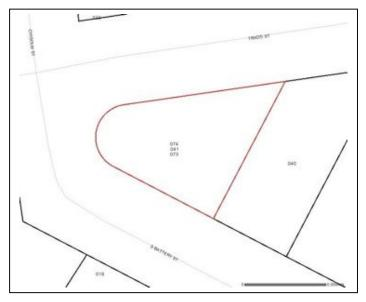
"Charleston County GIS." Charleston County Government.

ccgisweb.charlestoncounty.org/website/Charleston/viewer.htm (accessed June 14, 2010).

Photographs

Roll No. Neg. No. View of

Use Grid for Sketching



Attach Photographs Here



Program Management

Recorded by: Wren Farrar Date Recorded: 7/14/10

Statewide Survey of Historic Properties Control Number: **State Historic Preservation Office** Status County Site No. **South Carolina Department of Archives and History** Quadrangle Name: 8301 Parklane Road Columbia, SC 29223-4905 (803) 896-6100 Tax Number:

Intensive Su	urvey Form								
Identificatio	n								
Historic Name:	N/A								
Common Name	e: N/A								
Address/Locati	on: 149 South Ba	attery Street							
City: Charleston	n			Coun	ty: Charles	ston			
Vicinity of: Sou	th Battery								
Ownership:	☑ Private☐ Corporate☐ City☐ County	☐ State ☐ Federal ☐ Unknown/Oth	er	Categ	jory:	⊠ Buil □ Site □ Stru □ Obj	e ucture		
Historical Use:	Single dwelling multi dwelling	☐ commercial ☐ other	rcial Curre		nt Use:	⊠ single dwelling □ multi dwelling □		☐ commercial ☐ other	
SHPO National Eligible Not Eligible Contributes to E Contributes to L Other Designat	isted District	☐ Pot ☐ List ☐ Det	entially Eligible	r Objecti	ion				
Construction D	•		Stories:		C	onetru	ction Meth	and:	
Alteration Date			1 ½ Stories			Frame		iou.	
Commercial Fo			☐ 2 Stories ☐ 2 ½ Stories ☐ Stories ☐ Other:		☐ Log ☐ Steel ☐ Other:				
Historic Core S ☐ Rectangular ☑ Square ☐ L ☐ T ☐ U	hape: H Octagonal Irregular Other:		Exterior Walls: Weatherboard Beaded Weatherb Shiplap Flushboard Wood Shingle Stucco	oard	☐ Tabby ☐ Brick ☐ Brick Ve ☐ Stone Ve ☐ Cast-Sto	eneer	☐ Asphalt ☐ Synthet ☐ Asbesto ☐ Pigmen ☐ Other:	ic siding	
Roof Features Materials: Sla Shape: Side-g	te crowned in rid gabled	ge tile	Foundation: Not Visible Brick Pier Brick Pier with Fill Brick		☐ Stuccoed☐ Stone Pi☐ Stone☐ Concrete	er	, [☐ Slab Construction☐ Basement☐ Raised Basement☐ Other:	
Porch Features Width: N/A Shape: N/A	3								

Significant Architectural Features: N/A

Intensive Survey Form Site No.:

Alterations: N/A

Architect(s)/Builder(s): N/A

Historical Information

Historical Information: N/A

Source of Information:

"Charleston County GIS." Charleston County Government. ccgisweb.charlestoncounty.org/website/Charleston/viewer.htm (accessed June 14, 2010).

Photographs

Roll No. Neg. No. View of

Use Grid for Sketching



Attach Photographs Here



Program Management Recorded by: Wren Farrar

Recorded by: Wren Farra Date Recorded: 7/13/10

Statewide Survey of Historic Properties Control Number:

State Historic Preservation Office South Carolina Department of Archives and History 8301 Parklane Road

Columbia, SC 29223-4905 (803) 896-6100

Status County Site No.

Quadrangle Name:

Tax Number:

Intensive S	Survey Form							
Identification	on							
Historic Name	: N/A							
Common Nam	ne: N/A							
Address/Locat	tion: 195 Tradd S	treet						
City: Charlesto	Coun	ty: Charles	ston					
Vicinity of: Sou	uth Battery							
Ownership:	☑ Private☐ Corporate☐ City☐ County	☐ State ☐ Federal ☐ Unknown/Oth	er	Cate	gory:	⊠ Bui □ Site □ Stru □ Obj	e ucture	
Historical Use	: ⊠ single dwelling ☐ multi dwelling	☐ commercial ☐ other	rcial Current Use:				gle dwelling Iti dwelling	☐ commercial ☐ other
☐ Eligible ☐ Not Eligible ☐ Contributes to ☐ Contributes to ☐ Other Designa	Listed District	☐ Pot ☐ List ☐ Det	entially Eligible	r Object	iion			
Construction [•		Stories:	Construction Method: ☑ Frame ☐ Log				
Alteration Date			☐ 1 ½ Stories ☐ 2 Stories					
Commercial F	orm: N/A		2 ½ Stories Stories Other:					
Historic Core S ☐ Rectangular ☐ Square ☐ I ☐ T ☐ U	Shape: H Octagonal Irregular Other:		Exterior Walls: Weatherboard Beaded Weatherb Shiplap Flushboard Wood Shingle Stucco	oard	☐ Tabby ☐ Brick ☐ Brick Ve ☐ Stone Ve ☐ Cast-Sto	eneer	☐ Asphalt ☐ Synthet ☐ Asbesto ☐ Pigmen ☐ Other:	ic siding
Roof Features Materials: As Shape: Hippe	phalt Shingles		Foundation: Not Visible Brick Pier Brick Pier with Fill Brick		☐ Stuccoe ☐ Stone Pi ☐ Stone ☐ Concrete	ier	, [☐ Slab Construction☐ Basement☐ Raised Basement☐ Other:
Porch Feature Width: N/A Shape: Side	es porch located on	NE elevation						

Significant Architectural Features: N/A

South Carolina Statewide Survey of Historic Properties Intensive Survey Form

Site No.:

Alterations: Converted from a Single Family Residences into a Duplex.

Architect(s)/Builder(s): N/A

Historical Information

Historical Information: N/A

Source of Information:

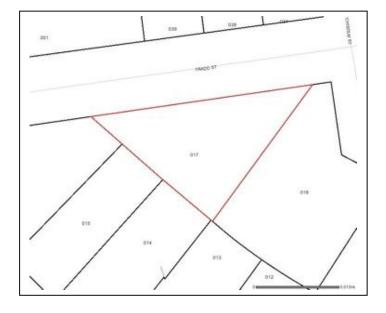
"Charleston County GIS." Charleston County Government.

ccgisweb.charlestoncounty.org/website/Charleston/viewer.htm (accessed June 14, 2010).

Photographs

Roll No. Neg. No. View of

Use Grid for Sketching



Attach Photographs Here



Program Management Recorded by: Wren Farrar

Date Recorded: 7.15.10

APPENDIX B

The Yearbooks

The following is a collection of excerpts from various editions of the Charleston City Yearbooks. These excerpts include tables and diagrams pertaining to the 'Boulevard' reclamation project and the subsequent development and improvement of the area. They are meant to provide additional and more detailed information in order to enhance the reader's comprehension of the development of the 'Boulevard' area.

Year; Page Number

1909; 141

The following was expended on West End Improvement during 1909:

,100.00 ,619.81
49.75 ,500.00 2,475.00
2,661.91 1,000.00 1,254.00 300.00 10.97 96.33
4.75 42.75 45.57 10.00

1910; 151-152

TOTAL EXPENDITURES WEST END IMPROVEMENT.

To January 1st, 1911.

Consulting Engineer		\$ 1	,100.00
Preliminary Investigations: Surveys			
Instruments	427.86	1	,814.81
Drawing Material.	32.12		459.98
Office Supplies, etc.:			
Printing\$	42.75		
Stationery	6.80		
Advertising	47.22		
Stamps	10.00		
Telegram	.50		
Office Maintenance:		\$	107.27
Rent\$	87.50		
Stove	6.15		
Fire Wood	1.35		
<u> </u>		\$	95.00

152 $Mayor\ Rhett's\ Annual\ Review$

Deposited	with U. S. Government.			\$ 1,000.00
Options			\$1,500.00	
Quit Clain	18		2,475.00	
Legal Serv	ices		106.05	
Recording	Deeds		87.00	
				\$ 4,168.05
	•			. 4,255.20
	Inspectors			
Launch, re	pairs and supplies		143.70	0 110 50
Barricade-	-Tradd St		82 674 95	\$ 443.70
"	King St			
				3,469.51
Drains—	Rutledge Ave			,,
"	Limehouse St		9,156.59	
44	King St		652.04	
M . W . 11				15,131.85
				. 120,433.50
	tion of shells			
	tion of cobble			
Tranpsorta	tion of cobble from City S	streets to wharf.	211.75	0.040.71
Shell, Your	ng's Island		932,66	2,046.51
Shell, Char	leston Canning Co		107,36	
				1,040.02
Granite rip	-rap material and transp	ortation		. 837.50
	ngs			
	rains cutting for connection			
Constructin	ng Transit Stations in riv	er		. 106.05
Filling		1 .		35,572.50
Improving:	approaches, B. P. W			
	Total			\$193,331.15
McLean Co	n. Co.—Less portion of a	bove paid 1911.	\$1,490.60	
	Inspection	_	50.00	
	Office Rent	-	10.00	
	7			1,550.60
				\$191.780.55

Respectfully submitted,

J. H. Dingle,

City Engineer.

1911; 138

138 Mayor Grace's Annual Review

The following is given as information:

The following is given as information:	
Area of High Land	. Miles
Area of Marsh and Flats.	
Total area of City	5.12
MATERIAL OF ROADWAYS.	
MITBELLE OF ROAD WAIG.	Miles.
Asphalt	
Granite Block	
Clay Gravel.	
Macadam	
Shell.	
Pyrites Cinders	
Cobble Vitrified Brick	
Unimproved	
Total length streets, exclusive lanes and alleys	70.56
PUBLIC PARKS.	
	Acres.
Chicora Park	
Hampton Park	317.0
Colonial Lake, including Pond	
White Point Gardens	
Marion Square	
Hampstead Mall.	
Cannon Park, including Auditorium	
Wragg Square	
Washington Park	
Lucas Street Park	
Market Park	
Keystone.	
	120
DRAINS.	
Mid-1 Decises 2 7-7	Miles.
Tidal Drains, 3.5x5	
Other brick drains, from 0.5 sq. ft. to 9 sq. ft Vitrified pipe, 24 inch	
Vitrified pipe, 18 inch	
Vitrified pipe, 15 inch	
Vitrified pipe, 12 inch	
Vitrified pipe, 10 inch	
Vitrified pipe, 8 inch	
ELECTRIC STREET RAILWAYS.	
Total mileage of track throughout City	Miles. 27.75
	21.10
Respectfully submitted,	

Respectfully submitted,
J. H. DINGLE,
City Engineer.

AN ACT

To Grant to the City Council of Charleston, S. C., All the Right, Title, Interest and Estate of the State of South Carolina, in and to Certain Low Lands and Water Lots Along the Ashley River Water Front, in the City of Charleston.

Whereas, The City Council of Charleston, S. C., contemplates the extension and improvement of the western water front of the said city by extending its sea wall from a point at the foot of Tradd street to Hampton Park, on the Ashley River, as defined upon a plat hereinafter mentioned, and the filling in of low lands lying between the said sea wall and the high lands of the said city, and the extension and construction of highways upon the lands so reclaimed;

Section 1.—Be it enacted by the General Assembly of the State of South Carolina, In consideration of the public improvements involved in the work aforesaid, the State of South Carolina has given and granted, and by this Act does give and grant, unto the City Council of Charleston, its successors and assigns, all the right, title, interest and estate of the State of South Carolina as the same may now be, of, in and to the land not heretofore granted, lying between high watermark and outer line indicated upon the plat of James O'Hear, civil engineer, and designed as "A map of the western section of Charleston, S. C., made January, 1911, for the City Council by James O'Hear, C. E., copies of which are filed in the office of the Secretary of State, and also recorded in the office of the Register of Mesne Conveyance for the county of Charleston, with the right to construct a sea wall thereon and to dig, excavate and remove from the bed of the Ashley River such soil as may be necessary to fill up the land lying between the said sea wall and the high land of the present western water front of the said city: Provided, however, That this grant shall not be considered as prejudicing the title of any person or corporations now having a legal title to any portion of the low lands lying below high watermark within the line of the sea wall as indicated on the said palt, nor any riparian rights or other rights or easements of persons or corporations owning lands butting or bounding on any navigable creeks within or running through the area covered by said plat, and the right to the unobstructed use of such navigable stream."

Approved the 13th day of February, A. D. 1911.

AN ACT

To Authorize the City Council of Charleston, S. C., to Sell Such Portions of the Colonial Common, in the City of Charleston, as May Not be Needed for the Purpose of a Common.

Whereas, It has been determined to reclaim certain low lands lying along the Ashley River water front, in the city of Charleston, according to a general plan, to be adopted by City Council of Charleston, for reclaiming the low lands and development of the Ashley River water front, and included in such lands is a portion of the lands dedicated as a Colonial Common for the use of the public, which Colonial Common is under the care and charge of the Commissioners of the Colonial Common and Ashley River Embankment, the fee in said lands, however, being vested in the City Council of Charleston, as and for a common for the use of the people of Charleston; and,

Whereas, In the area so to be reclaimed, certain portions of the said lands of the Colonial Common may be deemed unnecessary for public purposes, and the Commissioners of the Colonial Common and Ashley River Embankment, being without funds for the prosecution of the said work contemplated, desire that such portions of the area as are not needed for a common be sold and the proceeds applied to defray the expenses of reclaiming the other lands which it is proposed to hold for the use of the people of Charleston as a common;

Section 1.—Be it enacted by the General Assembly of the State of South Carolina, That the City Council of Charleston, S. C., when requested by the Board of Commissioners of the Colonial Common, so to be reclaimed, and Ashley River Embankment, be, and the said city council is hereby, authorized, from time to time, to sell such portions of the Colonial Common as may be declared by the said Commissioners of the Colonial Common and Ashley River Embankment, and concurred in by city council, to be no longer needed for the purpose of a common: Provided, That the proceeds of such sales be held by the Commissioners of the Ashley River Embankment for the purposes of defraying the expenses of reclaiming the other lands not so sold, and for the general purposes of the maintenance of said common.

Approved the 16th day of February, A. D. 1911.

AN ACT

To Authorize Holston Corporation, Its Successors or Assigns, to Erect Certain Coal Piers on Property now Standing in its Name in the County of Charleston, in the Northeastern Section of the City of Charleston, on Town Creek, and to Divert New Market Creek on said Property. Section 1.—Be it enacted by the General Assembly of the State of South Carolina, That Holston Corporation, its successors or assigns, be, and they are hereby, authorized to erect certain coal piers on the property now standing in its name in the county of Charleston, in the northeastern section of the city of Charleston, on Town Creek, and to divert on said property New Market Creek, as shown on the plan or map hereto annexed, dated December 29, 1910, designated C-18-1, a copy of which shall be filed in the office of the Secretary of State.

Section 2.—That Holston Corporation, its successors or assigns, are hereby granted permission to take from the river immediately in front of

1911; 508

said property above mentioned such mud as may be necessary for filling in said property.

Section 3.—That Holston Corporation, its successors or assigns, are hereby authorized in carrying out the project provided for herein, to make any reasonable alterations or modifications in the plans herewith filed that may be approved by the Board of Harbor Commissioners of the port of Charleston.

Section 4.—That this Act shall take effect upon its approval by the Governor.

Approved the 13th day of February, A. D. 1911.

AN ACT

To Incorporate Ashley River Water Front Corporation.

Whereas, The General Assembly has, by a two-thirds vote of each House on a Concurrent Resolution, allowed the introduction of this Bill; Section 1.—Be it enacted by the General Assembly of the State of South Carolina, That R. G. Rhett, the mayor of the city of Charleston; T. J. McCarty, the chairman of the committee on pleasure grounds of the city of Charleston; Samuel Lapham, the chairman of the park board of the city of Charleston; James R. Johnson, the president of the board of public works of the city of Charleston; Wilson G. Harvey, the chairman of the commissioners of the colonial common and Ashley River embankment of the city of Charleston; and H. W. H. Buck, Julius H. Jahnz, P. H. Gadsden and T. R. Waring, and their successors, be, and they are hereby, made and created a body corporate, under the name and style of "Ashley River Water Front Corporation," for the purpose of reclaiming, developing and improving all that portion of the city of Charleston lying upon or adjacent to the Ashley River.

Section 2.—That the incumbents of the public offices above named shall, except as hereinafter provided, cease to be members of said corporation so soon as they shall cease to fill said offices, and their successors in said offices, by virtue thereof, shall immediately become members of said corporation. In the event that any one of said public officers shall for any cause cease to exist, so that there shall be no public officer answering any one of the descriptions above named, the incumbent of said office at the time it shall go out of existence shall continue to be a member of said corporation for a period of four years from the date when said office shall be discontinued, and the city council shall determine how and for what term the vacancy shall be filled at the expiration of said period of four years, or within that time if the office shall in the meantime become vacant by death, resignation or otherwise. That the said H. W. H. Buck and P. H. Gadsden shall each serve until the 15th of January, 1912, and until their successors are elected and qualified; and the said J. H. Jahnz and T. R.



Waring until the 15th of January, 1915, and until their successors are elected and qualified. That the successors of the said H. W. H. Buck and Julius H. Jahnz shall be elected by City Council of Charleston some time within thirty (30) days prior to the expiration of their terms of office, and shall hold office for a period of four years, and in the event of the death, resignation or removal from office of either of the said H. W. H. Buck or Julius H. Jahnz, or their successors, the vacancy shall be filled by the City Council of Charleston. That the successors of the said P. H. Gadsden and T. R. Waring shall be elected by the chamber of commerce of the city of Charleston some time within thirty (30) days prior to the expiration of their terms of office, and shall hold office for a period of four years, and in the event of the death, resignation or removal from office of either of the said P. H. Gadsden and T. R. Waring, or their successors, the vacancy shall be filled by the said chamber of commerce.

Section 3.—That the said "Ashley River Water Front Corporation," hereby incorporated, may have and use a common seal, may sue and be sued, contract and be contracted with, and may adopt such rules and bylaws determining the number and nature of the officers of the said corporation and the mode and manner of its operation as may be agreed to by a majority of the members of the corporation; said corporation shall have and may exercise the following powers, viz.: It may acquire land within the limits of the city of Charleston, by purchase, gift, donation, or otherwise, and hold the same upon such terms, trusts, or conditions, not inconsistent with the provisions of this Act or the laws of the State, as shall be expressed in the deeds or grants conveying said land, and it may develop or improve any land so acquired in accordance with plans and regulations which shall first be approved by the City Council of Charleston. It may, with the consent and approval of the City Council of Charleston, dedicate, appropriate and lay out any part or parts of said land as streets, highways, public parks, or for other public purposes; and it may sell or dispose of any part or parts of said land not appropriated to any public use; and for the purpose of acquiring land, or of reclaiming, improving or developing lands held by said corporation, it may contract debts, and in evidence thereof give its notes, bonds, or other obligations, and secure the same by mortgage or deed of trust of any of its lands not appropriated to a public purpose, or by pledge of its securities; and such debts shall be the debts of the said corporation only, and in no case whatsoever shall they be held or taken to be the debts of the City Council of Charleston or the State of South Carolina. No moneys received by the said corporation from any source shall be applied to any purpose other than the expenses of maintaining the said corporation, the payment of its debts, the acquisition of land and the development and improvement of the same.

Section 4.—Said corporation shall have the right and power to condemn any and all lands, property, water, riparian, or other rights or easements, or any interest therein necessary for the extension, improvement or protection of any property devoted to a public use, upon the same terms and

Mayor Rhett's Annual Review

510

conditions and in the same manner as now provided by law for the condemnations by railways, canal and turnpike companies: Provided, That just compensation shall first be paid for any property owned by individuals or corporations before the same are taken by said corporation in the construction of said sea wall and filling up said area, and just compensation shall also be first paid individuals or corporations owning lands butting or bounding on any navigable streams within or running through said area before the same are impeded, stopped or their use interfered with, all of which compensation shall include not only the value of the property taken, but also the damages inflicted upon such business as may be conducted on said property or said lands butting or bounding on said navigable streams, by either the taking of the property or the impeding or stoppage of such stream or interference with the use thereof.

Section 5.—That whenever such extension, improvement or protection shall make necessary the filling up of low lands, owned by private parties, to a level established by the said City Council of Charleston, and such filling up is proposed to be accomplished by excavations from the bed of the Ashley River, bordering the water front so to be extended, improved or protected, under a general plan established by said City Council of Charleston, said low lands may be filled up by the said corporation at the espense of the said private owners, and the cost thereof shall be all in upon the land so filled up; the said cost to each private owner shall be determined by the proportion which the cubic contents of the filling in each lot or parcel of land, separately owned, shall be to the cubic contents of the whole area filled: Provided, however, That if the corporation and the owner cannot agree as to the cost of filling, aforesaid to be borne by such private owner then the same shall be determined by a proceeding in the nature of an action against such party, to be instituted by the corporation, in the Court of Common Pleas, to recover the amount claimed to be due, and the reasonable cost to be paid by such lot owner shall be determined by the jury, as in the case of similar actions. The corporation shall first notify each private owner interested of the plan proposed, and of the level up to which said lots are to be filled, and such private owners may, if they see fit, arrange to fill up their lands at their own expense, such filling up to be done either prior to or contemporaneously with the filling done by the corporation, such filling to be in accord with the general plan adopted. In the event that any lot owner objects to the cost of filling of his lot or lots, then, in that event, such owner may require the corporation to purchase said lot at a price agreed upon between the said corporation and the owner; and in case of failure to agree upon the price, then, and in that event, the said corporation is hereby authorized to condemn the said lot or lots; and upon paying to the owner or owners the price that may be fixed therefor, as hereinafter provided, the title thereof shall vest in said corporation, who shall proceed to fill said lot or lots, and may sell the same to reimburse itself for all expenses and charges. That for the purpose of such condemnation the said corporation shall-file, in the Court of Common Pleas, a petition

Acts of the General Assembly

511

setting forth the necessity of filling of such lots, and that the owner or owners have refused or failed to fill the same, upon being notified, and that said owner objects to the estimated cost of said filling, a copy of which petition shall be served upon the owner or owners of said lots as summons are now served in cases of law. That the Judge of said Court of Common Pleas shall thereupon cause a jury to proceed to fix the value to the said lot or lots to be paid by the said corporation.

Approved the 18th day of February, A. D. 1911.

WEST END IMPROVEMENT.

The beginning of 1912 found in progress the work of setting temporary wood curb along the south side of the Boulevard, covering with shell the Boulevard Drive, and taking down old concrete wall on south side of Tradd Street. This work was carried on to the extent of the unexpended appropriation from 1911, and was then discontinued about February 1st.

During the year some drainage, on a small scale however, was accomplished to relieve an accumulation of water near South Battery.

The expenditures during 1912 were as follows:

Lumber		\$ 73.	19
Shell.	\$1,177.79		
Rip-Rap	142.52	1,320.3	31
Pay-rolls-improving roads		629.	
Nails, tools, etc		54.	80
Engineering Assistance		6.	70
Rent of Office		5.	00
Hauling		1.	00
Total		\$2,090.	85

Respectfully submitted,

J. H. DINGLE,

City Engineer.

1917; 236, 238

Main drains were laid in the following streets:

LOCATION	TE	RRA CC	OTTA P	IPE	Man Holes	Inlets
LOCATION	18-Inch	15-Inch	12-Inch	10-Inch		
Ashley Avenue from Tradd St., to Boulevard			562.7			
Boulevard from Council Street to Tradd Street	1,552.0				5	2
Council Street from Gibbes St., Street to Boulevard		42.5	556.0			
Gibbes Street from Council St., to Rutledge Avenue		418.7			1	
South Bay from Council Stréet to Rutledge Avenue		397.2			1	
South Bay from Ashley Ave., to Chisolm Street				212.9	1	
Tradd Street from Chisolm Street to West End			322.2		1	
Total	1,552.0	858.4	1,440.9	212.9	9	2

238

Mayor Hyde's Annual Review

ROADWAYS.

Oyster shell for surfacing the roadways is being delivered at the Boulevard, by Mr. J. A. F. Meyer, who was awarded the contract at \$1.00 per cubic yard f. o. b. lighter.

The expenditures to December 31, 1917, are as follows:

Advertisements\$ 1.09	
Contract-Drains, Boulevard	
Oyster Shells	
Filling	
Hauling Filling	
Lumber 5.52	
Labor Spreading Filling	
Total	\$9,181.60
Respectfully submitted,	
J. H. Di	INGLE
City E	ngineer.

1917; 241

At this date, the following work has been done:

Plumb Piles driven 284, equivalent to 850 lin. ft. of Wall. Batter Piles driven 64, equivalent to 190 lin. ft. of Wall. Wood Sheath Piles driven 181, equivalent to 145 lin. ft. of Wall. Bents framed 32, equivalent to 190 lin. ft. of Wall. Decking laid 6,200 ft. B. M., equivalent to 150 lin. ft. of Wall. Concrete slabs-placed 5, equivalent to 19 lin. ft. of Wall. Piles driven and cut off for drain, 35. Drain completed, 85 lineal feet.

The following material is estimated on hand:

Concrete slabs	230
Decking	3,800 ft. B. M.
Wood Sheath piles	390
Foundation piles	
Cement	
Broken stone	
Sand	250 Cu. vds.
Bolts and reinforcement	90% of amount necessary

The following are the expenditures from date of contract to December 31, 1917:

Type writing specifications Blue printing plans Advertising proposals	11	5.75 1.81 3.47	
Miscellaneous:	20	.47	
Telegrams\$1.09			
Counter 5.10	6	.19	
On account contract	5,000 956.		
Total			\$6,014.00

Very respectfully submitted,

J. H. DINGLE City Engineer.

16

1918; 139-140

At this date the following work has been done:

•	
	Lineal Ft.
Wall in place complete, except rail	498
In addition to above:	
Plumb piles driven in foundation 116—equivalent to	352
Batter piles driven in foundation 70— equivalent to	
Wood sheath piles driven in foundation 195—equivalent to	
Bents framed 40—equivalent to	
Concrete slabs placed 18—equivalent to	68
Piles driven and cut-off for 35 lineal feet of drain.	
Drain complete, 85 lineal feet.	
Decking in place, 3,500 feet B. M.	
The expenditures during 1918 were as following Inspection	169.98
Total\$17,	169.98
Total expenditures from date of contract to 1918 have been as follows:	Dec. 31st,
1918 have been as follows.	
Type writing specifications\$	15.75
Blue printing plans	11.81
Advertising proposals	23.47

Mayor Hyde's Annual Review

140

Miscellaneous: \$1.09 Telegrams. 5.10	6.19
	21,000.00 2,126.76
Total	23,183.98

Respectfully submitted,

J. H. DINGLE
City Engineer.

142 Mayor Hyde's Annual Review

Ashley Ave., West side from South Bay to Boulevard Drive. Boulevard Drive, both sides from Ashley Ave. to Tradd street. South Bay St., both sides, from Ashley Ave., to Tradd street.

The roadways in the same area have been filled and covered with oyster shell except:

South Bay St., from Rutledge Ave., to Tradd street. Ashley Ave., from Tradd street to Boulevard Drive.

The Boulevard Drive is in need of attention and several piles of oyster shell, which we have at hand will be used for patching this roadway within the next thirty days.

Expenditures during 1918 were as follows:

Oyster shell		\$ 2,526.77	
Filling		4,516.89	
Hauling		4,154.43	
Material (Terra-Cotta Pipe, Brick etc.)		374.97	
0'1 1	7,589.04		
Curb, etc	8,284.57		
		15,873.61	
Pay-roll		3,140.01	
Ahrens, interest in Cistern		150.00	
	_	\$	30,736.68
Refund to Sewer connection by order Mayor			5,177.83
(as I am advised by City Treasurer)		_	
Total		\$	35,914.51

J. H. Dingle, City Engineer.

1919; 140-141

Mayor Hyde's Annual Review

140

were made to use this stone for rip-rap and bids were asked for moving and placing this material resulting as follows:

Upon removal of the granite posts which had been imbedded in the old shell-concrete wall, the bases were found to be unusually massive and it was considered desirable to trim these bases before setting the posts in the new wall. A call for bids brought an offer to trim 88 posts, more or less, for \$370.00. This offer was accepted.

The expenditures for the year were as follows:

Contract, sea wall and filling	,426.50
Contract, rip-rap	,487.05
Adjusting old wall southeast corner of Battery	58.85
Contract, cutting granite posts	370.00
Inspection	775.00
Advertising	.80
Total\$19	9,118.20

Report on West End Improvement

141

	1917	1918	1919	Total
Typewritten specifications			\$	
Blue-printing plans	11.81			11.81
Advertising proposals	23,47		.80	24.27
Miscellaneous	6.19			6.19
Inspection	956.78	1,169.98	775.00	2,901.76
Contract, sea wall and filling	5,000.00	16,000.00	16,426.50	37,426.50
Contract, placing rip-rapAdjusting old wall at southeast cor-			1,487.05	1,487.03
ner Battery			58.85	
Trimming granite posts			370.00	370.00
	\$6,014.00	\$17,169.98	\$19,118.20	\$42,302.18

142 Mayor Hyde's Annual Review

WEST END IMPROVEMENTS—BOULEVARD LOTS

Charleston, S. C., January 28, 1920.

Alderman D. L. Sinkler, Chairman, Committee Ways and Means, Charleston, S. C.

Dear Sir:

Concerning improvements under the above heading, being within the area formerly owned by the City, south of Tradd Street and west of Council Street, I beg to report that very little has been done during the past year.

The following statement of expenditures during 1919 is self-explanatory:

Simons-Mayrant Co., balance drain construction, 1918	,738.96
for filling, 1918)	201.00 612.00
Street Department, labor and material for shell roads and repairs	
	105.00

\$5,107.02

Respectfully submitted,

J. H. Dingle,

City Engineer.