
A Historical and Architectural Survey of





New South Associates 6150 East Ponce de Leon Avenue Stone Mountain, Georgia 30083

A HISTORICAL AND ARCHITECTURAL SURVEY OF CONWAY, SOUTH CAROLINA

Horry County, South Carolina

New South Associates Technical Report 1264

Report submitted to:
City of Conway • 1001 Third Avenue • Conway, South Carolina 29528
and
South Carolina Department of Archives and History, 8301 Parklane Road, Columbia SC 29223
Report prepared by:
New South Associates • 6150 East Ponce de Leon Avenue • Stone Mountain, Georgia 30083
Mary Beth Reed – Principal Investigator
Mary Belli Reed - i Illicipal lilivesligator
Jennifer B. Langdale – Architectural Historian and Author
· · · · · · · · · · · · · · · · · · ·
July 30, 2005
July 30, 2003

The activity that is the subject of this report has been financed in part with Federal funds from the National Park Service, Department of the Interior, and administered by the South Carolina Department of Archives and History. However, the contents and opinions do not necessarily reflect the views or policies of the Department of Interior, nor does the mention of trade name or commercial products constitute endorsement or recommendations by the Department of the Interior.

Title VI and Age Discrimination

This program receives Federal financial assistance for identification and protection of historic properties. Under Title VI of the Civil Rights Act of 1964 and Section 504 of the Rehabilitation Act of 1973, the U.S. Department of Interior prohibits discrimination on the basis of race, color, national origin, or handicap in its federally assisted programs. If you believe you have been discriminated against in any program, activity or facility as described above, or if you desire further information, please write to: Office for Equal Opportunity, U.S. Department of the Interior, Washington, D.C. 20240.

In addition to the above, the consultant complies with the Age Discrimination Act of 1975, 42 U.S.C. 6101 Et. Seq. which prohibits discrimination on the basis of age.

ACKNOWLEDGEMENTS

This report is indebted to a number of individuals. Joni Jordan, grants and special projects coordinator for the City of Conway, supervised this project. She always kept her office door open for the surveyors, fielded numerous phone calls from the general public, and provided all contacts for the project. Anthony Rabon, GIS specialist for the city, supplied the necessary maps and tax parcel numbers. Other city employees who assisted with the survey include Rose Marie Hussey, Sabrina Morris, Steve Thomas, and Mayor Greg Martin. Ben Burroughs, president of the Horry County Historical Society, collaborated with the author by furnishing histories of many buildings in town and reviewing all of the materials submitted for the project. There are many other citizens who opened their homes and memories to the surveyors and provided them with access to their properties and information about their buildings. They include Cynthia Brockington, Sylvia Conwell, Naomi Scott, Wanda Cooke, Leslie Wilson, Helen Chambless, Susan Hoffer McMillan, Anthony Kelly, Sylvia Cox Reddick, and many others too numerous to mention. David Kelly and Brad Sauls monitored the project on the SCSHPO level. Melissa Umberger served as photographer and an invaluable assistant for this project. Tom Quinn expertly produced the graphics.

TABLE OF CONTENTS

ACKNOWLEDGEMENTS	
TABLE OF CONTENTS	
LIST OF FIGURES	
LIST OF TABLES	lX
I. PROJECT SUMMARY	1
II. PROJECT OBJECTIVES	3
	_
III. SURVEY METHODOLOGY	
HISTORICAL RESEARCH	
FIELD SURVEY	6
NA THOTODICAL OVERVIEW	_
IV. HISTORICAL OVERVIEW	
FIRST CONTACT	
Spanish Exploration	/
Proto-Historic Period	حک
COLONY TO INDEPENDENCE: 1730-1783	۲
KINGSTON TOWNSHIP	
Revolutionary WarANTEBELLUM PERIOD THROUGH THE CIVIL WAR, 1783-1865	∠اا
ConwayboroughNaval Stores and Lumber Industry	1 Z
Civil War	
RECONSTRUCTION THROUGH THE GREAT DEPRESSION, 1865-1941	1
The Rise of River Traffic	
The Railroad and Conway's Incorporation	10
Turpentine to Tobacco	22
The 1920s	
The Great Depression	25
WORLD WAR II TO THE PRESENT, 1941-2005	20 26
77 OKED 777 K II 10 THE TREGETTI, 1741 2000	20
V. BIBLIOGRAPHY	30
PRIMARY SOURCES	
SECONDARY SOURCES	
VI. EVALUATION OF RECORDED PROPERTIES	35
NATIONAL REGISTER LISTED PROPERTIES	35
EVALUATION OF PROPERTIES RECORDED DURING SURVEY	35
Conway's Extant Antebellum Architecture	37
Buildings of Conway's Steamboat, Early Railroad and Tobacco Market Era, 1870-1910	41
Public and Commercial Buildings	46
Buildings of the Early Twentieth Century (1910-WWII)	49
Public and Commercial Buildings	
Post World War II Era	67
PROPERTIES RECOMMENDED AS ELIGIBLE FOR LISTING IN THE NATIONAL REGISTER	
OF HISTORIC PLACES	72
Conway Post Office (0571)	
Railroad Bridge over the Waccamaw River (0603)	

Horry County Memorial Library (0607)	73
Nye's Pharmacy (0920)	74
Cherry Hill Baptist Church (0987)	
Kingston Presbyterian Church (1295)	74
Conway Downtown Historic District Expansion	7 <i>6</i>
Conwayborough Residential Historic District	
ADDITIONAL PRESERVATION ISSUES	84
Recommendations	

APPENDIX A: COMPILED INVENTORY APPENDIX B: 1983 SURVEY APPENDIX C: SURVEY MAPS

APPENDIX D: SCSHPO NATIONAL REGISTER EVALUATIONS FOR THE CITY OF CONWAY

LIST OF FIGURES

Figure T. Conway, South Carolina	2
Figure 2. Mouzon Map, 1775, showing Kingston Township	. 11
Figure 3. Map of Conwayborough, 1801	. 14
Figure 4. Conway's Commercial District, 1920 (from Sanborn Fire Insurance Company)	. 24
Figure 5A. Kingston Presbyterian Church (1295), 800 Third Avenue, main façade and west elevation	. 39
Figure 5B. Kingston Presbyterian Church (1295), 800 Third Avenue, main façade	. 39
Figure 5C. Kingston Presbyterian Church (1295), 800 Third Avenue, early twentieth century view	
Figure 6A. Bell-Marsh House (1243), 1001 Elm Street, main façade	
Figure 6B. Bell-Marsh House (1243), 1001 Elm Street, entry detail	
Figure 6C. Gurganus-Collins House (1242), 902 Elm Street, north elevation and main façade	
Figure 7A. Causey House (1230), 605 Laurel Street, main façade.	
Figure 7B. Spivey House (1218), 1204 Fifth Avenue, main façade	
Figure 7C. Norton-Anderson-Nye House (1231), 511 Laurel Street, main façade	11
Figure 8A. 1508 Fifth Avenue (0973), main façade and west elevation.	. 77
Figure 8B. Snider House (1287), 801 Sixth Avenue, south elevation.	
Figure 8C. 809 Sixth Avenue (1286), main façade.	
Figure 9A. 201 and 203 Lewis Street (1297 and 1166), main facades and north elevations	. 43 10
Figure 9B. Horry County Courthouse (1289), main façade	. 40 10
Figure 9C. Horry County Courthouse (1289), c. 1910	
Figure 10A. William A. Freeman House (1217), 1207 Fifth Avenue, main façade and west elevation	. 40 53
Figure 10B. Walter A. Stilley, Jr. House (0681), 702 Elm Street, main façade	. 33 53
Figure 10C. Paul Sasser House (0685), 611 Elm Street, main façade and north elevation	. 53
Figure 11A. Kingston Presbyterian Church Manse (0611), 501 Elm Street, main façade	. 54
Figure 11B. 903 Lakeside Drive (0741), main façade.	
Figure 11C. D.G. Spivey House (0614), 509 Beaty Street.	. 54
Figure 12A. 1402 Ninth Avenue, main façade.	. 23
Figure 12B. Ralph Mathis House (0742), 901 Lakeside Drive.	. ວວ
Figure 12C. William B. King House (1238), 604 Elm Street.	
Figure 13A. Dewett Forehand House (1276), 1003 Oak Street.	
Figure 13B. Sears Roebuck advertisement of The Elsmore	
Figure 14A. 1400 Seventh Avenue (1314), main façade	. 59
Figure 14B. Walter A. Stilley, Sr. House (1241), 706 Elm Street, main façade and south elevation	. 59
Figure 14C. 1004 Ninth Avenue (0658), main façade.	. 59
Figure 15A. Vereen House (1234), 930 Wright Boulevard, main façade and east elevation	
Figure 15B. 1005 Pine Street (0924), main façade.	. 60
Figure 15C. 415 Live Oak Street (1117), main façade.	
Figure 16A. Buck Motor Company (1294), 219-223 Laurel Street, main façade and north elevation	. 64
Figure 16B. Lymo Building (1200), 1418 Third Avenue, main façade and west elevation	
Figure 16C. Creel Oil and Gas Company shop building (0770), 708 Twelfth Avenue, main façade	
Figure 17A. Conway Post Office (now Horry County Museum) (0571), 428 Main Street	. 65
Figure 17B. Savoy Hotel (now Race Lodge) (0988), 1605 Racepath, main façade	
Figure 17C. Big Planters Tobacco Warehouse (0598), Fourth Avenue and Beaty Street	
Figure 18A. Railroad bridge over the Waccamaw River (0603)	
Figure 18B. Bethel AME Church (0954), 1530 Racepath, main façade	
Figure 18C. Cherry Hill Baptist Church (0987), Racepath and Church Street, main façade	. 66
Figure 19A. 720 Fifteenth Avenue (0782) with 718 Fifteenth Avenue (0781) in background	. 69
Figure 19B. 209 Lakeland Drive (1060), main façade and south elevation	. 69
Figure 19C. Dan Taylor House (0649), 1200 Ninth Avenue, main façade	. 69
Figure 20A. 1509 Elm Street (0928), main façade	
Figure 20B. 1101 Ninth Avenue (0654), main façade	
Figure 20C. Nye's Pharmacy (0920), 1600 Tenth Avenue, main façade and west elevation	. 70
Figure 21A. Horry County Memorial Library (0607), 1008 Fifth Avenue, detail of main entry portico	. 71

Figure	21B. Kingston Presbyterian Church office (1295), main façade	71
Figure	22A. Cherry Hill Baptist Church (0987), door detail	75
Figure	22B. Cherry Hill Baptist Church (0987), balustrade detail	75
Figure	22C. Corner of Third Avenue and Laurel Street showing buildings 0557, 0558, 0559, and 0560.	
Figure	23. Map of Proposed Conway Downtown NRHP Expansion.	78
Figure	24. Map of Proposed Conwayborough Residential NRHP District	83

LIST OF TABLES

Table 1. Conway Population, 1890-1940	20
Table 2. Conway Population, 1940-2000	
Table 3. Conway's National Register Listed Properties	
Table 4. Conway Downtown Historic District Expansion	77
Table 5. Contributing Properties in the Proposed Conwayborough Residential NRHP District	

I. PROJECT SUMMARY

The City of Conway, in conjunction with the South Carolina Department of Archives and History (SCDAH), has funded this historical and architectural survey of Conway. As defined by the South Carolina State Historic Preservation Office (SCSHPO) and the city officials, the boundaries for this survey encompassed the entire city limits of Conway, an area of approximately twenty square miles. (Figure 1).

Work on this project began with a planning meeting between New South Associates' architectural historians, Jennifer Langdale and Mary Beth Reed, several city officials, and members of the SCSHPO staff in Conway on June 29, 2004. During this meeting, the group reviewed the goals of the survey and studied maps of the city in order to gain a general overview of the project area. Ms. Reed and Ms. Langdale along with the SCSHPO staff also drove through several neighborhoods in Conway to gain a better understanding of the city's historic built environment.

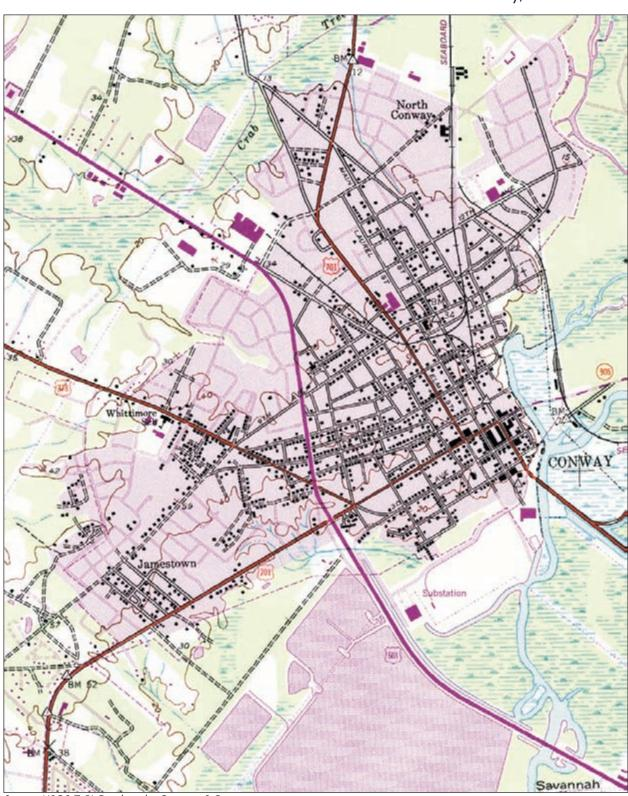
The research phase of the project began in August 2004 and a draft of the historical overview section of the report was submitted to the city and to the SCSHPO on September 30, 2004. Repositories visited included the Horry County Memorial Library, the South Caroliniana Library at the University of South Carolina in Columbia, and the South Carolina Department of Archives and History.

On Monday October 25, 2004, in conjunction with a regularly scheduled Conway City Council meeting, the surveyors and SCSHPO staff members presented an outline of the project procedures and goals in order to inform the general public about the scope of the survey. The surveyors began their fieldwork the following day and completed their work on Saturday, November 20, 2004. Ultimately, 762 buildings and structures constructed prior to 1955 were documented through black and white photographs and a SCSHPO survey form. Conway's historic properties are concentrated near the city center with very few discovered in the more recently annexed outlying sections. Of the 762 buildings surveyed, 113 are recommended as eligible to the National Register of Historic Places (NRHP). Nearly all of these structures are centered in the Conwayborough neighborhood and in the commercial district.

A final public meeting will be held in Conway outlining the results of this project upon the receipt of comments for this report. The final products will include a final version of this report, two sets of SCSHPO survey forms with accompanying black and white photographs, a Microsoft Access database of all the properties, and two sets of tax maps showing the locations of the historic properties.

New South Associates, a cultural resource management firm headquartered in Stone Mountain, Georgia, undertook this project. Jennifer B. Langdale served as the historian and architectural historian. She completed the survey forms and wrote the reports. Melissa Umberger was the GIS assistant and photographer for the survey and took all of the photographs submitted.

Figure 1 Conway, South Carolina



Source: USGS 7.5' Quadrangle; Conway, S.C.

II. PROJECT OBJECTIVES

The City of Conway is a proud steward of its past. Although it already possesses a National Register of Historic Places (NRHP) commercial district and warehouse district as well as fifteen individually listed NRHP properties, a group of city officials and citizens were interested in recording additional historic properties within the city and evaluating their NRHP eligibility. A survey of the city was undertaken in 1983 and located 151 significant historic structures. This current project was intended to be more comprehensive, taking in all of the buildings constructed before 1955 within the entire city limits. An estimated 500 undocumented historic buildings and structures were slated for documentation and review. The bulk of the buildings were expected to be found near the city center with the most significant properties located in the Conwayborough neighborhood just northwest of the downtown commercial district, in the Racepath neighborhood west of Conwayborough and in the Snowhill neighborhood east of Main Street. The city and the SCSHPO predicted that there would be a large residential NRHP district in the Conwayborough neighborhood as well as scattered individually eligible buildings in the Racepath and Snowhill areas.

III. SURVEY METHODOLOGY

HISTORICAL RESEARCH

Several sources were consulted in order prepare the historical context and evaluate the historical significance of individual properties. They included secondary publications, census records, newspapers, historic maps and photographs, deed and plat books, and oral histories. Repositories inspected included the Horry County Memorial Library, the South Caroliniana Library at the University of South Carolina, and the South Carolina Department of Archives and History.

Horry County is fortunate to have an active historical organization, the Horry County Historical Society that helps to preserve the history of Horry County. They maintain a website that contains a number of important historical documents including various obituaries, census records, deeds, wills, biographies, and cemetery records. The organization has published a newsletter, The Independent Republic Quarterly, since 1966. The issues feature hundreds of articles on the history of Horry County. A collection of these newsletters is housed at the Horry County Memorial Library.

This library also contains microfilm copies of various newspapers published in Conway including the Horry Herald and The Field. There is a collection of secondary sources housed here along with census records and other miscellaneous sources.

The South Caroliniana Library at the University of South Carolina contains a collection of photographs of various properties in Horry County as well as Sanborn Fire Insurance Company maps of the city of Conway for the years 1920, 1930, 1938, and 1949. These documents include many of the standing structures in the city describing their height, form, and building material. While they do not cover the entire city limits, they are an invaluable resource that assists in determining the date of construction as well as alterations to individual structures.

The South Carolina Department of Archives and History maintains the NRHP and survey files. Here all of the survey forms from the 1983 study of Conway were copied along with all the NRHP properties already listed in Conway.

Along with sources on file at these libraries, property owners and individuals interested in the history of Conway were consulted for information about the city in general as well as their homes and businesses. Ben Burroughs, president of the Horry County Historical Society provided detailed information on various properties. Others who offered valuable insight were Susan Hoffer McMillan, Mayor Greg Martin, and Sylvia Cox Reddick. To learn more about the history of the African American community in Conway, the surveyors met with residents Sylvia Conwell, Cynthia Brockington, and Naomi Scott, who offered their remembrances of the Racepath and Grainger-Whittemore neighborhoods. As the fieldwork progressed, many property owners provided access to their homes and offered valuable historical information.

FIELD SURVEY

The guidelines for the project required the surveyors to document all the buildings constructed in Conway prior to 1955 with the exception of those properties already listed on the NRHP. The surveyors also chose not to document those buildings that had been radically altered within the past fifty years. Alterations which excluded a building from the survey, included a combination of the following: the removal of key original features such as porches, siding, windows, or decorative detailing; large scale, unsympathetic additions; dramatically altered fenestration; and the relocation of a building.

In situations where the age of the building was uncertain, tax records were consulted.

Although most of the properties documented were buildings, a few structures were also included, namely the railroad bridge over the Waccamaw River (0603), the Confederate Memorial (1206), the oil storage tanks at the Creel Oil and Gas Company (770), and the grain silos at Conway Feed and Grain (1039). Three sites, all cemeteries, were also documented: Lakeside Cemetery (0714), Hemingway Cemetery (1025), and Rose Hill Cemetery (1097).

The field survey began with the commercial district of Conway and fanned out to the residential neighborhoods starting with the Conwayborough section. A few buildings already listed on the NRHP were already assigned numbers by the SCSHPO. Properties newly documented for this project began with number 550 and continue though 1213. Buildings surveyed in 1983 were assigned numbers beginning with 1216 as suggested by the SCSHPO. Of the 151 buildings surveyed in 1983, the surveyors were unable to locate twenty-seven of them and they have presumably been demolished or moved. Twenty-two of the buildings are now listed on the NRHP. One was severally altered with vinyl siding, new windows, and a replacement porch and consequently, was not documented again. A compiled inventory is included in Appendix A and a list of the 151 buildings surveyed in 1983 is included in Appendix B.

At least one elevation of all of the buildings surveyed was photographed. Those buildings that were considered to be potentially eligible to the NRHP were photographed from several different angles. The surveyor also completed a SCSHPO intensive survey form for each property. When notable outbuildings were encountered, they received their own survey form and were also photographed individually. Outbuildings typically were limited to garages and additional dwellings.

Each site was mapped using a handheld GPS unit. The coordinates were recorded and saved into a Shape file. The properties were also marked on a tax parcel map provided by the city of Conway. These maps are available in Appendix C.

IV. HISTORICAL OVERVIEW

FIRST CONTACT

SPANISH EXPLORATION

After the Spanish established permanent settlements in the islands south of Florida, they began to take interest in unexplored lands lying further to the north. Lucas Vazquez de Allyon, who had come to Hispaniola in 1502, set the stage for exploration of the east coast of what is now the United States. He held a number of public positions in Hispaniola and was a member of the Royal Council. This social and political power made it possible for him to pursue his other ambitions and he gained additional power through exploration and settlement of the northern coasts. 1

In 1520, de Allyon sent Francisco Gordillo from Puerto de la Plata to investigate the coastal areas of North America. Little is known about his voyage, but it seems apparent that on August 18th of that year he sailed into what is now Port Royal Sound. From there he would continue up the coast, perhaps as far north as New York State. According to Paul Quattlebaum (1886-1964), a local historian and politician from Conway, Gordillo stayed out to sea and failed to find many rivers. On his return voyage in 1521, Gordillo encountered another Spanish ship commanded by Pedro de Quexos. It turned out that this commander was on an unauthorized clandestine mission to capture Indian slaves. Quexos convinced Gordillo that there was substantial profit in the slave market and he joined in the effort.2

After deciding to return home with some form of profit, they sighted a high promontory and made landfall. Quattlebaum has argued that they landed on Pawley's Island, because it was known to have high sand dunes. They also found a bay nearby, which Quattlebaum believed to be Winyah Bay near Georgetown.3 Using the bay for temporary residence, they made a brief reconnaissance into the area, enticed 140 Indians aboard their ships, and set sail for the slave market at Hispaniola.4

De Allyon and King Charles were infuriated by the illegal capture of the Indians and ordered them to be returned to their homeland. The information provided by the Indians, particularly Francisco Chicora, who learned to speak Spanish, gave de Allyon a great deal of information regarding the New World. Intending to colonize these lands, de Allyon applied for and received permission from King Charles to establish a settlement there. In June of 1526, de Allyon left Hispaniola with six ships and a smaller vessel. Aboard were at least 600 people, including Negro slaves, women,

¹ James L. Michie, Richmond Hill and Wachesaw: An Archaeological Study of Two Rice Plantations on the Waccamaw River, Georgetown County, South Carolina. Research Manuscript Series 203. (Columbia: South Carolina Institute of Archaeology and Anthropology, University of South Carolina, 1987), p. 27.

² Michie, p. 27; Paul Quattlebaum, *The Land Called Chicora* (Gainesville: University of Florida Press, 1956).

³ Quattlebaum, 1956, p. 10.

⁴ Michie, p. 27.

children, soldiers, Indians, and Dominican friars. They also took horses, equipment, and provisions for the settlement.⁵

The fleet arrived at a large embayment located at latitude 33 3/4° which corresponds with the location of the Cape Fear River. When trying to enter the sound, the lead ship ran aground and all of the cargo was lost. The crew was saved and the other ships successfully entered the river. Several days were spent searching for a good settlement location, but none was found, so they departed and headed south to St. John the Baptist. With the loss of a ship and inadequate room on the remaining ships, the horses and soldiers were put on land to walk to that location. They rendezvoused at this location, which is believed to be Winyah Bay.⁶

The settlement was ill fated, as malaria spread through the village taking many lives including that of de Allyon. The leadership revolted soon after and several settlers were killed. The harsh treatment of the black slaves led to an insurrection and the eventual execution of a number of participants. As winter approached, the discouraged colonists decided to abandon the settlement and return to Hispaniola. The trip back was harsh and took several lives. By the time they reached home in 1527, there were only 150 survivors of the original 600 settlers.⁷

The exact location of the settlement, known as San Miguel de Gualdape, is not known although there have been several opinions expressed. Quattlebaum believes Winyah Bay is the location, while Paul Hoffman believes it is much further north and may be either in North Carolina or Virginia since the latitudes given in Spanish accounts vary from source to source.⁸ Other researchers, particularly Charles Stockwell, argue that San Miguel de Gualdape may have been situated in Port Royal Sound.⁹

Other Spaniards made contact with South Carolina, but their routes and activities did not involve the Horry County area. The French also made a brief attempt to settle the coast of South Carolina in 1562 at Charles Fort, but this effort failed. There is some evidence that the French established another fort near the mouth of the Edisto River, which, too, was abandoned.¹⁰

PROTO-HISTORIC PERIOD

Prior to any permanent settlement or formal land acquisition by Europeans, Indian traders and other entrepreneurs began trading with the local Indian population and taking many as slaves.¹¹ There were more enslaved Native Americans in South Carolina than there were enslaved Africans in 1710. The Indians were also sold outside of the colony. South Carolina, in fact, exported the largest number of Native American slaves than any other colony.¹²

⁵ Michie, p. 27-28.

⁶ Michie, p. 27-28; Quattlebaum, 1956.

⁷ Quattlebaum, 1956, p. 7-31.

⁸ Quattlebaum, 1956; Paul E. Hoffman, "Legend, Religious Idealism, and Colonies: The Point of Santa Elena in History, 1552-1566," *South Carolina Magazine* 84 (Spring 1983).

⁹ Charles Stockwell, "Spaniards in Beaufort's History," *Beaufort, Land of Isles*, Summer Issue, 1977.

¹⁰ Louis B. Wright, South Carolina: A Bicentennial History (New York: Norton and Co., 1976), p. 31-35.

¹¹ Michie, p. 31.

¹² George C. Rogers, *History of Georgetown County, South Carolina* (Columbia: University of South Carolina Press, 1970), p. 11; Peter H. Wood, *Black Majority: Negroes in Colonial South Carolina from 1670 through the Stono Rebellion* (New York: W.W. Norton & Co., 1974), p. 116.

The first Indians making contact with the English settlers and explorers in the Conway area were the Cuccoes, Wandos, Wineaus (Winyahs), Etiwans, and Sewees. The origin of the Waccamaws is under debate. Some sources believe they were living along the river of the same name, while others, quoting a 1715 government census, place them 100 miles northeast of Charleston. At that time, the Waccamaws had four villages containing 210 males and 400 females. Several writers suggest that a Siouan stock tribe called the Woccon left North Carolina around 1711-1712 and became the Waccamaw of South Carolina. It is notable that the Waccamaw appear in South Carolina historical accounts around the same time that the Woccon disappear from North Carolina records. 13

Friction arose between the Waccamaws and the British traders and this group of Native Americans was consequently eradicated in a 1720 "war" with South Carolina. There appear to have been a few Waccamaws still in the area in the 1730s and in April of 1733, Rangers on the Northern Frontier were ordered to "Observe the behavior of the Pedee and Waccamaw Indians." Mooney believed that the Waccamaw were finally incorporated with the Catawba. 15

Early white settlers to this area were initially drawn to the Waccamaw Neck area of Winyah Bay in Georgetown County to trade with the Indians. In present day Horry County, the Little River area near the North Carolina border attracted the largest number of settlers in 1720s. The inlet provided a safe harbor and a small community developed here. 16 Most of Horry County, however, remained void of white settlement until the 1730s when the first land grants were offered.

COLONY TO INDEPENDENCE: 1730-1783

KINGSTON TOWNSHIP

In an effort to attract a variety of European immigrants to South Carolina, a system of townships was created. Although the idea originated with Col. John Barnwell, hero of the Tuscarora War, it was Robert Johnson, the first royal governor of South Carolina, who proposed a plan for settlement of the frontier in 1730. The Board of Trade authorized him to survey eleven townships that would border the settled areas of the colony in order to serve as a defense against the Spanish and Indians. Located on the colony's primary rivers, each township was to contain 20,000 acres with the heads of households obtaining fifty acres for each family member. The Commons House of Assembly was to provide funds for tools, transportation, and food and quit rents would be waived for ten years.¹⁷ If a township attracted 100 families, it would be recognized as a political parish with two representatives in the Assembly and an Anglican church would be built. 18

¹³ Fredrick W. Hodge, *Handbook of American Indians North of Mexico*, Bulletin 30, Bureau of American Ethnology (Washington, DC: Smithsonian Institution, 1910), p. 887; Douglas L. Rights, The American Indian in North Carolina (Winston-Salem: J.F. Blair, 1957), p. 39.

¹⁴ Milling, James Chapman, *Red Carolinians* (Columbia: University of South Carolina Press, 1969), p. 227;

¹⁵ J. Mooney, *The Siouan Tribes of the East*, Bulletin 22, (Washington, DC: Bureau of American Ethnology, Smithsonian Institution, 1894), p. 77.

¹⁶ Goff Bedford, The Independent Republic: A Survey of Horry County, South Carolina (Conway: Horry County Historical Society, 1989), p. 18.

Walter Edgar, South Carolina, A History (Columbia: University of South Carolina Press, 1998), p. 52-53.

¹⁸ Bedford, p. 33.

Among the original townships was Kingston set on the Waccamaw River. Alexander Skene and Justice Robert Wright surveyed the area in 1732 and set the village of Kingston, later to become Conway, at its center. With a high demand for leather in Britain, the deerskin trade was a lucrative business in the early eighteenth century and Kingston was a fur trading post as early as 1720. With a natural landing for boats and a setting high off the river away from the surrounding mosquito-ridden swamps, it seemed a promising site for a new town.¹⁹

Kingston, however, was slow to develop. Unlike the area surrounding Georgetown to the south, the environment in Kingston Township was not as conducive to indigo and rice production. Immigrants were, instead, primarily self-sufficient farmers and traders. Swamps divided river communities from one another making inland travel difficult. Thirty years after its establishment, the entire township had an estimated population of only 400. The recorded population of the community of Kingston in 1757 was eighty-six men and fifty-seven male slaves.²⁰ The town only had a half dozen buildings and a collection of wharves in the 1760s and it never gained a population sufficient enough to establish itself as a parish. It was, instead, included within Prince George Winyah Parish. When circuit court districts were created in 1769, Kingston Township was included within the Georgetown District.²¹

The settlers who chose Kingston were ethnically Scotch-Irish.²² Although records do not survive, it is reputed that they established a Presbyterian church in colonial Kingston and constructed a building on Kingston Lake near present day Third Avenue. Mouzon's 1775 map, in fact, does show a church at Kingston (Figure 2). Bishop Francis Asbury noted that the structure had been repaired when he came through the area in 1795 and referred to the building at the old Presbyterian meetinghouse. Members of other denominations, namely the Methodists and Episcopalians, were using the meetinghouse at that time.²³

¹⁹ Ibid.

²⁰ J. David Utterback and Olin B. Utterback, "Architectural and Historic Survey, Horry County, South Carolina," submitted to the South Carolina Department of Archives and History, August 1988.

²¹ Catherine H. Lewis, *Horry County, South Carolina, 1730-1993* (Columbia: University of South Carolina Press, 1998), p. 20.

²² Edgar, p. 58; Rodney Oakley Gragg, *The Illustrated History of Horry County* (Myrtle Beach: Burroughs and Chapin Co.,

^{1994),} p. 17.

²³ Paul Quattlebaum, *The Kingston Presbyterian Church, Pee Dee Presbytery, Conway, South Carolina, 1858-1958* (Conway: Kingston Presbyterian Church, 1958), p. 3-6.

Figure 2 Mouzon Map, 1775, showing Kingston Township



REVOLUTIONARY WAR

Despite the fact that Georgetown, just south of Kingston on the Waccamaw River, was the center of several battles and skirmishes during the American Revolution, this inland area of South Carolina saw little fighting. Small engagements occurred in present day Horry County at Black Lake and Bear Bluff on the Waccamaw upriver from Kingston. A local militia was installed to protect the Little River and the salt works at Long Bay from potential British raids.²⁴ Planters in the Waccamaw Neck, now in Georgetown County, supplied Francis Marion with provisions throughout the war and he and his troops undoubtedly crossed through Horry County. He spent the night in Kingston as he traveled from the White Swamp in North Carolina back to Williamsburg County to attack Colonel Tarleton.²⁵ With the fall of Charleston in May 1780, Georgetown became a crucial port. The British took it a few months after Charleston, but Francis Marion seized the city less than a year later in May 1781. Marion protected Georgetown by harassing British troops who continually threatened to raid neighboring plantations. By November 1781, Georgetown and the surrounding area provided the main supplies for General Nathaniel Green and it was allowed to remain an active port.²⁶

Although a tiny settlement during the Revolutionary War, Kingston was not completely ignored by South Carolina officials. A 1783 act directed commissioners "to lay out the lots in a town in Prince George's parish by the name of Kingston, agreeable to the plan thereof." The plan then in place presumably referred to the 1732 survey of Kingston. The layout of both the 1732 and 1783 plans are unknown, however, as neither survive, but it may be assumed that they were similar and certainly included the lots already sold.²⁷

ANTEBELLUM PERIOD THROUGH THE CIVIL WAR, 1783-1865

CONWAYBOROUGH

After the Revolution more settlers moved into Kingston, which prompted the need for more governmental oversight. Kingston County was carved from Georgetown in 1785 with the village of Kingston as the seat. In 1801 residents petitioned the General Assembly to rename the district Horry to honor Brigadier General Peter Horry (1747-1815), a Revolutionary War hero who had fought under Francis Marion. They also requested that the town of Kingston be renamed Hugerborough after the prominent Huger family, but the General Assembly chose Conwayborough for Colonel Robert Conway (c. 1753-1823). Also a Revolutionary War veteran, Conway had purchased more than 3,000 acres in land grants in and around Kingston. In July 1787, he received 223 acres on the northwest side of Kingston Lake at the site of present-day Conway where he constructed his home. In addition to owning some of the town's land, Conway also happened to be the chairman of the committee who drafted the act to establish the Horry District, which perhaps explains the rejection of the name Hugerborough. He later became involved in the

²⁴ Bedford, p. 45-46; Utterback, p. 6.

²⁵ Lewis, p. 6.

²⁶ Rogers, p. 137-142.

²⁷ Lewis, p. 6-7.

governmental affairs of Conwayborough serving as brigadier general of the local militia and representing the area in the General Assembly from 1791 to 1808.²⁸

William Hemingway was employed to draw a map of the village based on existing plans. Figure 3 shows Conwayborough's 1801 plan. The town was laid out in a rigid grid pattern along the Waccamaw River and Kingston Lake. The interior lots were rectangular and roughly uniform in size. Smaller and narrower lots were set along Kingston Lake and the eastern boundary of the city. It may be assumed that these lots were to contain commercial buildings and indeed, these streets do roughly correspond to present day Main Street, Kingston Street, and Second Avenue in Conway's downtown.

The lots went on sale in 1802 and 1803.²⁹ Robert Conway reserved his homesite, lot number 135, and an additional lot for himself. His two-story home stood at the end of Main Street until the railroad came through Conway in 1887.³⁰ Deed records show that William Hemingway bought five lots in January 1803 for \$51.00. Other individuals who purchased lots in Conwayborough included Jacob Anderson (three lots), Bethel Durant (five lots), John Baxter Conway (two lots), and Thomas Crowson (two lots).31

A courthouse, which no longer stands, was constructed on Fifth Avenue, and the first session convened in 1803. Another courthouse (0011), designed by Robert Mills, was built on Third Avenue in 1824-25. It now serves as the Conway City Hall.³² A post office was also established in Conwayborough in 1807.33 The 1810 census was the first for the Horry District and the enumerator recorded 4,349 inhabitants with a black population of 33 percent.³⁴ By 1820 the population had risen to 5,025 with 1,457 slaves and twenty-five free blacks.³⁵ Horry had the lowest slave population in the state during this period as the grea's economy remained focused on subsistence farming rather than on labor intensive crops such as cotton and rice which sustained other sections of South Carolina. Conwayborough remained a small village. Robert Mills in his 1826 Statistics of South Carolina recorded about twenty to twenty-five houses in Conwayborough and approximately 100 citizens.³⁶

Horry District had very few schools in the antebellum period. Mills reported ten to fifteen private schools and six free schools within the district in 1826.³⁷ In 1831 there were only seven free schools with a total of 106 students. A group of leading citizens established Conwayborough Academy in 1857 as a private institution. It served the town's elite citizens while other children

²⁸ Lewis, p. 7, 9, 46.

²⁹ Lewis, p. 9.

³⁰ Lewis, p. 94.

³¹ Catherine H. Lewis, compiler, Horry County, South Carolina Deed Book A-1, Pleadings and Judgments, 1804-1808, Conveyances 1803-1810, 1838-1839 (Available from <www.hchsonline.org/land/deed1.html>, updated April 18, 1999, cited September 7, 2004). ³² Lewis, 1998, p. 46.

³³ Bedford, p. 55.

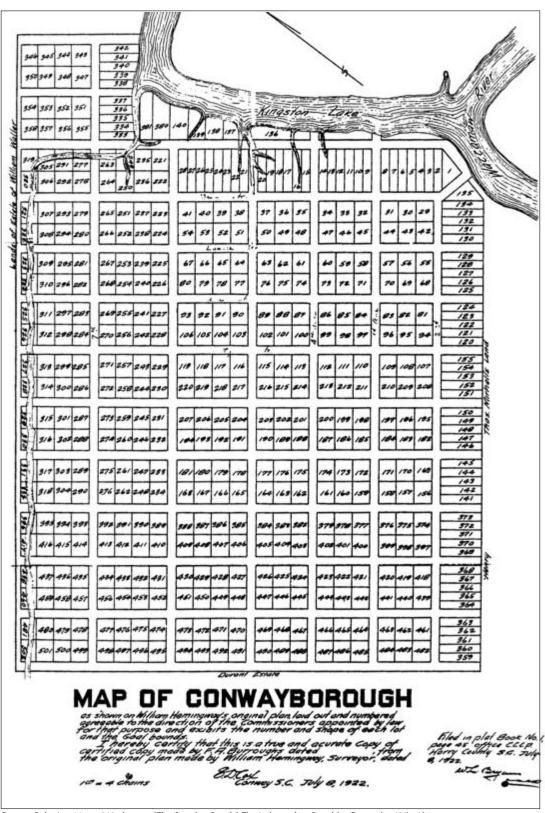
³⁴ Lewis, 1998, p. 9.

³⁵ Bedford, p. 57.

³⁶ Lewis, 1998, p. 46.

³⁷ Lewis, 1998, p. 141.

Figure 3 Map of Conwayborough, 1801



Source: Ruby Lee Moore Wachtman, "The Sawdust Road," The Independent Republic Quarterly. 4(4): 41

attended classes in the various free schools throughout the county. In the decade before the Civil War, there were between thirteen to thirty-six schools in any given year.³⁸ Although the Presbyterians established a church early in Conway's history, they were not active by 1795. In 1855 Presbyterians began to reorganize and constructed a large sanctuary adjacent to the colonial church in 1858. This building remains as one of the oldest structures in Conway (1295).³⁹ The Methodists organized a church in 1828 and built their first church building in 1844 on lots 37 and 38 in Conwayborough at the site of the present church on Fifth Avenue. While there were members of the Baptist faith in Conwayborough in the antebellum period, they did not officially organize a congregation until after the Civil War. 40

On the eve of the Civil War, Conwayborough remained a small community of 300 inhabitants with several small stores, two hotels, a blacksmith, and a few turpentine distilleries. Major buildings were the courthouse, jail, and the two churches.⁴¹

NAVAL STORES AND LUMBER INDUSTRY

The rise of the lumber industry in Horry County was directly related to one individual, Henry Buck (1800-1880), who came to this area from Bucksport, Maine in the 1820s. Although the lumber industry was certainly a viable one prior to this, it greatly expanded after his arrival. He settled on the Waccamaw River below Conway, and established sawmills at Bucksport and Bucksville. His mills grew into profitable businesses, which attracted seagoing vessels on the Waccamaw as far inland as Pott Bluff, five miles below Conway. He shipped lumber nearly around the world. By 1860, Buck was reputedly the wealthiest man in Horry County with the largest holding of slaves. 42 In that year, Horry was one of the five largest timber-producing districts in South Carolina.⁴³ Conwayborough, there was a shipyard on the north bank of the Waccamaw River as well as timber merchants who established their offices in town.⁴⁴

The vast pine forests of Horry County also provided a substantial yield of naval stores in addition to lumber. The naval stores industry became increasingly important in coastal South Carolina beginning in the 1840s when prices for tar, pitch, and turpentine were high. 45 Turpentine production involved "boxing" or cutting a cavity into a pine tree. Over the next years, the tree was "tapped" by cutting the bark above the box. The sap then ran down the tree and was collected in the box. The sap in the boxes was "dipped" or collected several times a year. The raw resin was taken in barrels to a nearby distillery and refined into turpentine and rosin.⁴⁶ Turpentine distilleries

³⁸ James S. Rogers, *The History of Horry County, South Carolina, 1850-1876* (University of South Carolina, M.A. thesis, 1972),

Quattlebaum, 1958, p. 9.

⁴⁰ Quattlebaum, 1958, p. 96-97.

⁴¹ J. Tracy Power, "Conway Multiple Property Resource Area," National Register of Historic Places nomination, 1986.

⁴² Lewis, 1998, p. 11; Bedford, p. 66-67; Hoyt McMillan, "A Brief History of Water Transportation in Horry County, South

Carolina," *The Independent Republic Quarterly* 8 (Summer 1974), p. 43.

43 Charles Joyner, "The Far Side of the Forest: Timber and Naval Stores in the Waccamaw Region," *The Independent Republic* Quarterly 18 (Fall 1984), p. 14.

McMillan, p. 43; Rogers, 1972, p. 15.

⁴⁵ Joyner, p. 13.

⁴⁶ Rov Talbert. So Much To Be Thankful For: The Conway National Bank and the Economic History of Horry County (Columbia: R.L. Bryan Company, 2003), p. 8; Charles Reagan Wilson and William Ferris, Encyclopedia of Southern Culture (Chapel Hill: University of North Carolina Press, 1989), p. 39.

began to appear across the county and by 1850 there were twelve turpentine distilleries in the Horry District.⁴⁷ Ten years later, Horry County was the top turpentine producer in South Carolina.⁴⁸

The Southern Business Directory listed five turpentine distillers in Conwayborough in 1854.⁴⁹ The Waccamaw River was an essential transportation corridor for the thriving industry with much of the trade directed to Wilmington, North Carolina, also a huge naval stores center. Conway, situated directly on the Waccamaw, shipped turpentine on rafts and pole boats from its distilleries providing a substantial economic boost to the town.⁵⁰

CIVIL WAR

Because Horry County lacked a substantial number of planters (only 5 percent of the approximately 209 slave holders owned twenty or more slaves in 1860) and remained removed from national politics, residents did not take an extreme stance on secession. It did, however, vote for a withdrawal from the Union in 1860. Delegates to the Secession Convention were Thomas W. Beaty and Benjamin E. Sessions, both of Conway, and William J. Ellis.⁵¹

Being somewhat out of the way, the county did not experience any battles during the Civil War, although various raids occurred at the salt works along the Atlantic Ocean. Late in the war, however, Confederate deserters took to hiding out in swamps of Horry County and pillaging farms to survive. Federal soldiers aboard the gunboats Mingoe and Catalpa came up the Waccamaw River to capture Confederate deserters and bushwhackers and to take the city in February 1865. They occupied several houses in Conway until the end of the war.⁵²

RECONSTRUCTION THROUGH THE GREAT DEPRESSION, 1865-1941

THE RISE OF RIVER TRAFFIC

Horry County and Conwayborough, shortened to Conwayboro prior to the Civil War, escaped much of the economic destruction felt throughout most of the South during Reconstruction. The naval stores and lumber industry were not solely dependent upon slave labor and therefore, these businesses continued to thrive during that period. At Bucksville, Henry Buck restarted his business as soon as the war was over and was operating the largest steam sawmill in South Carolina.⁵³ He also established a shipyard where large, oceangoing sailing vessels were manufactured. The 210-foot Henrietta was constructed for Captain Jonathan C. Nichols here and launched in 1875.⁵⁴

In 1870 there were six turpentine stills in the county, but ten years later, there were twenty-one and South Carolina was producing a third of the South's naval stores. The peak occurred in 1882-83

⁴⁷ Joyner, p. 13-14.

⁴⁸ Rogers, 1972, p. 17-18.

⁴⁹ Rogers, 1972, p. 15.

⁵⁰ Powers.

⁵¹ South Carolina Department of Archives and History, "Conway, South Carolina Survey," 1983; Gragg, p. 39; U.S. Census 1860.

⁵² Powers.

⁵³ Utterback, p. 8.

⁵⁴ McMillan, p. 43.

when 366,000 barrels of turpentine and rosin where exported through Charleston. Much of these products came from Horry County.⁵⁵

There was also a great boom in Conwayboro in the 1870s, which continued into the twentieth century. The lumber and naval stores industry continued to grow rapidly as did shipping and shipbuilding. Trade developed between Charleston, New York and Wilmington.⁵⁶ In 1874 there were approximately twelve general stores in Conway as well as two hotels and four doctors.⁵⁷

One of the largest mercantile firms in Conwayboro, shortened further to Conway in 1883, was the Burroughs and Collins Company. Franklin G. Burroughs (1834-1897) came to Horry County from Martin County, North Carolina prior to the Civil War. After serving in Company B of the 10th Regiment of South Carolina, Burroughs returned to Conwayboro, entered the turpentine business and became a prosperous merchant. He first partnered with B.J. Singleton and then William D. Gurganus. It was with Benjamin G. Collins (1845-1929), however, that the company reached new heights.⁵⁸ Established in 1871, Burroughs and Collins dominated the mercantile business in the town. It also operated a naval stores business along with owning large amounts of real estate totaling about 80,000 acres including most of the coastline between Little River and Murrells Inlet.⁵⁹ They built a sawmill at Snow Hill in Conway in 1874. By the following year, they were producing up to 10,000 feet of lumber per day.⁶⁰ The firm had stores, saw mills, turpentine distilleries, and cotton gins throughout Horry County.⁶¹ The largest store in Conway, known as the Gully Store, was set at the present day intersection of Ninth Avenue and Elm Street. The Gully Branch, "an impenetrable mire," ran more or less along Eighth Avenue to Kingston Lake and divided Conway into two sections. Going "over the gully" meant crossing the branch from the downtown business district to the northern edge of the city where three major roads intersected. At this crossroads, Burroughs and Collins maintained their major store along with a stable, turpentine still, copper shop, wheelwright shop and warehouses. The Burroughs family business continued to be maintained by Franklin's son, F. A. Burroughs, after his death in 1897.62

Other merchants in Conway operating around the turn of the twentieth century included G.A. Croft, John A. Mayo, George H. Dusenbury, B.R. King, M.B. Beaty, W.R. Lewis, and T.B. Gordon. 63 Dr. Evan Norton (1841-1914) was Conway's first formally trained physician and he set up a practice here in the early 1870s. He later established the Norton Drug Store on Main Street and a print shop for the newspaper. His son Jamie went on to become a local physician as well.⁶⁴

Developing steamboat traffic on the Waccamaw in the 1870s was critical to Conway's boom. Captain Thomas W. Daggett, a Civil War veteran and later state senator and assemblyman, plied a steamer known as Bull River to Conway and established a steamer line from Georgetown.⁶⁵

⁵⁷ Bedford, p. 107.

⁵⁵ Joyner, p. 13-14; Rogers, 1972, p. 50.

⁵⁶ Powers.

⁵⁸ Kathy Ropp, "F.G. Burroughs: A Conway Patriarch," *Horry Independent*, April 9, 1998; Louis A. Beaty, "Conway on the Waccamaw—1891," Horry Independent, April 9, 1998.

⁵⁹ Powers.

⁶⁰ Joyner, p. 13-14.

⁶¹ Ropp, Beaty.

⁶² Paul Quattlebaum, "Early Conway As I Knew It," *The Independent Republic Quarterly* 24 (Fall 1990), p. 25.

⁶³ Beaty.

⁶⁴ Talbert, p. 26-27.

⁶⁵ Beaty, Lewis, 1998, p. 116.

Burroughs and Collins created their own steamer line in 1882 when they purchased the steamboat Juniper. The company operated the Waccamaw Line for almost forty years carrying passengers as well as freight.⁶⁶ In 1888-89, their vessels transported 65,502 barrels of naval stores and 7,290 bales of cotton as well as a variety of miscellaneous goods from Conway.⁶⁷

Keeping the river safe for navigation was a constant challenge. In 1881 jetties were constructed at shoaled areas along the river to provide for swift navigation. The Rivers and Harbor Act of June 1884 authorized the maintenance of the Waccamaw River for navigation to Conway. This legislation provided for clearing the river of fallen trees, logs, and other obstructions. The Army Corps of Engineers began dredging and straightening the river in 1909 and work continued through the 1930s.⁶⁸

Traffic on the Waccamaw became even heavier when the Burroughs and Collins Company reactivated the old shipyard on Kingston Lake in order to repair vessels. They soon began constructing their own steamboats. Six freight and tug boats were assembled by Burroughs and Collins including the 125-foot F.G. Burroughs built in 1898. Across the lake on the Conwayboro side, there was another shipyard often referred to as the "government boatyard" because it was used primarily to repair government owned vessels, namely snag boats, dredges and supply boats. The Waccamaw Line continued transportation until 1919 when overland transportation became more accessible and cheaper. Other steamers, however, plied the river to Conway from Georgetown into the 1920s.⁶⁹ In fact, a 1922 Conway Chamber of Commerce brochure boasted tri-weekly boat service between Conway and Georgetown.⁷⁰

After the Civil War, freed slaves established several churches and schools in Conway. William Henry Jones founded Bethel African Methodist Episcopal Church just after the war ended. The church began in a wooden structure, but its present home is a brick church at the corner of Racepath Avenue and Smith Street (0954). It became the center of the African American community in this section of Conway. Also in this neighborhood is Cherry Hill Baptist Church, which was organized in 1884 by Reverend B.J. Brown. The Freedman's Bureau constructed a 25′ x 40′ wooden building for use as a school for the freed blacks. It, too, was located on Racepath. Another black school in Conway was the Whittemore Academy named for Benjamin F. Whittemore (1824-1894), a Methodist minister who moved to Darlington, South Carolina from Massachusetts after the Civil War to work for the Freedman's Bureau. His particular focus was on the establishment of schools for African Americans. He served in the U.S. House of Representatives from 1868 to 1870 and his district included Horry County. The Whittemore Academy was located on Fifth Avenue in the former Conwayborough Academy building. It was later moved to Race Path Avenue and then to U.S. 378 or Potato Ferry Road in 1936 when a new building was constructed.

⁶⁶ Gragg, p. 55.

⁶⁸ McMillan, 1974, p. 42-48.

⁶⁷ Beaty.

⁶⁹ McMillan, 1974, p. 42-48; Gragg, p. 55.

⁷⁰ Conway Chamber of Commerce, *Conway, South Carolina* (Greenville: Peace Printing Company, 1922), p. 11.

⁷¹Horry Independent, "Several Conway Churches Over 100," April 9, 1998.

⁷² Ruby Lee Wachtman, "The Freedman's School," *The Independent Republic Quarterly* 9 (Summer 1975), p. 21-22.

⁷³ U.S. Congress, "Whittemore, Benjamin Franklin, 1824-1894," *Biographical Directory of the United States Congress* (Available from http://bioguide.congress.gov, cited September 13, 2004); Bedford, p. 87-88.

⁷⁴ Etrulia P. Dozier, "Whittemore High School," *The Independent Republic Quarterly* 2 (Fall 1968), p. 21-22; Bedford, p. 108.

The private school, Conwayborough Academy, had ceased operations during the Civil War, but was revived by Franklin Burroughs in 1877. A new school building was constructed on Main Street and Lakeside Drive. Known as Burroughs School, it operated as a private school until 1898 when a statewide law allowed for school taxes.⁷⁵ The Burroughs School moved to the present building (0004) on Main Street and Ninth Avenue in 1905.76

THE RAILROAD AND CONWAY'S INCORPORATION

While Conway prospered, Horry County was struggling. Farmers needed an avenue to move their agricultural products and turpentine to markets and although the Waccamaw River was a reliable source of transportation, it was not readily accessible to everyone. A railroad was needed to open the county up to new economic opportunities.

The Chadbourn Lumber Company of Chadbourn, North Carolina, built a railroad into Horry County to haul timber. The line crossed the North Carolina line at Tabor City and threaded south through Loris and Sanford (now Allsbrook) roughly paralleling today's U.S. 701. The tracks entered Conway in December 1887 and ran down the middle of Main Street to its terminus at the Waccamaw River. Known as the Wilmington, Chadbourn, and Conway Railroad, it linked Conway to larger markets.⁷⁷ With the railroad also came the telegraph, which further connected Conway with the rest of the nation. Conway now became increasingly oriented to Marion to the west and Wilmington to the north.⁷⁸

Conway experienced some growth in the late nineteenth century as the result of the steamboat lines and the railroad. Its population rose from around 500 in 1874 to 705 in 1900 and the town was incorporated in 1898.⁷⁹ The first mayor of the town, attorney Cephus Perry Quattlebaum (1851-1929), came to Conway in 1876 from Lexington County. Playing an active role in Conway's political scene, Quattlebaum was bestowed the title of aide-de-camp to Governor Wade Hampton with the rank of lieutenant colonel. Known as Colonel Quattlebaum through the end of his life, he continued to practice law in Conway and maintained an office on Main Street. The office was moved to its present location on Third Avenue across from Kingston Presbyterian Church around 1900. The building (0014) now serves as the Conway Visitor Center.⁸⁰

Between 1900 and 1910, Conway truly began to boom with a population increase nearly 75 percent.⁸¹ (see Table 1). This growth spurred construction of many new storefronts downtown. Most of the historic district on Main Street was constructed around the turn of the twentieth century. The third Horry County Courthouse was completed in 1908 on a square four blocks from Conway's downtown. Its unusual location in the "suburbs" stretched the commercial district westward along Third and Fourth Avenues. New businesses and stores never seen before in Conway opened such as Dr. W. E. McCord's dental practice, R.K. Gasque's photography studio, and the Conway Iron Works, which functioned as a repair and machine shop. Another drugstore, the Conway Drug

⁷⁵ Lewis, 1998, p. 146.

⁷⁶ Ben Burroughs and Greg Martin, "A Guide to Conway's Historical Trail," 1985.

⁷⁷ Powers; Hoyt McMillan, "A Brief History of Commercial Railroads in Horry County," *The Independent Republic Quarterly* 19 (Summer 1985), p. 32.

⁷⁸ Talbert, p. 5-6.

⁷⁹ Utterback, p. 12.

⁸⁰Horry Independent, "C.P. Quattlebaum was the First Mayor of Conway," April 9, 1998. 81 Talbert, p. 84.

Company, appeared and Hal L. Buck Company constructed a large building on the corner of Third and Main Streets in 1903 for use as a general store. 82 A movie theater opened in 1910.83 Neighborhoods also grew with new houses constructed north and west of the downtown.

Table 1. Conway Population, 1890-1940

Year	Conway	Percentage
	Population	Increase
1890	677	
1900	705	4.1%
1910	1,228	74.2%
1920	1,969	60.3%
1930	3,011	52.9%
1940	5,066	68.2%

Source: Community Planning Division, South Carolina State Development Board, 1969.

With economic growth came the establishment of banks in Conway. The first was a branch of the Bank of the Carolina, which began in Florence. The Conway branch opened in 1891, in C.P. Quattlebaum's law office on Main Street.⁸⁴ The bank, however, did not survive the Panic of 1893 and closed its doors less than two years later.⁸⁵ The first locally owned banking institution, the Bank of Conway, began business in May 1893. Its Board of Corporators included B.G. Collins, Evan Norton, John A. Mayo, W.R. Lewis, Robert B. Scarborough, and J.A. McDermott, all leading merchants and professionals in Conway. This bank also operated out of C.P. Quattlebaum's law office until a new brick bank building was constructed on the corner of Fourth and Main Streets in 1897.⁸⁶

With a capital of \$25,000, the Bank of Horry was established in Conway in 1903 under the direction of Robert B. Scarborough (1861-1927). Scarborough opened a law office in Conway in 1888 and became active in politics serving in the South Carolina senate in 1897 and 1898, as Lieutenant Governor in 1899, and as U.S. Congressman from 1901-1905. Other officers in the Bank of Horry included Henry Lee (Hal) Buck, son of lumber tycoon Henry Buck, George J. Holliday, W.R. Lewis, W.A. Johnson, and William A. Freeman. The Bank of Horry constructed a new building on Main Street complete with a state of the art safe and vault, a rarity among smaller banks during this period.⁸⁷

A number of mergers and additions occurred in Conway's banking industry in the 1910s. The Bank of Conway nationalized in 1910 and split into the First National Bank of Conway and the

⁸³ Talbert, p. 103.

⁸² Talbert, p. 71.

⁸⁴ Talbert, p. 14-15.

⁸⁵ Talbert, p. 18-19.

⁸⁶ Talbert, p. 20-21, 52.

⁸⁷ Talbert, p. 62-64; U.S. Congress, "Scarborough, Robert Bethea, 1861-1927," *Biographical Directory of the United States Congress* (available from http://bioguide.congress.gov, cited September 13, 2004).

Conway Savings Bank, which continued to make real estate loans.⁸⁸ Farmers and Merchants Bank of Conway opened in 1913 on Third Avenue, but closed in 1916.89 A year later the Bank of Horry and First National merged under the name Conway National Bank. 90 The Peoples National Bank was chartered the same year. 91 In 1919 the Burroughs Bank and Trust Company opened, but sold to the Conway National Bank after five years of operation. 92

With the town's population growth came a need for improvements to Conway's infrastructure and public services. Conway's first telephone company opened in 1904.⁹³ Addie Burroughs, Franklin Burrough's widow, donated six acres for the creation of Lakeside Cemetery along Kingston Lake in the same year. It became the sole burial ground for whites in Conway. Black residents were buried in a separate cemetery.94 Electricity came to Conway in 1907 when Paul Quattlebaum, son of Conway's first mayor and state senator, organized the Conway Light and Ice Company. Only twelve streetlights on Main Street operated originally, but eventually the entire town received power. 95 Other physical improvements appeared including cement sidewalks along Main Street from the Burroughs School through the downtown in 1910 and more paved streets. 66 The county had two newspapers, the Horry Herald and The Field. The Herald began weekly circulation in 1886 with physician and pharmacist, Dr. Evan Norton serving as editor. 97 The Field was in operation by 1903. 98 Dr. H.H. Burroughs (1874-1926) established a hospital in the old Burroughs and Collins Gully Store at Ninth and Elm Streets in 1913. Dr. Henry L. Scarborough (1886-1945), son of Robert B. Scarborough, ran a clinic and operating facility during this period at Sixth and Elm streets. 99

The rail line was also extended. Envisioning a beach resort within the company's oceanfront holdings, the Burroughs and Collins Company constructed another track from Conway to Pine Island near present-day Myrtle Beach in 1900. Known as the Conway and Seashore Railroad, it provided a guick route to the soon to be developed oceanfront. It was not until 1904 that a drawbridge was constructed across the Waccamaw River to link the two lines. In that year, the name of the railroad was changed to the Conway, Coast and Western Railroad and it was extended to Aynor in the northwestern section of Horry County. 100 The Atlantic Coastline Railroad bought both lines and installed heavier rails in 1911 to keep pace with the coastal development. Trains left Conway twice a day for Myrtle Beach. 101 The burgeoning resort area received even more momentum when Simeon B. Chapin, a Chicago businessman, and the Burroughs and Collins

88 Talbert, p. 110.

⁸⁹ Talbert, p. 131.

⁹⁰ Talbert, p. 125.

⁹¹ Talbert, p. 127.

⁹² T.L. Benson, "Horry Banks, 1907-1963," *The Independent Republic Quarterly* 2 (Spring 1968), p. 11.

⁹³ Talbert, p. 72.

⁹⁴ The Independent Republic Quarterly, "Lakeside Cemetery," 9 (Spring 1975), p. 17-18.

⁹⁵ Lewis, 1998, p. 168; Bedford, p. 126.

⁹⁶ Talbert, p. 86.

⁹⁷ Talbert, p. 3.

⁹⁸ Talbert, p. 114.

⁹⁹ Lewis, 1998, p. 165-167.

¹⁰⁰ Powers.

¹⁰¹ Talbert, p. 101.

Company formed Myrtle Beach Farms in 1912 to develop the farming industry in the area. Rail cars brought passengers to the beach and returned to Conway with produce and timber. 103

Horry County claimed only nineteen of the 5,355 cars registered in South Carolina in 1911. Just a few years later, however, there were enough motorists in Conway to require a mechanic and a gas station. Thomas J. Bell opened the B.B. Motor Company on Fourth Avenue in 1913. Most roads in Conway and throughout Horry County, however, remained unpaved. A steel, swing truss bridge was built by the Southern Bridge Company of Birmingham, Alabama in 1912 over the Waccamaw River about 1,600 feet upstream from the railroad bridge. It was not until a year later that the road was paved on the opposite side of the river to Socastee and then to Myrtle Beach. 105

TURPENTINE TO TOBACCO

By the end of the nineteenth century much of the virgin stands of timber were gone and the naval stores industry waned. 106 Many foresters packed up their trade and moved south to Georgia where the trees stood untapped. 107 Horry County residents looked for another cash crop. There was some interest in cotton as well as truck farming, but neither provided the yields witnessed in other sections of the state. Tobacco seemed to be the answer. Frank M. Rogers on his farm near Black Creek reputedly first grew it in Horry County in the mid-1880s. By the late 1890s, extraordinary profits were made in tobacco. Many farmers, in fact, made more money on tobacco than they did on naval stores. Wanting to cash in on the market, Conway opened the Horry Tobacco Warehouse on July 27, 1899. Established by Colonel D.A. Spivey (1868-1945) and managed by John E. Coles, the 9,600-square foot building on Fourth Avenue and Laurel Street was an instant success with \$6,000 handed out to buyers on opening day. Spivey was the cashier at the Bank of Conway and later went on to serve as mayor of Conway (1901-03) and in the South Carolina House in 1904 and 1906 and the South Carolina Senate 1908, 1910, 1924, and 1926. 108 Bolstered by the achievements of the first warehouse, a second tobacco market opened the following season. 109

Tobacco remained the dominant crop in Horry County in the 1910s, and it experienced another boost in 1919 when the boll weevil entered the county spelling the end to any serious cotton production. ¹¹⁰ By 1920, there were three major tobacco warehouses in Conway with another under construction: Horry on Fourth Avenue and Laurel Street; Planters on Fourth Avenue and Elm Street, and Farmers located directly across from Planters on Fourth Avenue. The fourth warehouse was under construction on Laurel Street near Fourth Avenue. ¹¹¹ In the 1920s, the county produced an average of 15 million pounds of tobacco of which 4 million were sold on the Conway market. ¹¹²

¹⁰² Talbert, p. 103.

¹⁰³ Gragg, p. 62.

¹⁰⁴ Talbert, p. 93-94.

¹⁰⁵ Talbert, p. 99-100.

¹⁰⁶ Lewis 1998, p. 189.

¹⁰⁷ Joyner, p. 14.

¹⁰⁸ Talbert, p. 53-54, 76.

¹⁰⁹ Talbert, p. 55, 63.

¹¹⁰ Talbert, p. 147.

Sanborn Fire Insurance Company, "Conway, South Carolina," 1920.

¹¹² Conway Chamber of Commerce, p. 9.

Despite the loss of the naval stores industry, the lumber business still remained somewhat viable and several manufacturing companies opened in Conway around the turn of the twentieth century. The Conway Lumber Company began in 1902 at the foot of Laurel Street on the Waccamaw River. Initially operated by D.W. Raper, it was purchased by the Wilson Brothers Lumber Corporation of Pittsburgh, Pennsylvania in 1906. Manager H.W. Ambrose expanded it into one of the largest mills in South Carolina with a daily output of 100,000 feet in the 1920s. At peak capacity, the mill employed 300 to 400 men. Although some logs were rafted down the Waccamaw, most were now brought by rail. 113 C.F. Hoag & Sons established a crate and basket factory around the same time. 114 The Veneer Manufacturing Company, established in 1918, was one of only a few mills in the United States devoted to the production of three-ply boxes. The W.H. Winbourne Company opened in 1922 and manufactured pine and cypress doors, screens and windows. 115

THE 1920s

The population of Conway had climbed to 1,969 by 1920. 116 Sanborn fire insurance maps show a healthy downtown commercial district with eight grocery stores, ten dry goods stores, three barbers, three drug stores, two hardware stores, a millinery, a cobbler, a jeweler, a five-and-dime store, three hotels, a 300-seat theater on Main and Fourth Streets along with several other businesses (Figure 4).

The Conway Chamber of Commerce officially formed in February 1920 with thirty-nine businesses and individuals enrolling. The group's initial projects involved seeking aid from the Carnegie Foundation for a library, pushing for better rail service, especially to Myrtle Beach, and working with government officials on the Intracoastal Waterway project, which ultimately bypassed Conway. The Chamber also had a hand in expanding the high school, establishing a bus line from Conway to Marion, and turning the electricity on during daylight hours. 117

Conway completed the paving of many of its streets in 1927, having passed a road bond bill the previous year. With more than ten trains a day running down the center of Main Street, Conway's downtown was choked by the rail traffic. After a lengthy court battle with Atlantic Coastline, the tracks were finally removed in 1928 and reoriented to the east side of the city. The original depot (0417) was moved to the opposite side of Kingston Lake and remains there today. 118

¹¹³ Elizabeth Ambrose Jones, "Conway Lumber Company: The Big Mill," The Independent Republic Quarterly 2, Spring 1968, p. 17-18. 114 Talbert, p. 70.

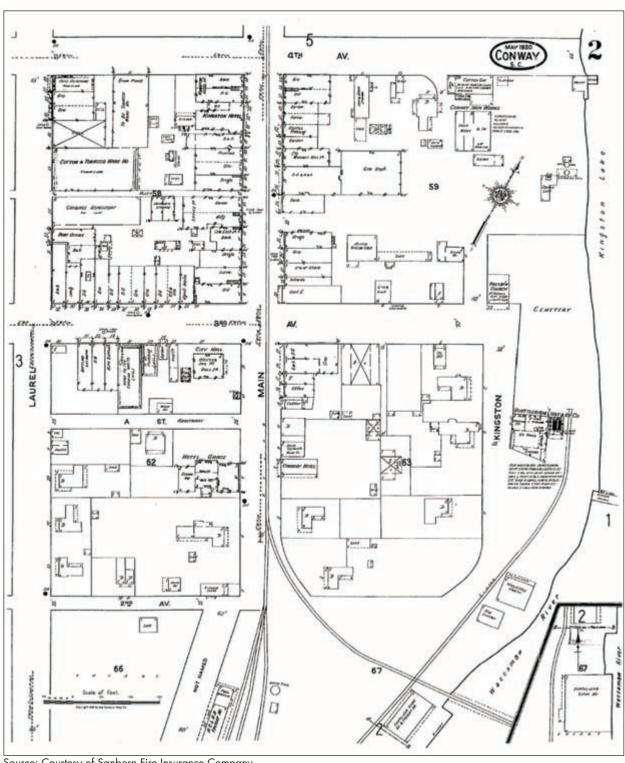
Conway Chamber of Commerce, p. 11; Sanborn Fire Insurance Company, "Conway, South Carolina," 1930.

¹¹⁶ Talbert, p. 155.

¹¹⁷ Talbert, p. 158-159.

¹¹⁸ Talbert, p. 184.

Figure 4 Conway's Commercial District, 1920



Source: Courtesy of Sanborn Fire Insurance Company

New neighborhoods were laid out to the west of the city; Rufus G. Melson developed the largest. 119 The African American residents of Conway lived primarily in the Racepath Avenue neighborhood where there were businesses, religious, and social organizations. George H. Latimer opened the first black funeral home in Conway in 1924 on Racepath Avenue. It was moved to Highway 378, then known as Potato Bed Ferry Road, in 1945. 120 The Horry County Colored Hospital and Training School opened in 1926 to serve African American patients and train nurses. With help from the Duke Endowment, a new hospital for blacks and whites was constructed on Ninth Avenue in 1930.¹²¹ The three-story, brick building had beds for thirty-one patients, an x-ray room, operating rooms, and a nursery. 122

Myrtle Beach continued its rise in popularity when John T. Woodside purchased 65,000 acres of Myrtle Beach Farms in 1926 and instituted his plan to create a world-class resort. His elegant Ocean Forest Hotel and accompanying 27-hole golf course was designed to bring glamorous auests, but the stock market crash of 1929 caused Woodside to fall short of his goal. 123

THE GREAT DEPRESSION

Agricultural prices had been depressed in South Carolina prior to the 1929 crash. Between 1920 and 1925, Horry County's farming and livestock business was slowly decreasing. A catastrophic flood in the fall of 1928 left many farmers destitute and although there was a record tobacco crop that year, prices were low. The 1930 tobacco market was the worst on record and in 1931 only two of Conway's four warehouses opened. In the first four months of 1931, the local Red Cross gave aid to over fifty poor families. 124

Many of the Horry County banks located in the outlying towns closed. The Conway National Bank, Conway Savings, and Peoples National, however, remained open through the early crisis years of the Depression, a remarkable feat considering that four-fifths of the nation's banks shut their doors. The Conway Savings Bank merged with Conway National in January 1934. 125

The Depression brought considerable loss to the lumber industry. The Conway Lumber Mill slowed operations and sought help under the National Recovery Act for a period of time. Although it never shut down, parts of the mill were closed. With deforestation and the move to better and more expensive equipment, the mill shut down completely in 1944.126 The Veneer Manufacturing Company, later known as Stilley Plywood, however, remained viable in 1930 and opened a second plant near Conway. The original facility was located east of town across the Waccamaw River, while the other was north of Twelfth Avenue. Both of these plants continued to operate into the mid-twentieth century. 127

¹¹⁹ Horry Herald, "Progress in Conway Suburb," June 4, 1925.

¹²⁰ Etrulia P. Dozier, "The Latimer Funeral Home: Its Beginning and Growth," The Independent Republic Quarterly 9 (Fall 1975), p. 18.

¹²¹ Lewis 1998, p. 165-167.

¹²² Talbert, p. 183.

¹²³ Gragg, p. 69.

¹²⁴ Talbert, p. 185-186.

¹²⁵ Talbert, p. 208.

¹²⁶ Jones, p. 19.

¹²⁷ Sanborn Fire Insurance Company, 1930, 1938, 1949.

Despite the initial downturn, tobacco remained the largest crop in Horry County during the Depression. New Deal agricultural programs and legislation boosted tobacco prices, so that by 1935, prosperity was returning to Horry County and the first county fair was held since World War I. By March 1936, there were no empty stores in Conway to rent. The population rose from 3,011 in 1930 to 5,066 in 1940 and the town was growing northward. The 1938 Sanborn map shows annexation of the neighborhoods between Twelfth and Sixteenth Avenues.

Conway and Horry County were the recipients of several Depression era relief projects including a Civilian Conservation Corps (CCC) state park south of Myrtle Beach and the Intracoastal Waterway, which opened in 1939. The Works Progress Administration (WPA) was involved in several schools and the creation of a library in Conway, which opened in 1938 in the city hall. The post office, which now houses the Horry County Museum (0571), was also constructed during this period on Main Street and Fifth Avenue. 132

Construction of the bridge over the Waccamaw River at the end of Main Street began in 1937. Designed to accommodate the growing volume of traffic from Conway to Myrtle Beach, the new bridge replaced an inadequate one-lane structure. A crowd of 15,000 attended the official opening of the "handsome new bridge" in April 1938. A hard surfaced road was built from the bridge and paralleled the railroad tracks from Conway to Myrtle Beach, replacing the circuitous route through Socastee. 134

Recreational opportunities also began to appear in Conway in the 1930s. Benjamin G. Collins gave Conway nine acres to create Collins Park on Sixteenth Avenue and Main Street. The 1930 Sanborn map shows a miniature golf course on Main Street between Fifth and Sixth avenues at the site of Spivey Park.

White students continued to attend school at the Burroughs School, also known as the Conway Graded School on Main Street, and the Conway High School located on Laurel Street and built around 1930. A new school for African American children was constructed in 1936 on Potato Bed Ferry Road in the growing Grainger-Whittemore neighborhood. The Whittemore School consisted of two frame, one-story structures, but grew into a large, multiple building campus by the 1950s. 136

WORLD WAR II TO THE PRESENT, 1941-2005

Like many other communities in the South, military installations were established in Horry County during World War II. Infantrymen took over the CCC facility at Myrtle Beach State Park in

¹²⁹ Talbert, p. 214.

¹³¹ Bedford, p. 137.

¹²⁸ Talbert, p. 209.

Community Planning Division, "Economy and Population—Conway, South Carolina," South Carolina State Development Board, 1969, p. 56; Sanborn Fire Insurance Company, 1938.

¹³² Talbert, p. 212; Gragg, p. 78.

¹³³ Greg Martin, Ben Burroughs, Connie Kincaid, Henry Burroughs, Jr., "Waccamaw River Memorial Bridge," National Register of Historic Places nomination, 1994.

¹³⁴ Gragg, p. 77.

¹³⁵ Talbert, p. 213.

¹³⁶ Sanborn Fire Insurance Company, 1938; Etrulia P. Dozier, "Conway Negro Schools," *The Independent Republic Quarterly* 2 (Fall 1968), p. 21-22.

February 1941. Here the Army Air Corps trained more than seventy squadrons. The government also acquired 100,000 acres from 300 different landowners for a bombing range between the Intracoastal Waterway and Highway 90. The northern border of the range was just southeast of Conway. There were also two prisoner of war camps in Horry County, with one located just outside of Conway in Adrian. The prisoners worked in the timber industry and tobacco fields. 137 Housing became scarce and Conway and Myrtle Beach were under rent control. 138

The post World War II period brought significant change to Conway. The population continued to grow (see Table 2) and Conway spread westward with new businesses opening along Third and Fourth Avenues in the late 1940s. Neighborhoods were also plotted to the west and north of the city. 139 The 1949 Sanborn shows that the city limits encompassed neighborhoods west of Highway 378.

Table 2. Conway Population, 1940-2000

Year	Conway	Percentage
	Population	Increase
10.10	7.000	
1940	5,066	
1950	6,073	19.9%
1960	8,563	41%
1970	8,151	-4.8%
1980	10,240	25.6%
1990	9,819	-4.1%
2000	11,788	20.1%

Source: Office of Research and Statistics, S.C. State Budget and Control Board, 2004.

The Army airfield was reactivated during the Korean War in 1954 as the Myrtle Beach Air Force Base and the facility became the county's biggest employer. 140 Coastal Carolina Junior College opened the same year with fifty-three students. Sponsored and supported by the College of Charleston, Coastal Carolina first held classes in Conway High School. After the College of Charleston completed their two-year commitment, Horry County residents voted for a tax increase to fund the junior college making it the first tax supported junior college in South Carolina. In 1960 the junior college became a regional branch of the University of South Carolina and a campus was constructed on land donated by the Burroughs Timber Company and the International Paper Company. Set on US 501 between Conway and Myrtle Beach, it was able to serve a wide area and by 1974, Coastal Carolina was a four-year institution. There were more than 4,000 students in 1990 and it became an independent university in 1993.¹⁴¹ In addition to Coastal

¹³⁷ Talbert, p. 218; Gragg, p. 87, 90.

¹³⁸ Talbert, p. 220.

Horry Herald, "Conway City Spreads Out Many Directions," January 10, 1952.

¹⁴¹ Carrie Cerny, "Coastal Carolina Began as a Local Dream," *Horry Independent*, April 9, 1998, p. 61-62.

Carolina University, Conway is also home to the main campus of the Horry-Georgetown Technical College, which opened in 1965. 142

Myrtle Beach continued to expand in the post World War II period. To ease traffic congestion in Conway, a new divided highway, bypassing downtown Conway was constructed in 1959 on U.S. 501 around the city.¹⁴³ Additional infrastructure was also needed in the county, and the Grainger Power House, located just south of Conway, opened in 1966 with two coal-fired units producing 170 megawatts of electricity per hour. Named for Dolphus M. Grainger, who was involved in Horry County's rural electrification program in the 1940s, the power station is operated by Santee Cooper, but owned by Central Electric Power Cooperative of Columbia.¹⁴⁴

While tobacco remained the largest business in Horry County well into the second half of the twentieth century, tourism also gained a stronghold in the late 1960s. The Myrtle Beach area with its seashore and golf courses attracted thousands of visitors each year and by 1971 tourism had surpassed agriculture in the county's economic base. The rural population, consequently, began a steady decline, which may explain the drop in Conway's population between 1960 and 1970. Horry County, however, experienced a 105.8% population growth between 1970 and 1990 making it the fastest growing county in South Carolina during that period. Conway again faced a drop in population between 1980 and 1990 due to a slowing of the economy and the closing of the Myrtle Beach Air Force base in 1993. Tourism overtook agriculture as South Carolina's number one industry by 1990 and in 2001 the last tobacco market in Conway closed.

Today Conway has a population of over 12,000. The city has put tremendous effort in recent years in restoring their downtown commercial center and the riverfront along the Waccamaw. The Conway Downtown Historic District, consisting of Main Street and sections of Third and Fourth Avenues was listed on the National Register of Historic Places in 1994. The Conway Main Street USA program was founded in 1986 and has drastically reduced building vacancies. According to their website, "private reinvestment has topped 18 million dollars, over 190 businesses have been gained, over thirty-five businesses have expanded, and hundreds of new jobs have been created." The Conway Main Street program has been named one of the top twenty-five revitalization programs in the nation and has received numerous awards from various state agencies and organizations. 148 A drive to improve Conway's most scenic and historically important natural feature—the Waccamaw River—began in 1987 with the creation of the Waccamaw Riverfront District. The river area now contains a public park with paved walking paths, a marina, condominiums, a bed and breakfast and the restoration of the Waccamaw Line warehouses. 149 The city of Conway is also dedicated to the preservation of its trees through local designation and protective ordinances. The thick tree canopy is a distinctive feature of the city and also has historical associations as the precedence of protecting the area's trees dates back to the 1780s. 150

¹⁴² Talbert, p. 24.

¹⁴³ Myrtle Beach Sun, "New Freeway Between Conway and Myrtle Beach Complete," January 31, 1959.

¹⁴⁴ Santee Cooper, "Grainger Power House Tour," Available from <www.santeecooper.com> (cited August 15, 2004).

¹⁴⁵ Talbert, p. 240; Gragg, p. 94.

¹⁴⁶ City of Conway, "Conway Comprehensive Plan," 1997.

¹⁴⁷ Talbert, p. 250.

¹⁴⁸ Conway Main Street USA, "Making Downtown Come Alive," Available from <www.conwaymainstreet.com> (cited September 14, 2004).

¹⁴⁹City of Conway 1997, p. 25-26.

¹⁵⁰ City of Conway, "Protecting Conway's Oldest Citizens, The City of Conway, SC, Tree Protections Ordinance," brochure, n.d.

City officials and local residents clearly recognize the unique character and landscape of Conway and are taking the necessary steps to ensure its continued success.

V. BIBLIOGRAPHY

PRIMARY SOURCES

Beaty, Louis A. "Conway on the Waccamaw—1891." Horry Independent. April 9, 1998. Reprinted from <i>The World</i> , 1891.
Brockington, Cynthia. Conway, SC. Unrecorded interview with author. November 10, 2004.
Burroughs, Ben. Conway, SC. Unrecorded interview with author. January 21, 2005.
Chambless, Helen. Jacksonville, NC. Unrecorded telephone interview with author. November 1, 2004.
City of Conway, Planning Department. "Protecting Conway's Oldest Citizens, The City of Conway, SC, Tree Protection Ordinance." Brochure, n.d.
"Conway Comprehensive Plan." 1997.
Community Planning Division. "Economy and Population—Conway, South Carolina." Columbia: South Carolina State Development Board. (On file, South Caroliniana Library, University of South Carolina), 1969.
Conway Chamber of Commerce. <i>Conway, South Carolina</i> . Greenville, South Carolina: Peace Printing Company, 1922.
Conway Main Street USA. "Making Downtown Come Alive." Available from: www.conwaymainstreet.com . [cited September 14, 2004].
Creel, Johnny S. Conway, SC. Unrecorded interview with author. November 4, 2004.
Farmer's Day Association. "Our Town: Conway, South Carolina," 1939.
Horry County Register of Deeds. Various Deed Books. Horry County Courthouse, Conway, SC.
Horry County Probate Court. Various estate packages. Horry County Courthouse, Conway, SC.
Horry Herald. "Hiland—The New Town: New Suburban Town in Western Conway," June 6, 1907.
"The Building Industry." February 25, 1909.
"Large Brick Warehouse." March 25, 1915.
"Building has Struck Conway." January 18, 1923.
"Progress in Conway Suburb." June 4, 1925.

- "Town Gets Beautiful Park Site: Memorial to Lake B.G. Collins." February 7, 1935. "Great Changes Making for Important Corner." October 16, 1947. "Conway City Spreads Out Many Directions." January 10, 1952.
- Kelly, Anthony. Baltimore, MD. Unrecorded telephone interview with author. January 20, 2005.
- Lewis, Catherine H., compiler. Horry County, South Carolina Deed Book A-1. Pleadings and Judgments, 1804-1808. Conveyances 1803-1810, 1838-1839. Available from: <www.hchsonline.org/land/deed1.html>. [Updated April 18, 1999; cited September 7, 2004].
- McMillan, Susan Hoffer. Conway, SC. Unrecorded interview with author. November 15, 2004.
- Myrtle Beach Sun. "New Freeway Between Conway and Myrtle Beach Complete." January 31, 1959.
- News and Courier. "Paul E. Sasser," obituary, November 10, 1962.
- Quattlebaum, Paul. "Early Conway As I Knew It." The Independent Republic Quarterly. 24(4) (Summer 1990): 25-28. Original speech delivered in 1954.
- Reddick, Sylvia Cox. Conway, SC. Unrecorded telephone interview with author. November 15, 2004.
- Sanborn Fire Insurance Company. "Conway, South Carolina." Maps. 1920, 1930, 1938, 1949.
- South Carolina Magazine. "Conway and Horry County," 1945.
- South Carolina State Budget and Control Board. "South Carolina Population Reports." Office of Research and Statistics. Available from: http://www.ors.state.sc.us. [cited September 15, 2004].
- Sparks, Nita. Conway, SC. Unrecorded telephone interview with author. January 20, 2005.
- U.S. Census. Population Schedules. 1860, 1910.
- White, John. CSX, Jacksonville, FL. Unrecorded telephone interview with author. January 5, 2005.
- Wilson, Leslie. Conway, SC. Unrecorded interview with author. November 1, 2004.

SECONDARY SOURCES

- Bedford, Goff. The Independent Republic: A Survey of Horry County, South Carolina. Conway: Horry County Historical Society, 1989.
- Benson, T.L. "Horry Banks, 1907-1963." The Independent Republic Quarterly. 2(2) (Spring 1968): 10-11.
- Burroughs, Ben and Greg Martin. "A Guide to Conway's Historical Trail." Brochure, 1985.

- Cerny, Carrie. "Coastal Carolina Began as a Local Dream." Horry Independent. April 9, 1998.
- City of Wilson, North Carolina. "Wilson Historic Preservation: Architects Active in Wilson." Available from www.wilsonnc.org [cited March 4, 2005].
- Cole, Cynthia. "Burroughs Graded School," National Register of Historic Places nomination, 1983.
- Dozier, Etrulia P. "Conway Negro Schools." The Independent Republic Quarterly. 2(4) (Fall 1968): 21.
- "Whittemore High School." The Independent Republic Quarterly. 2(4) (Fall 1968): 21-22.
- "The Latimer Funeral Home: Its Beginning and Growth." *The Independent Republic Quarterly.* 9(4) (Fall 1975): 18-19.
- Edgar, Walter. South Carolina: A History. Columbia: University of South Carolina Press, 1998.
- Elling, Rudolph E. and Gayland B. Witherspoon. *Metal Truss Highway Bridge Inventory*. Clemson University, 1981.
- Gragg, Rodney Oakley. *The Illustrated History of Horry County*. Myrtle Beach: Burroughs and Chapin Company, Inc., 1994.
- Hodge, Fredrick W. Handbook of American Indians North of Mexico. Bulletin 30. Washington, DC: Bureau of American Ethnology, Smithsonian Institution, 1910.
- Hoffman, Paul E. "Legend, Religious Idealism, and Colonies: The Point of Santa Elena in History 1552-1566." South Carolina Historical Magazine 84(2) (1983): 59-71.
- Holmes, Hal B. "A History of Doctors of Conway Hospital and Horry County." *The Independent Republic Quarterly.* 2(2) (Spring 1968): 15-17.
- Horry Independent. "C.P. Quattlebaum was the First Mayor of Conway," April 9, 1998.
- _____. "Several Conway Churches Over 100," April 9, 1998.
- Independent Republic Quarterly. "H.P. Little." October 1975, p. 19.
- _____. "Lakeside Cemetery," 9(2) (Spring 1975):17-18.
- Jones, Elizabeth Ambrose. "Conway Lumber Company. 'The Big Mill'." The Independent Republic Quarterly. 2(2) (Spring 1968): 17-19.
- Joyner, Charles. "The Far Side of the Forest: Timber and Naval Stores in the Waccamaw Region." The Independent Republic Quarterly. 18(4) (Fall 1984): 13-17.
- Lewis, Catherine H. Horry County, South Carolina, 1730-1993. Columbia: University of South Carolina Press, 1998.
- Lichtenstein Consulting Engineers, Inc. *Delaware's Historic Bridges*. Paramus, New Jersey: Lichenstein Consulting Engineers, Inc., 2000.

- Martin, Greg, Ben Burroughs, Connie Kincaid and Henry Burroughs, Jr. "Waccamaw River Memorial Bridge." National Register of Historic Places nomination. 1994.
- McAlester, Virginia and Lee. A Field Guide to American Houses. New York: Alfred A. Knopf, 1984.
- McGrath, Dollie. "Old Horry County Courthouse and Jail." National Register of Historic Places nomination, 1971.
- McMillan, Hoyt. "A Brief History of Water Transportation in Horry County, South Carolina." The Independent Republic Quarterly. 8(3) (Summer 1974): 42-48.
- "A Brief History of Commercial Railroads in Horry County." The Independent Republic Quarterly. 19(3) (Summer 1985): 32-33.
- Michie, James L. Richmond Hill and Wachesaw: An Archaeological Study of Two Rice Plantations on the Waccamaw River, Georgetown County, South Carolina. Research Manuscript Series 203. Columbia: South Carolina Institute of Archaeology and Anthropology, University of South Carolina.
- Milling, Chapman James. Red Carolinians. Columbia: University of South Carolina Press, 1969.
- Mooney, J. The Siouan Tribes of the East. Bulletin 22. Washington, DC: Bureau of American Ethnology, Smithsonian Institution, 1894.
- Powers, J. Tracy. "Conway Multiple Property Resource Area." National Register of Historic Places nomination, 1986.
- Quattlebaum, Paul. The Land Called Chicora. Gainesville: University of Florida Press, 1956.
- The Kingston Presbyterian Church, Pee Dee Presbytery, Conway, South Carolina, 1858-1958. Conway: Kingston Presbyterian Church, 1958.
- Rights, Douglas L. The American Indian in North Carolina. Winston-Salem: J.F. Blair, 1957.
- Rogers, George C. History of Georgetown County, South Carolina. Columbia: University of South Carolina Press, 1970.
- Rogers, James S. The History of Horry County, South Carolina, 1850-1876. M.A. thesis, University of South Carolina, 1972.
- Ropp, Kathy. "F.G. Burroughs: A Conway Patriarch." Horry Independent. April 9, 1998.
- Santee Cooper. "Grainger Power House Tour." Available from: <www.santeecooper.com>. [cited August 15, 2004].
- South Carolina Department of Archives and History. "Conway, South Carolina Survey," 1983.
- . "Beaty-Little House." National Register of Historic Places nomination, 1986. "Beaty-Spivey House." National Register of Historic Places nomination, 1986.

- _____. "H.W. Ambrose House," National Register of Historic Places nomination, 1986.
- _____. "Waccamaw River Warehouse Historic District," National Register of Historic Places nomination, 1984.
- Stevenson, Katherine Cole and H. Ward Jandl. *Houses By Mail: A Guide to Houses from Sears, Roebuck and Company.* New York: Preservation Press, 1986.
- Stockwell, Charles. "Spaniards in Beaufort's History." Beaufort, Land of Isles. Summer Issue.
- Talbert, Roy. So Much To Be Thankful For: The Conway National Bank and The Economic History of Horry County. Columbia: R.L. Bryan Company, 2003
- United States Congress. "Scarborough, Robert Bethea, 1861-1927." Biographical Directory of the United States Congress." Available from: http://bioguide.congress.gov. [cited September 13, 2004].
- "Whittemore, Benjamin Franklin, 1824-1894." Biographical Directory of the United States Congress." Available from: http://bioguide.congress.gov. [cited September 13, 2004].
- Utterback, J. David and Olin B. Utterback. "Architectural and Historic Survey, Horry County, South Carolina," 1988. Available at South Carolina Department of Archives and History.
- Waccamaw Regional Planning and Development Council. Horry County Survey of Historic Places. 1973.
- Wachtman, Ruby Lee. "The Freedman's School." *The Independent Republic Quarterly*. 9 (3) (Summer 1975): 21-22.
- Wells, John E. and Robert E. Dalton. *The South Carolina Architects, 1885-1935: A Biographical Dictionary.* Richmond: New South Architectural Press, 1992.
- Wilson, Charles Reagan and William Ferris. *Encyclopedia of Southern Culture*. Chapel Hill: University of North Carolina Press, 1989.
- Wood, Peter H. *Black* Majority: Negroes in Colonial South Carolina From 1670 through the Stono Rebellion. New York: W.W. Norton & Company, 1974.
- Wright, Louis B. South Carolina: A Bicentennial History. New York: Norton and Co., 1976.
- Zinman, David. "Pee Dee Profile: Evelyn Snider." Pee Dee Magazine. n.d., p. 8-11.

VI. EVALUATION OF RECORDED **PROPERTIES**

NATIONAL REGISTER LISTED PROPERTIES

The City of Conway contains seventeen National Register listed properties, which includes two districts, thirteen buildings, one site, and one structure. Table 3 contains a list of those buildings and structures. None of these properties were resurveyed during this project as this was outside of the scope of work. The sites are highlighted in pink on the survey maps in Appendix C.

Table 3. Conway's National Register Listed Properties

Name	Address	Date Listed	Survey Number
Old Horry County Courthouse	Main Street and Third Avenue	1971	U/51/0011
Burroughs School	801 Main Street	1984	U/51/0004
H.W. Ambrose House	1503 Elm Street	1986	U/51/0001
Beaty-Little House	507 Main Street	1986	U/51/0002
Beaty-Spivey House	428 Kinston Street	1986	U/51/0003
Arthur M. Burroughs House	500 Lakeside Drive	1986	U/51/0006
Conway Methodist Church, 1898 & 1910 Sanctuaries	Fifth Avenue and Main Street	1986	U/51/0007
J.W. Holliday, Jr. House	701 Laurel Street	1986	U/51/0009
Kingston Presbyterian Church Cemetery	800 Third Avenue	1986	U/51/0010
C.P. Quattlebaum House	219 Kinston Street	1986	U/51/0012
Paul Quattlebaum House	225 Kingston Street	1986	U/51/0013
C.P. Quattlebaum Office	903 Third Avenue	1986	U/51/0014
Waccamaw River Warehouse Historic District	Along Waccamaw River	1986	No numbers assigned
W.H. Winborne House	1300 Sixth Avenue	1986	U/51/0016
Conway Downtown Historic District	Main Street, Fourth Avenue, Laurel Street	1994	No numbers assigned
Waccamaw River Memorial Bridge	Main Street over Waccamaw River	1994	U/51/0015
Atlantic Coastline Railroad Depot	S.C. Highway 905	1995	U/51/0417

EVALUATION OF PROPERTIES RECORDED DURING SURVEY

The historic built environment of Conway, South Carolina is an eclectic mix of structures that represent its historic role as an important naval stores and lumber processing and shipping center, tobacco market, governmental seat, trading center for the surrounding county, and service center on U.S. Highways 501 and 701, which bisect the town. The survey intensively documented 762

historic properties including sections of the downtown commercial district and surrounding neighborhoods.

Most of Conway's historic buildings are residences, but there are a few examples of other property types. There are nine churches, five cemeteries, approximately eighty-seven commercial buildings, two schools, one lodge, one factory, a hospital, fourteen warehouses, a railroad depot, an armory, two courthouses, a library, and two bridges. For the most part, Conway's remaining historic built environment was constructed in the first half of the twentieth century.

There are only a few examples of high style architecture in Conway, but there are many buildings that possess distinct elements of certain styles. Many of the structures in Conway, however, have no stylistic details at all. The most common residential building form in the city is the bungalow and many are nearly void of ornamentation. The most ornate residential buildings are generally located in the Conwayborough and Snow Hill neighborhoods.

Conway is unique in that there are two historic centers of development. The most significant growth began at the confluence of Kingston Lake and the Waccamaw River, which played a paramount role in the growth and economic history of the town. The Waccamaw flows south into Winyah Bay at the port of Georgetown and is navigable to Conway and beyond. From the river, commercial and residential development spread west and north as the city is bordered to the south and east by swampland. Main Street soon became the town's primary commercial district with the construction of the courthouse (0011) in 1824.

The second center of early settlement occurred at the junction of present day Ninth Avenue and Elm Street where three major roads intersect and also where the Burroughs and Chapin Company established their Gully Store prior to the Civil War. Here there are several antebellum and late nineteenth century homes. The Gully Branch, a stream that drains into Kingston Lake, separated this area from the Main Street commercial district. As the twentieth century progressed, the town continued to expand to the north and west, and eventually these two areas merged.

Like most Southern cities, Conway developed as a segregated town after the Civil War. African-American residents created their own neighborhoods and opened businesses in several locations. The oldest of these is Racepath centered along the street of the same name. This street contains the oldest black churches in the community, Bethel AME (0954) and Cherry Hill Baptist (0987). This was also the location of the early African-American schools, stores, and businesses. Today the neighborhood is sharply divided by the U.S. 501 Bypass. Other African-American neighborhoods were located in today's Grainger-Whittemore area, which is centered on the former Whittemore Colored Graded School built in 1936. There were also a number of black-owned businesses along U.S. 378, also known as Potato Bed Ferry Road and then as Wright Boulevard.

The city, now totaling over twelve square miles, has expanded in recent years to encompass many of the new housing and commercial developments on all sides of Conway. A collection of strip shopping centers, restaurants, and box stores are located on U.S. 501 northwest of town and to a lesser degree on 501 south and U.S. 701 north of the city. The U.S. 501 bypass skirts the city to the south providing quick access to Myrtle Beach.

CONWAY'S EXTANT ANTEBELLUM ARCHITECTURE

The earliest buildings constructed in Conway lie either along the Waccamaw River and the lower sections of Main Street or along Ninth Avenue and Elm Street near the former Gully Store. They total approximately eleven structures and most are residences. They exhibit a variety of styles including Italianate, Greek Revival, and Carpenter Gothic.

The oldest building in the city is the present City Hall (0011), which was listed on the NRHP in 1971. Designed by renowned architect Robert Mills, who was serving on the South Carolina Board of Public Works at the time of its construction, it was built in 1824 as the Horry County Courthouse. Mills designed numerous public buildings across the state during this period and this structure is typical of his style. It is a two-story, brick building with Greek Revival influences. The main floor, containing the courtroom, is on the second level and is accessed by two exterior staircases on the façade. Also on the façade is a pedimented portico supported by Doric columns. The main entry is through a set of double doors with sidelights and arched transom. Along with the courthouse, a jail was also built on the same block. This building was also two-stories and constructed of brick, but it was demolished in 1975. 151

There are no other buildings constructed prior to 1850 that survive in Conway. The town was little more than a village during this period and the courthouse and jail were most likely architectural oddities among the handful of frame stores and dwellings, that dotted the town. By the antebellum period, however, Horry County and Conway were experiencing a rise in economic prosperity due to the lucrative timber and naval stores industry, which began in the second quarter of the nineteenth century. Buildings remaining from this period that are situated near the Waccamaw River and the downtown commercial district include: the Beaty-Little House (0002) built around 1855; the C.P. Quattlebaum House (0012), c. 1855; the C.P. Quattlebaum office (0014), 1860; and the Kingston Presbyterian Church (1295), 1858. All of these buildings, with the exception of the church, are listed on the NRHP. The cemetery associated with the church, the Kingston Presbyterian Church Cemetery (0010) is, however, listed.

The Beaty-Little House is a two-story, central hall plan, frame dwelling with elements of the Italianate style, namely the brackets in its overhanging eaves and the sawn balustrade on the rain porch. This balustrade is repeated in other buildings in Conway such as the C.P. Quattlebaum Office and the Gurganus-Collins House (1242). Constructed for John Robinson Beaty by the Eaton Brothers, shipbuilders at Bucksville on the Waccamaw River, the house was purchased by building contractor H.P. Little around 1904 and remains in the Little family. 152 The C.P. Quattlebaum Office is a small, one-story, front gable structure which once housed Conway's first bank as well as Quattlebaum's law office. It was moved to this site around 1900 and it now serves as the Conway Visitor Center. It is the oldest commercial building remaining in Conway as the many of the buildings in the downtown burned in an 1897 fire. While the C.P. Quattlebaum House was constructed around the same time, it was significantly altered in the 1880s with Victorian-style features such as turned balustrade, corner brackets, and fishscale shingles in the gable.

¹⁵¹ Dollie McGrath, "Old Horry County Courthouse and Jail," National Register of Historic Places nomination, 1971.

¹⁵² South Carolina Department of Archives and History, "Beaty-Little House," National Register of Historic Places nomination, 1986.

Built in 1858 by Otis Eaton, a master carpenter from Bucksport, Maine and possibly the same builder of the Beaty-Little House, Kingston Presbyterian Church (Figure 5A) is one of the few examples of the Greek Revival style in Conway. It is also the oldest church in the city. 153 It features an engaged portico set on paneled, square columns (Figure 5B). The columns rest on low brick piers. The building also contains paneled pilasters along with shuttered windows on the west and east facades. There are two sets of double doors with architraves and cornices on the façade, which flank a massive, triple sash window. Each sash has twenty lights. The building was originally sheathed with weatherboards, but was covered in stucco in 1930. An addition was added to the rear at the same time. The addition, which is accessed on the west side of the building, features an inset, pedimented entrance with a circular window above it. There are also four fixed windows, two on each story, that have thirty lights each. The addition was designed by Walter D. Harper, an architect from Florence, South Carolina who also worked on a number of buildings in Florence in the early twentieth century. 154 H.P. Little, who lived in the Beaty-Little House and constructed many buildings in Conway during this period, served as contractor for the addition. The present steeple was added to the building around 1963. It has a tall, narrow spire set on an octagonal base pierced with arched, multi-light windows. This steeple replaced an earlier one that was damaged by Hurricane Hazel. The prior steeple was put in place in the late nineteenth century and was simpler with a rectangular base and a pointed spire containing diamond-shaped, louvered vents (Figure 5C). Originally the structure did not have a steeple and was simply a Greek Revival temple front church. 155

The cemetery is located to the east of the church along Kingston Lake and is surrounded by an iron fence. Already listed on the NRHP, the cemetery is remarkable because of the fine examples of Victorian period markers belonging to the Beaty, Buck and Graham children. Each child is memorialized with a nearly life-sized statue. Also on the Kingston Presbyterian Church property are the Colonial Revival office and education building constructed in 1956 and an additional non-historic classroom building.¹⁵⁶

The remaining antebellum buildings in Conway are situated near the Gully Store site on Ninth Avenue and Elm Street. They include the Gurganus-Collins House (1242) built around 1862; the Bell-Marsh House (1243), c. 1850; the Calhoun House (1250), c. 1850; and the Jollie-Elliott House (0655), c. 1858. Of these the Bell-Marsh House and Gurganus-Collins House have been the least altered. Built by merchant Samuel Bell around 1850, the Bell-Marsh house originally stood near the corner of Ninth Avenue and Elm Street and was moved to its present location at the corner of Elm Street and Tenth Avenue in the 1930s when the Marsh family purchased it (Figure 6A). The building also served as the Methodist Church Parsonage from 1875 until 1917. The house is constructed of board and batten and is one and one-half stories. It is L-shaped with an attached porch set on simple square pillars. The unique feature of this house is that fact that it appears to be an enclosed dogtrot, or a house that once contained an open, central hall. The central door (Figure 6B) is surrounded by flush boards rather than board and batten like the remainder of the dwelling. There is also a large support beam above the door, which extends the length of the flushboard section. The door itself contains pilasters, architrave and a four-light

153 McMillan, p. 92.

¹⁵⁶ Quattlebaum 1958, p. 13.

¹⁵⁴ John E. Wells and Robert E. Dalton, *The South Carolina Architects, 1885-1935: A Biographical Dictionary* (Richmond: New South Architectural Press, 1992), p. 63-64.

¹⁵⁵ McMillan, p. 92; Quattlebaum, 1958, p. 13; Ben Burroughs, unrecorded interview with author, January 21, 2005.

¹⁵⁷Burroughs and Martin; U.S. Census, 1860.

Figures 5A, 5B, and 5C Kingston Presbyterian Church



Figure 5A. Kingston Presbyterian Church (1295), 800 Third Avenue, Main facade and west elevation.




Figure 5B. Kingston Presbyterian Church (1295), main facade.



Figure 5C. Kingston Presbyterian Church (1295), early 20th Century view from Susan Hoffer McMillan, *Myrtle Beach and Conway in Vintage Postcards* (Charleston: Arcadia Publishing, 2001 page 92).

Figures 6A, 6B, and 6C



6A. Bell-Marsh House (1243), 101 Elm Street, main facade.



6B. Bell-Marsh House (1243), 101 Elm Street, entry detail.



6C. Gurganus-Collins House (1242), 902 Elm Street, north elevation and main facade.

transom and is the only decorative feature of the house. Dogtrots are unusual in coastal regions of the South making this a rare example of this folk form. The Gurganus-Collins House located just across Elm Street from the Bell-Marsh House is another example of board and batten construction in Conway (Figure 6C). This building material is indicative of the Carpenter Gothic style and they are the only houses in town to display it. The original dwelling consisted of four rooms divided by a central hall. A rear staircase accessed the half story. This section of the house is the left or north end of the building. William D. Gurganus who was a partner in the Burroughs and Collins Company constructed it around 1862. When Gurganus died in 1870, B.G. Collins bought the property and significantly enlarged the house to its present state. He added the triple gables on the main façade and enclosed the breezeway to the kitchen creating a rear ell. The house features a shed roof porch set on square pillars and a cutwork balustrade, which was copied from the Beaty-Little House and added by the present owners. Also on the property is a smaller, lateral gable dwelling with a central chimney and two front doors, which was reputedly built around 1840 when Gurganus moved to Conwayborough. 158

The Calhoun House at 1300 Ninth Avenue was constructed for Reverend D.C. Calhoun around 1850. It is a lateral gable, frame house with modern alterations that mask its antebellum character. 159 While the present structure has twin gables and added Victorian detailing, the original house was one-story with most likely, a simple porch along the width of the facade. Its basic form, weatherboard cladding, and three-bay façade with a central door does, however, remain intact.

The Jollie-Elliott House (1105 Ninth Avenue) has also been significantly changed since its original construction, but most of the alterations are historic. The house was built around 1858 by Jesse H. Jollie, a wheelwright who worked for the Burroughs and Collins Company. He was also a blacksmith and mechanic who operated a shop next to his house. Jollie purchased the house from Franklin Burroughs in 1876 and then sold it back to Burroughs and Collins Company in 1898. The house originally faced Elm Street rather than Ninth Avenue and local tradition holds that the second floor was added, perhaps when Jollie acquired it in 1876. The house has Victorian style features such as a wraparound porch with a turned balustrade and wide, overhanging eaves. The interior of the house has a central hall flanked by one room on the north side and two rooms on the south. The north side of the house appears to be the older section with a crude Federal style mantel. The southern rooms feature unusual corner fireplaces. The house remained closely tied to the Burroughs and Collins Company as it was sold to Thad T. Elliott, a bookkeeper with the company, in 1904. The house remained in the Elliott family until the present owners purchased it in 1975. 160

BUILDINGS OF CONWAY'S STEAMBOAT, EARLY RAILROAD AND TOBACCO MARKET ERA, 1870-1910

Despite the arrival of the railroad in 1887 and the opening of the tobacco markets in 1899, Conway did not witness a surge in building construction typically seen in other towns experiencing such change. Conway does not possess a huge collection of buildings constructed during the last two decades of the nineteenth century as would be expected. A tremendous rise in building

¹⁵⁸ Leslie Wilson, unrecorded interview with author, November 1, 2004.

¹⁵⁹Waccamaw Regional Planning and Development Council, Horry County Survey of Historic Places (Georgetown: Waccamaw Regional Development Council, 1973), p. 37.

Deed Book S, p. 517, Deed Book FF, p. 269, Deed Book GG, pp. 154-155, Deed Book 546, p. 60, Register of Deeds, Horry County Courthouse, Conway, SC; U.S. Census 1910.

construction instead took place during the first quarter of the twentieth century with the initial boom beginning around 1900.

The railroad, with its line directly down Main Street to the Waccamaw River, only elevated the riverfront's importance as the industrial and warehouse center of Conway. The freight and passenger depot was built at the end of Main Street and various new warehouses and mills were sited near here during this period. New warehouses for the tobacco also began to appear west of the downtown. The construction of the new courthouse in 1908 between Elm and Beaty Streets further pulled the growth of Conway's commercial district westward.

Residential development continued in the same directions during this period with new homes constructed north of the downtown. The Racepath neighborhood became the center of the African American community after the Civil War. Here there were two churches as well as a school, and many businesses. Unfortunately, few of these early structures survive.

Dwellings constructed immediately after the Civil War are similar to their antebellum predecessors in Conway. Two examples of 1870s houses are the Causey House (1230) located at 605 Laurel Street in the Conwayborough neighborhood and the Beaty-Spivey House (0003) set on the Kingston Lake. The Causey House is small Greek Revival cottage with Victorian stylistic elements (Figure 7A). It has a symmetrical, three-bay façade and a shed roof porch. Like the Beaty-Little House, it also features a sawn balustrade. The Beaty-Spivey House is a larger, one and one-half story house with an engaged rain porch set on octagonal posts. The gables feature a vergeboard. The house is listed on the NRHP for its association with Thomas W. Beaty, a prominent citizen in town who was a partner in a naval stores business, served in the state legislature, and became editor and publisher of the Horry Weekly News. The house was sold after his widow's death in 1901 to Doctor Allen Spivey who was director of the Peoples National Bank of Conway. 161 Other Reconstruction era buildings remaining in Conway include the Gully Store (0695), built around 1870, and the house at 509 Laurel Street (1232). Both have been altered. The Gully Store, located at 805 Elm Street, became the Burroughs Hospital in 1913 and fell into disrepair in the 1920s. It is now a private residence, but has little resemblance to a hospital or store as it is sheathed in vinyl siding and the front gable and porches have been removed. The rear portion of the house at 509 Laurel Street began as the Norton Drug Store on Main Street around 1870. It was moved to this address in 1913 and then served as the Methodist Church parsonage. Edward Burroughs bought the house in 1943 and renovated it. 162 It features some Victorian details such as the shingles in the gables, wraparound porch, and a medallion design in the projecting front bay.

The Victorian styles gained popularity in Conway at the end of the nineteenth century. The availability of mass-produced milled lumber, glass, and doors allowed for the construction of homes with delicate woodwork, large multi-paned windows, and complicated rooflines. Structures built during this period are referred to as Victorian because the changes in technology generally occurred during the reign of Britain's Queen Victoria (1837-1901). In America the Victorian building period usually spans the years of 1860 to 1900, although in the rural South, that date is often extended to 1910. There are approximately sixty houses in Conway that exhibit elements of this style. They generally only feature a few details, but there are a handful that can be classified

¹⁶¹ South Carolina Department of Archives and History, "Beaty-Spivey House," National Register of Historic Places nomination, 1986.

¹⁶² Burroughs and Martin.

as high style Victorian or Queen Anne. Nearly all of the grand examples are located in the Conwayborough neighborhood. Among those are the John C. Spivey House (1218), the George Jenkins House at 1106 Fifth Avenue (1223), and the Norton-Anderson-Nye House (1231). Constructed by John C. Spivey (1871-1965) around 1900, this house is two-stories with multiple gables, a wraparound porch set on Doric columns with a turned balustrade, a three-sided bay window on the façade, and a front door with a stained glass transom (Figure 7B). The gables are decorated with fishscale shingles and stained glass lunettes. Spivey, along with his brother Doc who lived in the Beaty-Spivey House (0002) organized the Horry Land and Improvement Company. 163 The Jenkins House at 1106 Fifth Avenue (1223) was constructed in 1909 and features a corner tower detailed with shingles and steeply pitched rooflines. This house was moved from its original site across the street in 1998. The Norton-Anderson-Nye House is located at 511 Laurel Street and was also built around 1910 (Figure 7C). It features an unusual clipped gable roof with flared eaves and vergeboards. Many of the windows contain diamond-patterned lights. There is an oval window in the clipped gable on the façade. The house was built by Dr. James A. Norton (1876-1950) who operated the Norton Drug Store. Later it was used to board teachers when Dr. Nye owned it. 164 The house at 506 Elm Street (1237) is also an example of Queen Anne with his steeply pitch hip roof and projecting gables decorated with fishscale shingles and arched windows. The porch wraps around and is supported by turned posts with cutwork brackets.

Other examples are located in the Snow Hill area. Constructed around 1903, the Arthur M. Burroughs House (0006) is the oldest of the Queen Anne houses in Conway and was built by local contractor H.P. Little. It features an octagonal corner tower with arched windows, a wraparound porch, and multiple gables. Arthur M. Burroughs was the son of Franklin G. Burroughs, who lived directly across the street at Snow Hill. Arthur co-founded the Conway Lumber Company and the A.M. Burroughs Lumber Company, which was located across Kingston Lake. The house was placed on the NRHP in 1986. 165 The Burroughs-Long-Goldfinch House (1275) located at 1100 Oak Street in the northernmost sections of the Snow Hill neighborhood, is another example of high style Victorian architecture. This large, two-story home has projecting three-sided bays, a wraparound porch, and decorative windows in the gables. Constructed in 1910 by Donald M. Burroughs (1887-1969), it is a late example of Victorian architecture and is the only example of this type in this section of the city.

The majority of homes displaying Victorian features are not classified as high style, but instead are often referred to as Folk Victorian. These houses essentially attempt to mimic high style Victorian examples. Often details such as turned or chamfered porch posts, spindlework along the cornice line or decorative brackets are applied to common folk forms. The style was easily spread throughout the country with the advent of the railroad. 166

They are generally located in the Conwayborough and Snow Hill neighborhoods, but there are also examples of them in the Racepath area. The house at 1508 Fifth Avenue (0973) is a Victorian L-cottage with a bay window on its projecting, front gable, chamfered porch supports with cutwork brackets and a turned balustrade (Figure 8A). The dwellings at 1710 Hiland Avenue (1020) and

¹⁶³ Helen Chambless, unrecorded interview with author, November 1, 2004.

¹⁶⁴ Burroughs and Martin.

¹⁶⁵ South Carolina Department of Archives and History, "Arthur M. Burroughs House," National Register of Historic Places

¹⁶⁶ Virginia and Lee McAlester, A Field Guide to American Houses (New York: Alfred A. Knopf, 1984), p. 310.

Figures 7A, 7B, and 7C



7A. Causey House (1230), 605 Laurel Street, main facade.



7B. Spivey House (1218), 1204 Fifth Avenue, main facade.



7C. Norton-Anderson-Nye House (1231), 511 Laurel Street, main facade.

Figures 8A, 8B, and 8C



8A. 1508 Fifth Avenue (0973), main facade and west elevation.



8B. Snider House (12287), 801 Sixth Avenue, south evevation.



8C. 809 Sixth Avenue (1286), main facade.

1610 Racepath (0953) are similar cottages with projecting, three-sided gables, but they lack the same ornamentation and have been altered with new siding and windows.

One of the earliest homes to exhibit Folk Victorian features is the Mayers-McMillan-Thomas House (1221) at 1107 Fifth Avenue. This is a classic I-house (a two-story, one-room deep house with a central hall) with added Victorian details such as decorative brackets on the chamfered posts of the two-tiered porch. The house was built in 1892 by James F. Mayers and later lived in by O. Hoyt McMillan, an attorney. Their daughter, Eunice McMillan Thomas and her husband Manning, then occupied the house until their deaths in 1992.¹⁶⁷

There are also several folk Victorian houses along Sixth Avenue on the east side of Main Street. The street is anchored on either end by the homes of two former teachers. The Epps House (1316) is located on the corner of Sixth Avenue and Main Street. H.L. Creecy probably constructed a house on this lot between 1902 and 1904. The current dwelling contains an older wing at the rear, which may be the original dwelling. The house was enlarged by Charles J. Epps (1869-1941), a pharmacist, who bought the property in 1910. He and his wife, Agnes (d. 1949) lived here until their deaths and their daughter, Florence, inherited the house. Florence was an actress who lived in New York City and California before coming home to Conway to care for her parents. She remained here until her death in the 1980s. Florence was a speech therapist and also taught acting to local children in her playhouse, a former outbuilding on the property, which was converted into a theater. The building still stands at the rear of the lot along with a former servant's quarters. The main house contains both Craftsman and Victorian features such as a projecting front gable, brackets in the eaves, turned porch supports and balustrade, and an Eastlake door with sidelights.

At the end of Sixth Avenue on Kingston Lake is the Charles H. Snider House (1287) built around 1908 (Figure 8B). It has an irregular shape with a steeply pitched hip roof with multiple gables decorated with vergeboards. The porch wraps around and is supported by turned posts and balustrade. Charles Snider (1874-1943) was a city clerk and his wife Maud, taught school in this house. Their daughter, Evelyn, also became a school teacher and in fact, taught at Conway High School for over thirty years and lived in this house until her death just a few years ago. 169

Other Victorian homes along this street include the L-shaped cottage at 809 Sixth Avenue (1286) which features a shed porch set on turned posts, fish scale shingles in the decorative, central gable, and arched vents (Figure 8C).

Public and Commercial Buildings

The majority of the commercial buildings along Conway's Main Street were built during this period following an 1897 fire. The oldest section of Conway's business district was listed on the NRHP in

¹⁶⁹David Zinman, "Pee Dee Profile: Evelyn Snider," Pee Dee Magazine, n.d., p. 8-11.

Susan Hoffer McMillan, unrecorded interview with author, November 15, 2004; Estate Package #92ES260410, Eunice M. Thomas and Estate Package #92ES260411, G. Manning Thomas, Probate Court, Horry County Courthouse, Conway, SC.
 Sylvia Cox Reddick, unrecorded interview with author, November 15, 2004; Deed Book JJJ, p. 126, Deed Book GG, p. 157, Deed Book OO, p. 28, Deed Book X, p. 244, Register of Deeds, Horry County Courthouse, Conway, SC; Estate Package #88ES575, Florence Theodora Epps, Probate Court, Horry County Courthouse, Conway, SC.

1994. It includes thirty-one commercial buildings mainly located on Main Street between Third and Fourth Avenues as well as a few structures on Laurel Street and Fourth Avenue. They are constructed of brick and are primarily two-stories in height with recessed entrances. Several including the Buck Building, the S.P. Hawes Grocery Store, and the Horry Drug Company have arched windows on the second floor and decorative brickwork in the parapets. Many of these buildings have been restored to their early twentieth-century appearance.

At the end of Main Street stood the railroad depot (0417). Typical of depots, it is a long, rectangular, frame structure with board and batten siding and wide overhanging eaves supported by curved brackets. It was moved to its present site on the east side of Kingston Lake in 1928 and was listed on the NRHP in 1995.

Also along the Waccamaw River was the Conway Lumber Company, established in 1902 at the foot of Laurel Street. Although nothing remains of the mill today, several workers houses were constructed on First and Second Avenues. The oldest of these are on Lewis Street and include Inventory numbers 1166, 1167, 1168, 1169, 1297 and 1298 (Figure 9A).

Other commercial buildings include the warehouses that remain along the Waccamaw River. Three of the earliest and largest warehouses, which are still extant, were constructed around 1880-1900 and were listed on the NRHP in 1986. The oldest served as a terminal for the Waccamaw Line of Steamers, operated by the Burroughs and Collins Company. It is a long, rectangular, frame, one-and one-half story building which extends over the river. The second warehouse set directly on the river, was built around 1890 as a warehouse and depot for the Conway Coast and Western Railroad. It is similar in size and construction to the adjacent warehouse. The third building is set about 500 feet from the river and is trapezoidal in shape. It has a central clerestory in its gable roof and shed roof extensions on each side elevation. A loading platform extends across the façade which features sliding warehouse doors. This building was constructed around 1900 as a tobacco warehouse for the Burroughs and Collins Company and then used to house fertilizer. 170

The Conway Methodist Church (0007) constructed two sanctuaries during this period and both are listed on the NRHP. The earliest was completed in 1898 and is a one-story, brick, cruciform plan, Gothic Revival building. The 1910 building is Spanish Mission in style and is one of the only examples of this style in Conway. Based on Spanish Colonial designs of the southwest, this building is stucco with two square bell towers with curvilinear parapets. This sanctuary was designed by Joseph Leitner of Wilmington, North Carolina and built by Henry P. Little. Leitner (1871-c.1927) was born in Atlanta and worked with Albert W. Todd in Augusta in his early career. He moved to Columbia in 1901 and entered into practice with Charles Coker Wilson. He was appointed as the official architect for the Atlantic Coastline Railroad in 1909 and designed a number of significant train stations in Tampa, Florida, Rocky Mount, North Carolina, and Wilmington. 171

¹⁷⁰ South Carolina Department of Archives and History, "Waccamaw River Warehouse Historic District," National Register of Historic Places nomination, 1984.

¹⁷¹ Wells and Dalton, p. 104.

Figures 9A, 9B, and 9C



Figure 9A. 201 and 203 Lewis Street (1297 and 1166). main facades and north elevation.



9B. Horry County Courthouse (1289), main facade and west elevation.



Figure 9C. Horry County Courthouse (1289), circa 1910 view from Susan Hoffer McMillan, *Myrtle Beach and Conway in Vintage Postcards* (Charleston: Arcadia Publishing, 2001 page 82).

Another prominent structure built during this period is the Horry County Courthouse (1289) built in 1908 with additions dating to 1927 and 1964 (Figures 9B and 9C). The original central core of the building is classical in style and designed by Leitner and Wilkins of Wilmington, the same firm who designed the 1910 Methodist Church sanctuary. The county also constructed a jail to the south of the courthouse, but it is no longer standing. H.P. Little also served as contractor and completed the two buildings for \$40,000. The original courthouse is two-stories with a portico on the façade set on Ionic columns and capped with a balustrade. Above the central, double entry doors is a balcony. The building has cross-hall plan with a clerestory in the middle section. The entire structure is topped with a cupola. In 1927 a rear, two-story wing was added which contained additional offices. The long wings on the east and west elevations were added in 1964. All of the additions are similar in scale, materials, and style to the original structure.

Another public building constructed during this period is the Burroughs School (0004). Like the courthouse, it also has neoclassical stylistic influences. The original section was built in 1905 and is a two-story, brick building with three distinct sections. The recessed central core contains the main, hipped roof porch set on Ionic columns, which shelters the arched entry door. The two hip roof wings contain four bays with sash windows topped with keystone lintels. There is also a hip roof dormer. The building was designed by Henry Emil Julius Bonitz (1872-1921) who had a practice in Wilmington for nearly twenty years and designed over 100 buildings in his career. He was most proficient in the Eastlake, Renaissance Revival, and Spanish Mission styles. In addition to the Burroughs School, Bonitz designed the Bank of Conway and the Baptist Church, which are no longer standing.¹⁷³ Additions to the school were made around 1915, 1923, 1935, and 1945.¹⁷⁴ The building was placed on the NRHP in 1984.

It should be noted that H. P. Little (1868-1941) constructed many of the major buildings in town. As mentioned above, Little built the 1910 Methodist Church, the 1908 courthouse and jail, the Arthur Burroughs House, and the 1930 addition to the Kingston Presbyterian Church. Little came to Conway from Johnson City, Tennessee in 1899 and constructed his first building, the Spivey building on the corner of Main Street and Fourth Avenue, upon arrival. He was also a brick manufacturer and situated his first brick plant near Toddville on the Waccamaw River, but moved it to Conway in 1908. It was located along the railroad tracks on what is today Lakeside Drive. In addition to his business pursuits, Little was also a politician serving as alderman in 1903, mayor in 1909-1914 and county commissioner in the 1920s. Besides those buildings listed above, Little also constructed the Planters Tobacco Warehouse on Fourth Avenue and Elm Street in 1915 and several other buildings along Main Street. 175

BUILDINGS OF THE EARLY TWENTIETH CENTURY (1910-WWII)

Most of Conway's extant historic structures were built during this period of great growth and development. There are approximately 575 buildings constructed between 1910 and 1945 remaining in Conway. Most are residences, although with the tobacco boom and the expansion of

¹⁷² *Ibid*.

¹⁷³ Wells and Dalton, p. 16.

¹⁷⁴ Cynthia Cole, "Burroughs Graded School," National Register of Historic Places nomination, 1983.

¹⁷⁵ Independent Republic Quarterly, "H.P. Little," (October 1975), p. 19; Horry Herald, "Large Brick Warehouse," March 25, 1915.

the downtown business district west along Third and Fourth Avenues, there are a number of commercial buildings, which date from this era.

Residential development in Conway was hindered for several years by a lawsuit, which was finally settled in 1907. John Durant received 1,000 acres adjacent to Conwayborough in 1817 southeast of Ninth Avenue, Kingston Lake, and the Waccamaw River. His son, Henry, inherited the land in 1821. Henry's will stated that his son William would receive the land, but it would not be subjected to William's debts or contracts. Despite this clause, William sold the land to Col. James Beaty in January 1838. Beaty, in turn, sold the land to various buyers including several prominent citizens. William Durant died in 1896 with eight daughters as his heirs. The women believed the land to be theirs claiming that their father sold it unlawfully and sued the current landowners. Initially the Durant family won the case, but those who faced financial ruin due to the suit, appealed. The South Carolina Supreme Court reversed the decision in July 1907 and development in Conway was again underway. Several new neighborhoods were platted soon thereafter including the Horry Land and Improvement Company's Highland Park located along today's Hiland Avenue. They platted over 100 lots and constructed "neat and cozy [cottages] of four or five rooms, of modern design and complete in finish." Many of these homes were replaced after 1955.

Other new homes were constructed "over the Gully" where "quite a little village of comfortable, convenient, and neat cottages" were built in the first decade of the twentieth century."¹⁷⁸ This development most likely refers to some of the homes near Ninth Avenue.

As automobiles became more popular, Conway developed true suburbs set a mile or more from the downtown. One of the largest was the Rufus G. Melson subdivision located off of Fourth Avenue on U.S. Highway 701. Melson began to divide and sell lots on his Sunwood Plantation in the early 1920s and by 1925, homes were under construction. Beyond Melson's property was land belonging to J.E. James who also subdivided his farm into lots and streets in the mid-1920s. ¹⁷⁹ Known as Jamestown, this area now consists of a number of streets such as Live Oak, Palmetto, and Pearl.

The creation of Collins Park (0914) in 1935 also spurred development north of the Gully. The park is set on the property of Benjamin Collins and donated to the city by his heirs in 1935. Composed of approximately nine acres, the park initially retained its wooded pines and a variety of native plants, but later recreational equipment and a few buildings were added. Several streets and neighborhoods, most notably Collins Terrace, were laid out around the park, which is now set on Sixteenth Avenue. Other new housing developments included the Snow Hill neighborhood on the east side of Main Street between Twelfth Avenue and Lakewood Avenue. 181

The African-American neighborhoods continued to be situated along Racepath, but a large collection of houses was also built on the south side of Wright Boulevard during the 1920s and 1930s. This new neighborhood was focused on the new black school constructed on Potato Bed

Horry Herald, "Hiland—The New Town: New Suburban Town in Western Conway," June 6, 1907.

¹⁷⁶ Lewis, p. 127.

¹⁷⁸ Horry Herald, "The Building Industry," February 25, 1909.

¹⁷⁹ Horry Herald, June 4, 1925.

Horry Herald, "Town Gets Beautiful Park Site: Memorial to Late B.G. Collins," February 7, 1935.
 Farmer's Day Association, "Our Town: Conway, South Carolina," 1939, p. 38.

Ferry Road or Wright Boulevard in 1936. Known as the Whittemore Colored Grade School, it served all black students in the community until it was integrated and became Whittemore Park Middle School.

The new houses constructed in Conway were of a mix of styles seen throughout America during this period. Victorian architecture, common through the 1910s in Conway, gave way to new styles representative of the Eclectic Movement. This period in American architecture began in the last decades of the nineteenth century as European-trained architects began designing Italian Renaissance, Beaux Arts, Tudor, and Colonial Revival houses for wealthy clients. These developing styles got another boost from the 1893 Chicago Columbian Exposition, which stressed historically accurate interpretations of European styles. Photographers and reporters documented the new classical designs and they became popular throughout the country. This period in architecture in America lasted from 1880 to 1940 and is actually made up of a number of individual styles. In Conway, they include Colonial Revival, Tudor Revival, Classical Revival, and Craftsman.

The earliest of these styles to appear in Conway was Colonial Revival. Arising from the growing interest in the early English and Dutch houses of the Atlantic Seaboard, this style was spurred by the Philadelphia Centennial of 1876. 182 There are approximately 105 houses in Conway built with Colonial Revival elements and they typically date from 1920 to 1950. Those from the post World War II era will be discussed later. Features that delineate this style include symmetrical form, front doors typically accentuated with a pediment and/or fanlight and sidelights, and classical detailing.

Most of the Colonial Revival homes are located in the Conwayborough neighborhood, although there are examples in the Snow Hill area. The William A. Freeman House (1217) at 1207 Fifth Avenue is one of the earliest houses in Conway to exhibit elements of this style (Figure 10A). Built in 1912 for William A. Freeman (1876-1949), president of Conway National Bank, the hipped roof house is two-story and clad with weatherboards. The pedimented front porch is off center and supported by Doric columns set on brick piers while the door is framed with beveled glass sidelights and transom. The porch on the east elevation contains identical detailing as the front.

The Walter A. Stilley, Jr. House (0681) is an example of the Dutch Colonial Revival style because it features a gambrel roof with flared eaves (Figure 10B). The house also has three gable dormers and a five-bay façade. There is no porch, but the central entry door is flanked by sidelights and includes an unusual punched swag design over the door. Stilley constructed the house around 1927. A smaller, but very similar house was built immediately adjacent to this one around 1940. Another Dutch Colonial house can be found at 1006 Tenth Avenue (0851). This house features a long, shed roof dormer.

Other significant Colonial Revival houses in the Conwayborough neighborhood include the Dr. James Archibald Sasser House (0642) located at 1401 Ninth Avenue. Built around 1935, this large, two-story, brick veneer house has a central, one-story porch set on Doric columns. The porch is flanked by oval windows and sidelights and a fanlight accent door. The house is balanced with a one-story wing with a garage on the west end and a one-story porch with arched bays on the east end. Archie Sasser (1897-1953) was a local doctor who helped to establish the Horry County Colored Hospital and Training School in 1926. He was also chief of staff at the new hospital

¹⁸² McAlester, p. 324-326.

when it opened in 1930.¹⁸³ His brother, Dr. Paul Sasser, constructed another large, two-story, brick veneer house on Elm Street around 1935 (0685) (Figure 10C). This house does not have a porch, but instead the central front door is highlighted with an elaborate surround with fluted, Corinthian pilasters, cornice, and fanlight. There is a one and one-half story wing on the south elevation with a bay window and an eyebrow window in the half story. On the opposite elevation is a screened porch with zigzag cutwork along the cornice and fretwork in the bays. Paul Sasser (1902-1962) practiced medicine in Conway from the late 1920s until 1962.¹⁸⁴ The house at 907 Elm Street (0650) was also built around 1935 and has a hip roof with a single hip dormer. The entry bay porch is set on square columns while the door itself has multi-light sidelights. Other notable examples of the Colonial Revival style are the one-story, brick veneer cottage at 506 Beaty Street (0613), which was built around 1925; the two-story, asbestos shingled Kingston Presbyterian Manse at 501 Elm Street (0611) (Figure 11A); and the Henry Burroughs House (0672) at 503 Main Street.

On the east side of Main Street in the Snow Hill neighborhood are additional examples. These include the Collins A. Spivey House (0687) set at the end of Fifth Avenue on Kingston Lake and built around 1935. This house is two-stories and sheathed with weatherboards. It has a two-level portico set on paneled, square columns with a Chippendale balustrade on the roof. The front door has sidelights and a transom and there is a balcony above it supported by metal brackets. The one-story wing on the west side also features a Chippendale balustrade on its roof while the one-story wing on the opposite side has a gable roof. Further north, at 903 Lakeside Drive (0741), is a smaller example of the Colonial Revival style. This house is one and one-half story with three gable dormers. The house has a central, gable entry porch set on square columns with a plain balustrade and is a typical dwelling of this style (Figure 11B).

Another new residential style that appeared during this period was the Tudor Revival. Loosely based on folk cottages and manor houses of the late medieval period, this style is characterized by steeply pitched roofs, dominant front gables, and half timbering and are often constructed of brick. There are approximately twenty-five houses displaying elements of this style in Conway. The most impressive example is the H.W Ambrose House (0001) built in 1924 for Henry William Ambrose who was the general manager of the Conway Lumber Company. The brick, two and one-half story house features Tudor Revival elements like the asymmetrical appearance and various cross gables. There is a variety of window and door openings such as French doors with sidelights, an arched, tripartite window, two gable dormers, and a range of sash windows. This house was listed on the NRHP in 1986.

Other Tudor Revival houses in Conway include the D.G. Spivey House (0614) located at 509 Beaty Street (Figure 11C). Built in 1939 for Doc Green Spivey (1881-1958) this house is two-stories and constructed of brick veneer. While its one-story side porches with balustrades on their roofs are reminiscent of the Colonial Revival style, the chimney on the main façade and the steeply pitch roof of the entry gable are Tudor. Another smaller, Tudor Revival house is located at 1402 Ninth Avenue (0884) (Figure 12A). It is also brick veneer and features a chimney with decorative brickwork and corbelling on the main façade. It has a steeply pitched front gable and a gable

184 South Carolina Magazine; News and Courier, "Paul E. Sasser," obituary, November 10, 1962.

-

¹⁸³ Lewis, p. 165; South Carolina Magazine, "Conway and Horry County," 1945.

¹⁸⁵ South Carolina Department of Archives and History, "H.W. Ambrose House," National Register of Historic Places nomination, 1986.

Figures 10A, 10B, and 10C

Figure 10A. William A. Freeman House (1217), 1207 Fifth Avenue, main facade.



Figure 10B. Walter A. Stilley, Jr. House (0681) 702 Elm Street, main facade.



Figure 10C. Paul Sasser House (0685), 611 Elm Street, main facade and north elevation

Figures 11A, 11B, and 11C



Figure 11A. Kingston Presbyterian Church Manse (0611), 501 Elm Street, main facade.



Figure 11B. 903 Lakeside Drive (0741), main facade.



Figure 11C. D. G. Spivey House (0614), 509 Beaty Street.

Figures 12A, 12B, and 12C



Figure 12A. 1402 Ninth Avenue main facade.



Figure 12B. Ralph Mathis House (0742), 901 Lakeside Drive.

Figure 12C. William B. King House (1238) 604 Elm Street, main facade.



entry with an arched bay. There are small, arched windows in both gables. A frame example of this style can be seen in the Snow Hill neighborhood. The Ralph Mathis House (0742) was constructed around 1935 and is two stories with three gable wall dormers (Figure 12B). The house is one of the few in Conway with half-timbering in the gables. Ralph Mathis, who worked at the Conway power plant, built it.¹⁸⁶

The most popular new residential style to appear in Conway during this period is the Craftsman bungalow. In the early twentieth century, the California architectural firm of Greene and Greene began designing simple houses inspired by the English Arts and Crafts movement. Their designs were distributed throughout America in periodicals and became extremely popular. The form was quickly disseminated through pattern books and mail order house kits. The houses are characterized by overhanging eaves with brackets and exposed rafters and a porch with very distinctive details such as tall brick piers with supporting short, wooden, tapered columns. The roofs can be hip or side gable, but the front gable roof is the most common. The houses usually have no interior hall and are characterized by practical floor plans and asymmetrical facades. Windows of this period vary widely with the most common being three or four vertical panes of glass over a single pane bottom sash.

Again, the best examples of this style are located in the Conwayborough neighborhood. The William B. King House (1238) is perhaps the most ornate bungalow in the city (Figure 12C). The bungalow was designed by Leila Ross Wilburn (1885-1967) and constructed between 1924-1927 for William King who worked in the insurance and banking industries in Conway. A pioneer female architect in the Southeast, Wilburn established her own office in Atlanta in 1908. She specialized in Tudor, Swiss Chalet, and Craftsman bungalows. She published her own design books including Southern Homes and Bungalows (1914) and Ranch and Colonial Homes (mid-1950s). The house is actually a combination of the Craftsman and Colonial Revival styles. It has a low bungalow appearance with a cross gable roof. The wraparound porch is supported by squat Doric columns set on brick piers, while the balustrade is composed a thick, turned banisters. There is a pedimented entry gable on the porch pierced with a lunette while the side gables have two multi-light windows. There is also a gable dormer with a small Palladian window. The house is constructed of brick with stucco in the gables.

An example of a mail order Craftsman bungalow can be found at 1003 Oak Street (1276) (Figure 13A and 13B). Dewett Forehand (1896-1960) ordered his house from Sears Roebuck Company in 1923 and assembled it on this lot. Rown as The Elsmore, this house has a hip roof with a gable porch set on triple posts on brick piers. The entire house, including the porch piers are clad with weatherboards. The porch gable has half-timbering, a single window, and large brackets. The windows are nine-over-one sash. The house came with a choice of two floor plans along with gutters, plumbing, fireplace mantel, paint, and window boxes. 189

¹⁸⁶ Johnny S. Creel, unrecorded interview with author, November 4, 2004.

¹⁸⁷ Wells and Dalton, p. 205-06.

¹⁸⁸ Nita Sparks, unrecorded interview with author, January 20, 2005.

¹⁸⁹ Katherine Cole Stevenson and H. Ward Jandl, *Houses by Mail: A Guide to Houses from Sears, Roebuck and Company* (New York: Preservation Press, 1986), p. 251.

Other bungalows are less ornate in design. A row of three nearly identical bungalows (1314, 0624, 0625), located on Seventh Avenue, was constructed around 1925 (Figure 14A). They have deep, inset porches and cross gable roofs. Squat, tapered posts on tall brick piers support the porches. The three-bay façade features two sets of triple windows with a larger center window. Other details include simple brackets and exposed rafters in the eaves. The Walter A. Stilley, Sr. House (1241) located at 706 Elm Street is another example of a typical Craftsman bungalow in Conway (Figure 14B). Built around 1920, the frame house has a cross gable roof with a shed roof porch set on double square columns. There are brackets and exposed rafters in the eaves. Windows are four-over-one sash. Stilley was president of the Veneer Manufacturing Company, later called Stilley Plywood. 190 Another similar house is the Thomas Boyd Ludlam House (1219) at 1202 Fifth Avenue.

There are many bungalows in other sections of town. The house at 1106 Main Street (1270) and a nearly identical house at 1000 Main Street (1267) contain a large gable vent in their lateral gable roofs. The former house is clad with shingles and has classic bungalow post-on-pier porch supports. There are also a number of bungalows on Twelfth Avenue on the east of Main Street (1272, 1273, 0747, 0748, 0753, 0754, 0766, 0768). Other Craftsman bungalows are located in the Jamestown area and include 2104 Fourth Avenue (1162) and 2100 Ninth Avenue (1077).

The most common bungaloid form in Conway features a shed or hip roof porch that extends past the house into a gable roof creating a wraparound. This porch is often placed on tapered columns set on brick piers. There are many of examples of this form throughout the city and they were generally constructed around 1925 to 1935. Figure 14C shows a house at 1004 Ninth Avenue (0658). This house has exposed rafters in the eaves and a slightly off center front door flanked by sets of double windows. Other examples of this form are 0621 at 609 Beaty Street; 0639 at 705 Burroughs Street; 0647 at 910 Pine Street; 0665 at 1003 Seventh Avenue; 0666 at 1005 Seventh Avenue; and 0698 at 608 Main Street.

Most of the bungalows in Conway constructed later during this period typically display more subtle Craftsman features such as the low roofline and simple brackets or exposed rafters in the eaves. Bungalows built in the late 1930s and 1940s, often appear mass-produced and lack many of the defining porch features of their predecessors, but they most often retain the asymmetrical facades and overhanging eaves. They are located all over town and are the most common historic residential form. Most are front gable with a three or four bay façade and an attached gable or hip porch set on plain posts. Often the roof rafters are exposed and some homes have simple, eave brackets.

An example of this form with more decorative detailing is the Vereen House (1234) on Wright Boulevard at the edge of the Grainger-Whittemore neighborhood (Figure 15A). The house was built around 1925 and has a front gable roof with a hip roof porch across the façade. The porch is set on grouped 2 x 4s set in a geometric arrangement. The house is also unusual because it is clad with shingles. Examples of bungalows with little detailing include the house at 1005 Pine Street (0924), which also has a front gable roof and a gable porch (Figure 15B). The house has been reclad with asbestos siding and features exposed rafters in the eaves. In the Jamestown and Melson subdivisions, there are many front gable bungalows. The houses at 2606 Austin Street

¹⁹⁰ Talbert, p. 142.

Figures 13A and 13B



Figure 13A. Dewett-Forehand House (1276), 1003 Oak Street.



Figure 13B. Sears Roebuck Advertisement of "The Elsmore" from Katherine Cole Stevenson and H. Ward Jandl, Houses by Mail (New York: Preservation Press, 1986, pg.251).

Figures 14A, 14B, and 14C



Figure 14A. 1400 Seventh Avenue (1314), main facade.



Figure 14B. Walter A. Stilley, Sr. House (1241), 706 Elm Street, main facade and south elevation.



Figure 14C. 1004 Ninth Avenue (0658), main facade.



Figures 15A, 15B, and 15C

Figure 15A. Vereen House (1234), 930 Wright Boulevard, main facade. east elevation.



Figure 15B. 1005 Pine Street (0924), main facade.



Figure 15C. 415 Live Oak Street (1117), main facade.

(1139) and 2204 Fourth Avenue (1155) are good examples. There is a also large collection of these homes west of the site of the former lumber mill along First and Second Avenues and include Inventory numbers 1170-1195

In addition to the bungalows, there are many residences, which can be described as Minimal Traditional in style. These houses are first seen nationwide in the 1930s and were essentially scaled down versions of the Tudor and Colonial Revival styles. Roof pitches are low or intermediate, rather than steep like those of the Tudor style. Eaves typically do not overhang and there is usually one projecting front gable. The houses are relatively small and constructed of wood or brick or a mixture of both. They are commonly seen in large tract neighborhoods after World War II, but they were also built prior to the war. 191 There are some examples of these pre-war Minimal Traditional houses in the Jamestown area of Conway as well in the neighborhoods north of Snow Hill. The majority of houses of this type were built after World War II. An example is the house at 415 Live Oak Street (1117) (Figure 15C).

Public and Commercial Buildings

Many of the commercial buildings dating to this period reflect the growing importance of automobiles in Conway. Some were used as auto sales shops while others were service stations. The Buck Motor Company (1294) on Laurel Street is perhaps the oldest automobile-related structure in Conway (Figure 16A). The northern section of the building was constructed prior to 1920 and served as an auto sales and service shop. It is two-stories and built of brick with two entry doors and two storefront windows. The second floor has six arched windows. The southern section of the building is also a two-story brick structure with similar detailing, but it is slightly lower than the original structure. It was added in 1923 as a sales room for auto parts. Behind these buildings is a long, rectangular, one-story garage area that still possesses it sliding warehouse doors. Another section of this building fronted at 1111 Third Avenue (0589). Hal L. Buck constructed the building and then his son, Henry L. Buck, took over the business. They operated a Ford dealership here. 192

Another automobile sales building was located at 1418 Third Avenue which today serves as Lymo—Waccamaw Regional Transportation Authority (1200) (Figure 16B). Built around 1940 as an auto repair shop and showroom, the building contains some unusual features such as the curved corner and blue tiled band in the parapet which gives the building a slight streamlined or Art Moderne look. The Creel Oil and Gas Company Building (0770) was constructed around 1925 as a petroleum bulk plant (Figure 16C). It is a multi-building complex located adjacent to the railroad tracks several blocks from downtown on Twelfth Avenue. The property contains an office and warehouse, shop building and several tanks. The office and shop buildings are brick with curved roofs with clerestory windows. The original arched framing members are still visible in the interiors.

Perhaps the greatest development in automobile transportation to occur during this period was the construction of the Waccamaw River Memorial Bridge (0015) (U.S. Highway 501). Constructed in 1937, the high rise, two-lane, continuous steel girder span bridge replaced an earlier one-lane

¹⁹¹ McAlester, p. 478.

¹⁹² Sanborn Fire Insurance maps; *Horry Herald*, January 18, 1923 and October 16, 1947.

structure. Designed to handle the volume of traffic from Conway to Myrtle Beach, the Waccamaw River Memorial Bridge played a significant role in the development of the Grand Strand and improved traffic through Conway. The bridge contains notable engineering and architecture features, namely its curved shape and Gothic arched balustrade. It opened with great fanfare in April 1938 to a crowd of 15,000. It was placed on the NRHP in 1994.¹⁹³

Other commercial buildings were designed simply as general retail stores. The majority of those constructed during this period are located along Third Avenue and Laurel Street. They are generally one-story in height and constructed of brick and possess fewer decorative ornamentation than the commercial buildings in the NRHP district centered on Main Street. One of the exceptions, however, is the Classical Revival Conway Post Office (0571) at 428 Main Street, which is now home to the Horry County Museum (Figure 17A). This one-story, brick building was completed in 1935 and features an off-center entrance near the corner of Fifth Avenue with a large fanlight above. It has eight-over-eight sash windows on the façade with fanlights above them and wood panels below. The building served as Conway's post office until 1977.¹⁹⁴

There are also some commercial buildings remaining in the African-American community. On Racepath the Savoy Hotel (0988), now the Race Lodge, still stands, although in an altered state (Figure 17B). When constructed in the 1920s, the building was a focal point of the black commercial district and contained a tap room as well as stores in the one-story section on the west side. The central core of the stucco structure is two stories with an inset entrance. On Wright Boulevard, James Lynch constructed a large, two-story, concrete block building (1011), which housed Dr. Peter C. Kelly's clinic on the first floor and a dance studio on the second. This was the only doctor's office available to blacks in Conway. The building has glass block windows on the first floor and casement windows on the second. There is an exterior, concrete staircase on the outside of the building.

In addition to the standard stores and service stations, Conway businessmen constructed tobacco warehouses to meet the public's demand for a tobacco market in the city. At the peak of tobacco cultivation in Horry County, there were at least four tobacco warehouses in Conway, all congregated along Fourth Avenue between Laurel and Beaty Streets. Today, however, only a portion of one of the early warehouses remains. The Planters Tobacco Warehouse (0598) was built at the corner of Fourth Avenue and Elm Street in 1915 by H.P. Little (Figure 17C). A second section was added around 1925 extending the building across the entire block to Beaty Street. It is this section that is still extant. A simple, long, rectangular building, it is constructed of brick with a gable roof. Most of the doors and windows have been altered, but a few six-over-six sash windows remain along with one warehouse door on the south elevation. The building contains no decorative brickwork or ornamentation and is strictly utilitarian in form and style. The original part of the building was removed sometime after 1949 and the current building is used as a body shop for the Chevrolet dealership.¹⁹⁷

194 McMillan, p. 86.

¹⁹³ Martin, et al.

¹⁹⁵ Cynthia Brockington, unrecorded interview with author, November 10, 2004.

¹⁹⁶ Anthony Kelly, unrecorded interview with author, January 20, 2005.

¹⁹⁷ Sanborn Fire Insurance maps; *Horry Herald*, March 25, 1915.

In addition to automobile transportation, the early twentieth century saw changes to Conway's railroad lines. When the line down Main Street was removed in 1928, the depot (0417) was moved across Kingston Lake. A through truss, swing railroad bridge (0603) was placed across the Waccamaw River in 1937 when the Waccamaw River Bridge was constructed (Figure 18A). The bridge originally crossed the Ashley River near Charleston and was moved to this site. 198

Several churches were also built in the black community during this period. Bethel AME Church (0954) was constructed on Racepath in 1940 (Figure 18B). This brick church has two towers of unequal height. Both are capped with battlements reminiscent of the Gothic Revival style. There is an arched, inset entry in the left tower and arched stained glass windows on all elevations. Bethel AME is the oldest African American congregation in Conway, but it is not the oldest church. Cherry Hill Baptist Church (0987) was constructed in 1935 in the Classical Revival style (Figure 18C). It is brick with a front gable roof and a portico on the main façade set on Tuscan columns. The building features a three-bay façade with two sets of double doors flanking a central arched, stained glass window. Above the doors are transoms with the name of the church set in stained glass. The building also contains a metal balustrade on the portico with the church's initials entwined in the wrought iron. This congregation was organized in 1884 and the first building was located further east on Racepath. Other black churches include the Mt. Zion F.B.H. Church (0950) on Sixth Avenue and the Friendship Baptist Church (1028) on Ninth Avenue. Both were constructed in the 1940s, but are smaller in scale and lack the architectural details of Bethel or Cherry Hill.

An auditorium and four classrooms were added to the Burroughs School in 1923. Designed by Charles Coker Wilson (1864-1933), who has been dubbed "one of the most influential and successful South Carolina architects in the early twentieth century," the addition faces Main Street and features a projecting, two-story entry with a pedimented gable and three arched, recessed entry doors. Wilson was the first South Carolina architect to be named a fellow in the American Institute of Architects (AIA) and was instrumental in founding the South Carolina chapter of the AIA. He designed over fifty school buildings in North and South Carolina and completed the South Carolina Statehouse in 1904, which had been under construction since 1851. 199

Besides the addition to the Burroughs School, Conway High School was constructed on Laurel Street in 1930. This massive, two-story, brick school was also classical in design with a stepped parapet, concrete beltcourses, corner blocks and large double and triple sash windows. This building was, however, demolished in 1988.²⁰⁰

Another major public building constructed during this period was the Conway Hospital. Although the original, three-story, brick, 1930 building no longer remains, its construction triggered a surge in building construction in this area of town along Ninth Avenue. A number of offices were built along with several homes and other businesses.

¹⁹⁸ John White, unrecorded interview with author, January 5, 2005.

¹⁹⁹ Wells and Dalton, p. 209-218.

²⁰⁰ South Carolina Department of Archives and History, 1983.

Figures 16A, 16B, and 16C



Figure 16A. Buck Motor Company (1294), 219-223 Laurel Street, main facade and north elevation.



Figure 16B. Lymo Building (1200), 1418 Third Avenue, main facade and west elevtion.



Figure 16C. Creel Oil and Gas Company Shop Building (0770), 708 Twelfth Avenue main facade.

Figures 17A, 17B, and 17C



Figure 17A. Conway Post Office (Now Horry County Museum) (0571) 428 Main Street, main facade and north elevation.



Figure 17B. Savoy Hotel (now Race Lodge) (0988), 1605 Racepath, main facade.



Figure 17C. Big Planters Tobacco Warehouse (0598), Fourth Avenue and Beaty Street, south and west elevations.



Figures 18A, 18B, and 18C

Figure 18A. Railroad Bridge over the Waccamaw River (0603).



Figure 18B. Bethel AME Church (0954), 1530 racepath, main facade.





POST WORLD WAR II ERA

Like most communities in the post World War II era, Conway grew in all directions with new neighborhoods developing on its outskirts and new houses replacing many of the old in established areas. The largest new developments, Pineview and Mayfair, were sited on the northeast side of town along McKeithan Street, Fifteenth Court, Fifteenth Avenue, and Fourteenth Avenue and arose around 1950. A string of industrial complexes along the railroad tracks on Lakeside Drive spurred the development of these small, workers' cottages. The houses are generally one-story, frame construction and Minimal Traditional in style with a projecting front gable and little or no detailing. There are approximately twenty-six homes in these neighborhoods that are fifty years old. Many others will reach this age in just a few years. Figure 19A shows an example of one of these houses.

On the opposite side of these railroad tracks are homes that are larger in scale and composed of variety of styles. The primary streets through here are Lakeland Drive, Twelfth Avenue, and Sherwood Drive. This neighborhood, evolved from several divisions and construction here began in the late 1930s and continued to the 1970s. The majority of the houses here are not historic, but most will reach the fifty-year threshold in the next ten years. Plats refer to this area by a number of names including Lakeland, Midland, and Sherwood Forest. The homes are primarily brick veneer and one-story in height. While some can be called Minimal Traditional, others are ranch houses and a few contain elements of the Colonial Revival and Modern styles. Figure 19B is a house at 209 Lakeland Drive.

Minimal Traditional houses are perhaps the most common building form of this period of construction. There are, however, examples of more high style residences including Colonial Revival and Neo-Classical Revival. The Conwayborough neighborhood, and particularly, Ninth Avenue, has several large, brick Colonial Revival homes. The Dan Taylor House (0649) at 1200 Ninth Avenue is brick veneer and two-stories in height with a symmetrical, three-bay façade (Figure 19C). There is a central, pedimented porch set on paired Doric columns. The house has a denitculated cornice and the flat roof wings on each side are topped with a Chippendale balustrade. The arched tripartite windows on the first floor contain a sunburst pattern above them. The house at 1509 Elm Street (0928) is somewhat similar, but more Neo-Classical Revival in style (Figure 20A). It is brick veneer and built around 1950. It features a two-level portico set on square, paneled columns and capped with a balustrade. The three-bay façade is symmetrical with a central, arched front door with sidelights and a fanlight. Similar to the Colonial Revival style, but more monumental in scale with a façade dominated by a full-height portico supported by classical columns, Neo-Classical Revival houses are not as common in Conway, and typically date to the post World War II period.²⁰¹ The J.W. Holliday House (0009) at 701 Laurel Street is, however, an early twentieth century example. It was listed on the NRHP in 1986.

It is also during this period that several apartment buildings were constructed in Conway. There are three nearly identical buildings on Burroughs Street and Eighth Avenue (0638, 0645, 0938) all constructed around 1950. They are without stylistic detailing, but do have a slightly projecting, central gable and a symmetrical, five-bay façade. Each contains four apartments in their two

²⁰¹ McAlester, p. 343.

stories. Another example is found at 1101 Ninth Avenue (0654) (Figure 20B). It is also two-story, brick with projecting wings on each side of the main elevation. It contains some Colonial Revival detailing in the form of a pedimented door surround with fluted pilasters on the main entry. There is also a circular window above.

Commercial building construction appears throughout the city in no particular pattern during this period. With the opening of the U.S. Highway 501 Bypass, some business moved west of the downtown. The hospital was expanded around 1950 and this section of the building remains (0882), although in a much altered state. Several doctor's offices and medical service buildings were constructed nearby. The most significant of these is Nye's Pharmacy (0920) (Figure 20C). Constructed in 1953 of brick veneer and glass, the building's exterior and interior are essentially unchanged. The original lunch counter and booths remain as does the neon sign on the roof. The structure itself features plate glass windows slightly angled outward to create a modern style appearance. The roof is almost cantilevered with wide, overhanging eaves constructed of corrugated metal. It is a unique structure in Conway because of its style, and also because it has remained unaltered along the busiest road in town (U.S. Highway 501 Bypass) where new construction is the norm.

A complex of industrial buildings also exists along the former railroad tracks at present day Lakeside Drive. Businesses here included Stilley Plywood (now demolished), H.P. Little's brick manufacturing plant (now demolished), Aberdeen Manufacturing Company (0824), McIver-Shaw Lumber Company (0776), Horry County Ice Company (0777), and the Creel Oil and Gas Company (0770).

Several outstanding public buildings were constructed during this period. Perhaps the best example of Colonial Revival architecture in Conway is the Horry County Memorial Library (0607) on Fifth Avenue (Figure 21A). Built in 1949, this is an H-shaped structure with intricate detailing. The main entry is through a gable portico supported by Doric columns. The portico's pediment contains a shield-shaped lunette. The double front doors have leaded glass sidelights and fanlight. Bow windows flank the portico. Each projecting wing on the façade has a different motif. The left wing features an inset entrance with curved, broken pediment, which almost resembles bat wings. The right wing has a Palladian window. The entire building is decorated with a denticulated cornice and concrete quoins. Designed by Frank Vincent Hopkins of Florence, this building was constructed on land donated by the heirs of H.L. Buck and the City of Conway.²⁰²

The First Baptist Church (0686) built a massive, Neo-Classical Revival style sanctuary in 1951. Like its attached education building constructed in 1939, the sanctuary is brick veneer and two stories in height. It features a two-level portico set on Doric columns, a center steeple, arched, colored glass windows, and concrete quoins. There are three entry doors on the façade. The center has a pediment while the other two have plain surrounds but there is a plaster medallion above each one. F. Arthur Hazard, a native of Georgetown, South Carolina who established his practice in Augusta, Georgia in 1930, designed the building. He also worked in Florida and North Carolina.²⁰³

²⁰³ Wells and Dalton, p. 67.

²⁰² Wells and Dalton, p. 74-75; Horry County Memorial Library clipping files.

Figures 19A, 19B, and 19C



Figure 19A. 720 Fifteenth Avenue(0782) with 718 Fifteenth Avenue (0781) in the background.



Figure 19B. 209 Lakeland Drive (1060), main facade and south elevation.



Figure 19C. Dan Taylor House (0649), 1200 Ninth Avenue, main facade.

Figures 20A, 20B, and 20C



Figure 120A. 1509 Elm Street (0928), main facade.



Figure 20B. 1101 Ninth Avenue (0654), main facade.



Figure 20C. Nye's Pharmacy (0920), 1600 Tenth Avenue, main facade, and west elevation.

Figures 21A and 21B




Figure 21A. Horry County Memorial Library (0607), 1008 Fifth Avenue, detail of main entry portico.



Figure 21B. Kingston Presbyterian Church Office (1295), main facade.

Kingston Presbyterian Church built its education and administrative building (1295) in 1956 adjacent to the cemetery and church (Figure 21B). This two-story, brick veneer building was designed by Charles C. Benton & Sons of Wilson, North Carolina and constructed by Moore Construction Company of Myrtle Beach.²⁰⁴ It is Colonial Revival in style with a denticulated cornice, inset paneled entry with a broken pediment surround and shuttered windows. Charles C. Benton (1888-1960) and his sons Henry and C.C., Jr., undertook a great deal of work in North Carolina and also maintained an office in Norfolk, Virginia. They designed theaters in Charleston, South Carolina and Greenville, North Carolina; the School for the Deaf in Morganton, North Carolina; and several churches and residences in Wilson. They were best known for their work in the Colonial Revival style.²⁰⁵

Other major public buildings constructed after World War II include the National Guard armory on Sixteenth Avenue (1034) constructed in 1953 and Whittemore Elementary School (1101) completed around 1950 in the Grainger-Whittemore neighborhood.

PROPERTIES RECOMMENDED AS ELIGIBLE FOR LISTING IN THE NATIONAL REGISTER OF HISTORIC PLACES

Historic properties are evaluated following the National Register of Historic Places (NRHP) criteria. The NRHP is the official federal register of properties that are historically and/or architecturally significant. Sites are evaluated under four criteria: A, B, C, and D, as outlined in 36CFR Part 60, National Register of Historic Places, Nominations by State and Federal Agencies and 36CFR Part 800, Advisory Council on Historic Preservation, Protection of Historic and Cultural Properties. The four criteria are:

- A. Properties that are associated with events that have made a significant contribution to broad patterns of our history.
- B. Properties that are associated with lives of persons significant in our past.
- C. Properties that embody the distinctive characteristics of a type, period, or method of construction or that represent the work of a master, or that possess high artistic values, or that represent a significant and distinguishable entity whose components may lack individual distinction.
- D. Properties that have yielded, or may be likely to yield, important information in prehistory or history.

The following are the recommendations of this survey for potential NRHP nominations. Note that these recommendations by themselves do not confer such status on the properties. In order to be listed on the register, nomination forms must be completed and accepted by the SCSHPO and the National Register.

_

²⁰⁴ Ouattlebaum 1958, p. 13.

²⁰⁵ City of Wilson, North Carolina, "Wilson Historic Preservation: Architects Active in Wilson," available from www.wilsonnc.org [cited March 4, 2005].

CONWAY POST OFFICE (0571)

The Conway Post Office was constructed in 1935 and is set on the southeast corner of Main Street and Fifth Avenue. It is a Classical Revival style brick building featuring an off-center, double door entrance with a transom and large fanlight above (see Figure 17A). It has eight-over-eight sash windows on the façade with identical fanlights above them and wood panels below. The building served as Conway's post office until 1977 and it presently houses the Horry County Museum.

The SCSHPO and New South Associates recommend the building eligible to the NRHP under Criterion C based on the structure's unique architectural detailing (see Appendix D). This building and the Horry County Courthouse are the only public buildings from this period built in this style in Conway. Serving as Conway's post office for forty-two years, it has also contributed to the commercial history of the city.

RAILROAD BRIDGE OVER THE WACCAMAW RIVER (0603)

According to CSX officials and local residents, this through truss, swing bridge was moved to this site around 1935 (see Figure 18A). It was originally built in 1927 and located on the Ashley River near Charleston. Although there is a study of metal truss highway bridges in South Carolina, a similar document does not exist for railroad bridges in the state. The 1981 highway bridge study included fourteen swing spans used for automobile traffic.²⁰⁶ At least four have been removed. It is known that swing span bridges or bridges that rotate horizontally around a vertical axis in order to allow marine traffic to pass, are becoming increasingly rare in the United States because the movable span and the pivot pier are hazards to navigation. By the 1890s, American engineers had developed other moveable bridge types, most notably the vertical lift and the bascule bridge types, and the use of the swing bridge began to wane. The bascule bridge became the preferred moveable bridge by the 1910s.²⁰⁷

Because this is a rare bridge type and may be one of the few remaining in the state, the SCSHPO and New South Associates recommend that it is eligible to the NRHP under Criterion A for its contribution to transportation history. See Appendix D.

HORRY COUNTY MEMORIAL LIBRARY (0607)

Built in 1949 on land donated by the heirs of H.L. Buck and the city of Conway, the Horry County Memorial Library is an excellent example of the Colonial Revival style and is also the first library building constructed in Conway. The H-shaped structure contains intricate detailing which is not seen in other public buildings built during this period in Conway (see Figure 21A). Designed by Frank Vincent Hopkins of Florence, each projecting wing on the façade features a different motif. The building also contains classic Colonial Revival elements such as a gable portico, denticulated cornice, concrete quoins, and a Palladian window.

²⁰⁶Rudolf E. Elling and Gayland B. Witherspoon, *Metal Truss Highway Bridge Inventory* (Clemson University, 1981), p. 25. ²⁰⁷ Lichtenstein Consulting Engineers, Inc., *Delaware's Historic Bridges* (Paramus, New Jersey: Lichtenstein Consulting Engineers, Inc., 2000), p. 90.

The SCSHPO and New South Associates recommend that the building is eligible to the NRHP under Criterion C based on its architectural merit. See Appendix D.

NYE'S PHARMACY (0920)

Nye's Pharmacy is one of Conway's only examples of modern style architecture. It is also unusual because it is more or less completely unaltered and even retains its original lunch counter and booths as well as its rooftop neon sign (see Figure 20C). Constructed in 1953 of brick veneer and plate glass, the pharmacy has a flat roof with wide, overhanging eaves faced with corrugated metal. The glass walls are angled while the brick sections are not. This juxtaposition of angles and building materials gives the structure its unique style. George L. Nye (1896-1959) and his brothers established the Nye chain of drug stores. This is the last remaining store and is one of the few 1950s structures along U.S. 501 Bypass.

The SCSHPO recommends that the building is eligible to the NRHP under Criteria A and C. See Appendix D.

CHERRY HILL BAPTIST CHURCH (0987)

Constructed in 1935 as the second Cherry Hill Baptist Church sanctuary, this Neo-Classical Revival style church is the oldest and architecturally, the most significant church in Conway's African-American community (see Figure 18C). Unlike Bethel AME Church further east on Racepath, Cherry Hill is unaltered. It contains some unusual detailing such as the arched, stained glass transoms above the entry doors with the name of the church set in them and the iron balustrade with the unusual Cherry Hill symbol (Figures 22A and B). Many of the historical properties in the Racepath neighborhood have been demolished or altered beyond recognition. This structure stands as one of the only buildings remaining in pristine condition. Historically, churches were often the most important and effective public institution in southern African American social, cultural, and religious life. This building is representative of the history of Conway's African American community. New South Associates recommends that Cherry Hill Baptist Church is eligible to the NRHP under Criteria A and C. The SCSHPO has concurred with this recommendation. See Appendix D.

KINGSTON PRESBYTERIAN CHURCH (1295)

Built in 1858 by Otis Eaton, a master builder from Bucksport, Maine, Kingston Presbyterian Church is one of the oldest buildings in Conway and one of the city's few examples of Greek Revival architecture. The first church in Kingston Township, also a Presbyterian church, was built near this site in the 1730s. Although this structure was enlarged and the exterior cladding changed from weatherboards to stucco in 1930, these changes are historic and do not infringe upon the integrity of the original structure. The addition, in fact, is a notable example of Colonial Revival design and is attributed to Florence architect, Walter D. Harper. The present steeple, added to the building around 1963, is more problematic as it is not historic and does not resemble the previous steeple, which was damaged by Hurricane Hazel. The building originally had no steeple at all. The current steeple is, however, compatible with the overall design of the church and does not detract

-

²⁰⁸ Wilson and Ferris, p. 192.

Figures 22A, 22B, and 22C



Figure 22A. Cherry Hill Baptist Church, (0987) door detail.



Figure 22B. Cherry Hill Baptist Church, (0987) balustrade detail.



Figure 22C. Corner of Third Avenue and Laurel Street showing Buildings 0557, 0558, 0559, and 0560.

from its architectural integrity. In fact, the present steeple is arguably more sympathetic in design than the late nineteenth-century example. (see Figures 5A, B, and C).

The church campus contains two other buildings and a cemetery. It is attractively landscaped with a number of Conway's famous live oaks and is sited directly on Kingston Lake. The cemetery is located to the east of the church along Kingston Lake and is surrounded by an iron fence. Already listed on the NRHP, the cemetery is remarkable because of the fine examples of Victorian period markers belonging to the Beaty, Buck and Graham children, which feature carved likenesses of the children. It is a popular tourist attraction and is well maintained. The buildings on the church property include a late twentieth century education building and the Colonial Revival office and education building constructed in 1956 (see Figure 21B). The latter building will reach fifty years old in the next twelve months, and should, therefore, be considered a contributing building on this property. It is an excellent example of the Colonial Revival style designed by Charles C. Benton and Sons, a firm from Wilson, North Carolina which was well known for their work in this style.

New South Associates recommends that Kingston Presbyterian Church is eligible to the NRHP under Criteria A and C. When the adjacent education building becomes historic in 2006, it should also be included as a contributing building to the NRHP property. The SCSHPO has concurred with this recommendation. See Appendix D.

CONWAY DOWNTOWN HISTORIC DISTRICT EXPANSION

The Conway Downtown Historic District was listed on the National Register in 1994. It includes buildings on both sides of Main Street between Third and Fourth Avenues as well as some buildings on the south side of Fourth Avenue, the east side of Laurel Street, and the north side of Third Avenue. While this district takes in a substantial amount of Conway's business district, it does not include all of it and there are many historic buildings outside of the NRHP district boundary.

New South Associates recommends that the Conway Downtown Historic District be expanded to include a larger part of the business district. The buildings suggested for inclusion are not as large or as ornate as those along Main Street, but they do contribute to the character of the district as a whole and are relatively unaltered. The suggested expansion essentially entails completing the block bounded by Laurel Street, Third Avenue, Main Street, and Fourth Avenue taking in seven buildings. While there are many other historic structures in the business district along Fourth Avenue and Laurel Streets, many have been radically altered (Figure 22C).

The buildings recommended for the expansion are listed below in Table 4. Figure 23 is a map of this district.

Table 4. Conway Downtown Historic District Expansion

Survey Number	Historic Name	Address	NRHP Criteria
U/51/0553		337 Main Street	A & C
U/51/554		1011, 1013, 1015 Fourth Avenue	A & C
U/51/0555	Conway Post Office	312-314 Laurel Street	A & C
U/51/0556		308 Laurel Street	A & C
U/51/0557		1028 Third Avenue	A & C
U/51/0558		1026 Third Avenue	A & C
U/51/0559		1024 Third Avenue	A & C
U/51/0560		1022 Third Avenue	A & C

These buildings are recommended as eligible under NRHP Criteria A and C because they typify historic commercial architecture in Conway and also historically contributed to the business district of the community. They are similar in style and form to the structures already listed on the NRHP. The SCSHPO has concurred with this recommendation. See Appendix D.

Within this proposed expansion is three two-story buildings (0555, 0557, and 0559) while the remainder is one-story. While there have been some alterations including the replacement of storefront windows in nearly all the structures, the parapets are unaltered. One building, the former Conway Post Office (0555), has been recently restored to its historic appearance.

It should be noted that 314 Laurel Street (0584) is cited within the proposed expansion, but should be considered non-contributing to the district as it has been altered with a new façade. It should also be noted that 326 Laurel Street originally included in Conway Downtown Historic District, was burned and a new building was constructed in its place in 2004. This new structure should be considered a non-contributing element in this district. Other buildings in the existing district were field checked and no other significant changes were noted.

FOURTH AVENUE Vacant 0552 0555 0584 0556 0560 0559 0558 THIRD AVEUE 0011 Properties Presently Included in NRHP District Proposed District Boundary Non-Contributing Properties Proposed Additions to District 0000 Identity Numbers

Figure 23
Map of Proposed Conway Downtown NRHP Expansion

CONWAYBOROUGH RESIDENTIAL HISTORIC DISTRICT

This is a large, residential historic district that includes approximately sixteen city blocks and ninetynine historic properties. The proposed district is comprised primarily of single family homes, but also contains four apartment buildings, one school, a church, and a Confederate monument. This neighborhood includes a wide range of construction dates and building styles including Queen Anne, Tudor Revival, Colonial Revival, and Mission Revival. Several buildings in this district are already listed on the NRHP and include: the Beaty-Little House (0002), the Burroughs School (0004), the J.W. Holliday House (0009), and the W.H. Winbourne House (0016).

The neighborhood was home to numerous important individuals who significantly contributed to the history of Conway. They include several physicians Dr. John Kelly Stalvey, Dr. James Archibald Sasser, Dr. Hal B. Holmes, Sr., Dr. H.L. Scarborough, and Dr. Paul Sasser; merchants William D. Gurganus, B.G. Collins, Walter A. Stilley, John C. Spivey, V.F. Platt, S.P. Hawes, M.R. Smith; bankers, William A. Freeman, Thomas Ludlam, William B. King; and politicians, H.G. Cushman, L.D. McGrath, John McDermott.

The proposed NRHP district is bounded by Main Street on the east; Fifth Avenue to the south; Beaty Street and Burroughs Street to the west; and Ninth and Tenth avenues to the north. Boundaries are based on a combination of factors: property lines, the present Conwayborough neighborhood association limits, and distinct changes in building types, conditions, and styles. Table 5 is a list of all of the contributing properties in the proposed Conwayborough Residential NRHP District. Figure 24 is a map of this district.

These buildings are eligible to the NRHP under Criteria A and C as they illustrate the broad range of architectural styles and building types historically constructed in Conway. They were also the residences of many of the most significant individuals in Conway's history. The SC SHPO concurred with this recommendation. See Appendix D.

Table 5 Contributing Properties in the Proposed Conwayborough Residential NRHP District	Table 5	Contributing	Properties in the	Proposed	Conwayborough	Residential NRHP District
---	---------	--------------	-------------------	----------	---------------	---------------------------

Survey Number	Historic Name	Address	NRHP Criteria
U/51/0002	Beaty-Little House	507 Main Street	Listed—1986
U/51/0004	Burroughs School	801 Main Street	Listed—1984
U/51/0009	J.W. Holliday House	701 Laurel Street	Listed—1986
U/51/0016	W.H. Winbourne House	1300 6 th Avenue	Listed—1986
U/51/0567	J.P. McNeill House	1203 7 th Avenue	A & C
U/51/0608		507 Elm Street	A & C
U/51/0609		505 Elm Street	A & C
U/51/0610	Kingston Presbyterian Manse	503 Elm Street	A & C
U/51/0611	Kingston Presbyterian Manse	501 Elm Street	A & C
U/51/0612		504 Beaty Street	A & C
U/51/0613		506 Beaty Street	A & C
U/51/0614	D.G. Spivey House	509 Beaty Street	A & C
U/51/0615	Dr. John Kelly Stalvey House	511 Beaty Street	A & C

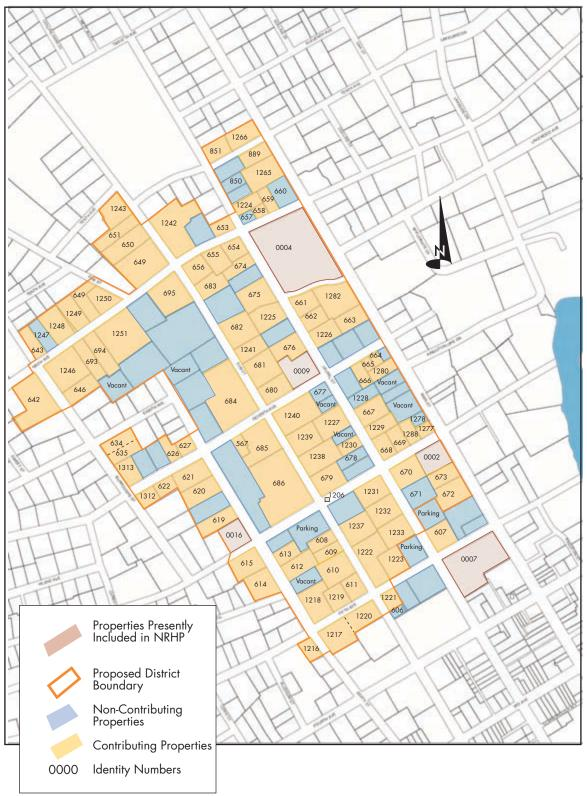
Survey Number	Historic Name	Address	NRHP Criteria
U/51/0619		603 Beaty Street	A & C
U/51/0620		607 Beaty Street	A & C
U/51/0621		609 Beaty Street	A & C
U/51/0622		1307 7 th Avenue	A & C
U/61/0626		1304 7 th Avenue	A & C
U/51/0627		1300 7 th Avenue	A & C
U/51/0634		706-708 Burroughs Street	A & C
U/51/0635		704 Burroughs Street	A & C
U/51/0642	Dr. James Archibald Sasser House	1401 9 th Avenue	A & C
U/51/0643		1310 9 th Avenue	A & C
U/51/0644		1302 9 th Avenue	A & C
U/51/0646		804 Burroughs Street	A & C
U/51/0649	Dan Taylor House	1200 9 th Avenue	A & C
U/51/0650		907 Elm Street	A & C
U/51/0651		909 Elm Street	A & C
U/51/0653		1100 9 th Avenue	A & C
U/51/0654		1101 9 th Avenue	A & C
U/51/0655	Jollie-Elliott House	1105 9 th Avenue	A & C
U/51/0656	Dr. Hal B. Holmes, Sr. House	1109 9 th Avenue	A & C
U/51/0658		1004 9 th Avenue	A & C
U/51/0659		1002 9 th Avenue	A & C
U/51/0661		706 Laurel Street	A & C
U/51/0662		704 Laurel Street	A & C
U/51/0664		1001 7 th Avenue	A & C
U/51/0665		1003 7 th Avenue	A & C
U/51/0666		1005 7 th Avenue	A & C
U/51/0667		606 Laurel Street	A & C
U/51/0668		600 Laurel Street	A & C
U/51/0669		1004 6 th Avenue	A & C
U/51/0670	Dr. H.L. Scarborough House	510 Laurel Street	A & C
U/51/0672	Henry Burroughs House	503 Main Street	A & C
U/51/0673		505 Main Street	A & C
U/51/0674		805 Laurel Street	A & C
U/51/0675	Hinson Tourist Home	801 Laurel Street	A & C
U/51/0676		703 Laurel Street	A & C
U/51/0679		1104 6 th Avenue	A & C
U/51/0680		700 Elm Street	A & C
U/51/0681	Walter Stilley, Jr. House	702 Elm Street	A & C
U/51/0682		708 Elm Street	A & C
U/51/0683	Scurry-Massey House	802 Elm Street	A & C
U/51/0684	Col. H.L. Buck House	701 Elm Street	A & C

Survey Number	Historic Name	Address	NRHP Criteria
U/51/0685	Dr. Paul Sasser House	611 Elm Street	A & C
U/51/0686	First Baptist Church	603 Elm Street	A & C
U/51/0693		1307 9 th Avenue	A & C
U/51/0694		1305 9 th Avenue	A & C
U/51/0695	Gully Store-Burroughs Hospital	805 Elm Street	A & C
U/51/0851		1006 10 th Avenue	A & C
U/51/0889		905 Main Street	A & C
U/51/1206	Confederate Monument	6 th Avenue	A & C
U/51/1216		1301 5 th Avenue	A & C
U/51/1217	William A. Freeman House	1207 5 th Avenue	A & C
U/51/1218	John C. Spivey House	1204 5 th Avenue	A & C
U/51/1219	Thomas B. Ludlam House	1202 5 th Avenue	A & C
U/51/1220		1201 5 th Avenue	A & C
U/51/1221	Mayers-McMillan-Thomas House	1107 5 th Avenue	A & C
U/51/1222	H.G. Cushman House	1108 5 th Avenue	A & C
U/51/1223	George Jenkins House	1106 5 th Avenue	A & C
U/51/1224		902 Laurel Street	A & C
U/51/1225		707 Laurel Street	A & C
U/51/1226	L.D. McGrath House	702 Laurel Street	A & C
U/51/1227	Charlie Scarborough House	609 Laurel Street	A & C
U/51/1229	Sessions-Marlowe House	604 Laurel Street	A & C
U/51/1230	Causey House	605 Laurel Street	A & C
U/51/1231	Norton-Anderson-Nye House	511 Laurel Street	A & C
U/51/1232	Norton Drug Store/Methodist Parsonage/Edward Burroughs House	509 Laurel Street	A & C
U/51/1233	McQueen-Quattlebaum House	507 Laurel Street	A & C
U/51/1237	King House	506 Elm Street	A & C
U/51/1238	William B. King House	604 Elm Street	A & C
U/51/1239		606 Elm Street	A & C
U/51/1240	V.F. Platt House	610 Elm Street	A & C
U/51/1241	W.A. Stilley, Sr. House	706 Elm Street	A & C
U/51/1242	Gurganus-Collins House	902 Elm Street	A & C
U/51/1243	Bell-Marsh House	1001 Elm Street	A & C
U/51/1246	S.P. Hawes' House	1311 9 th Avenue	A & C
U/51/1248		1306 9 th Avenue	A & C
U/51/1249	Thompson House	1304 9 th Avenue	A & C
U/51/1250	Calhoun House	1300 9 th Avenue	A & C
U/51/1251	McNeill-Bell House	1301 9 th Avenue	A & C
U/51/1265	M.R. Smith House	903 Main Street	A & C
U/51/1266		1001 Main Street	A & C

Survey Number	Historic Name	Address	NRHP Criteria
U/51/1277	Sessions-Woodward House	601 Main Street	A & C
U/51/1280		611 Main Street	A & C
U/51/1282		707 Main Street	A & C
U/51/1288		1002 6 th Avenue	A & C
U/51/1312		608 Burroughs Street	A & C
U/51/1313		1312 7 th Avenue	A & C

There are forty-one properties within this proposed district that are considered to be non-contributing either because they are not historic or have been radically altered. Inventory number 671 at 508 Laurel Street, for example, was a Victorian style house that has been brick veneered and all of its original detailing removed. There are also a few scattered empty lots and parking lots within the district. There is a pocket of non-contributing lots at the end of Beaty Street near Eighth Avenue. This street was carved into the neighborhood around 1935 and many of the buildings along Eighth Avenue have been altered and are not included in the district. The non-historic properties in this section of the district were built in the late twentieth century and set on large, wooded lots. This remained a large parcel, probably belonging to the Buck family, until the last half of the twentieth century. They do not infringe upon the integrity of the district and are sympathetic in design and construction material. Despite these intrusions, the contributing buildings do overwhelmingly outnumber the non-contributing properties.

Figure 24
Map of Proposed Conwayborough Residential NRHP District



ADDITIONAL PRESERVATION ISSUES

There are a few major buildings in Conway that are not recommended as eligible to the NRHP and some explanation is warranted here. The first is the Horry County Courthouse (1289) (see Figure 9B and C). While the central core of this building was constructed in 1908 and the rear addition was placed in 1927, the large wings on either side of the historic core were not added until 1964. While these non-historic additions are in keeping with the style and construction materials of the original building, the wings are substantial in size and detract from the historic core. Until these additions reach fifty years of age in 2014, this building is not recommended as eligible to the NRHP.

The Racepath neighborhood is also not recommended as eligible to the NRHP. While it is the oldest African-American community in Conway, much of its historic fabric has been lost in recent years due to demolition and severe alterations to its oldest structures. Many of the historic buildings in this neighborhood were, in fact, not surveyed at all because their alterations were so severe that their original fabric was unidentifiable. Only a few stores remain and many of the residences are also gone. While Cherry Hill is recommended as NRHP eligible, Bethel AME Church is not as it has been altered by a large addition on its east elevation.

RECOMMENDATIONS

The economic benefits of historic preservation have not gone unnoticed in Conway. Their Main Street program is thriving and the majority of the buildings in the core of their central business district have been renovated to resemble their original appearance. A design ordinance is in place to retain the historic character of the downtown. There are a wide variety of shops and very few empty storefronts. In spite of its proximity to a multitude of box stores, outlet malls, and shops associated with Myrtle Beach, Conway has managed to maintain an attractive and viable commercial district. The focus, however, has been on the presently listed NRHP district. While this report recommends an extension to that district, even more of the downtown could be included in this addition if alterations were made to other surrounding buildings. There is particular possibility along Third Avenue between Laurel and Elm Streets. All of the buildings on both sides of this block are historic, but many have been severely altered with new facades. Removal of these facades may one day result in the nomination of an even larger NRHP district. With these improvements, it would also be possible to tie in buildings on lower Laurel Street, namely the Buck Motor Company Building (1294) (see Figure 16A).

The huge Conwayborough neighborhood is another success story. Infill and unsympathetic additions or alterations in this architecturally and historically significant residential area, are minimal. With the establishment of a NRHP district, it is also recommended that the city develop a design ordinance to maintain the character of the neighborhood.

In other neighborhoods in Conway, particularly the Racepath and Grainger-Whittemore area, however, demolition by neglect is perhaps the largest threat. Much of the original historic fabric in the Racepath neighborhood has been lost due to extension alterations to the oldest buildings and the removal of others. The construction of the U.S. Highway 501 Bypass, which divided the

neighborhood, also disrupted its historic character. The Grainger-Whittemore area is not as old, but it is nonetheless a historic area within the African American community. The loss of the original Whittemore School and the construction of a sizable apartment complex and new housing nearby have significantly altered the historic feel of the neighborhood.

Despite these changes, it is recommended that the City of Conway develop a local historical designation program to recognize those buildings and structures that contribute to the history of the community. These buildings are not eligible to the NRHP because of alterations, but their importance should nonetheless be made aware to the public. Suggestions for local listing include: the James Lynch House (1299), associated with prominent African American businessman, James Lynch; Buck Motor Company (1294), an early, unaltered auto sales shop in downtown Conway; Horry County Courthouse (1289); Nye's Pharmacy (920); Big Planters Tobacco Warehouse (598) and Bethel AME Church (954).

A brochure of Conway's most significant historic properties is readily available and provides good information on the town. This could perhaps be expanded to include structures outside of the Conwayborough and Snow Hill neighborhoods.

Of the buildings recommended as eligible to the NRHP, Cherry Hill Baptist Church is in the most danger of demolition. The congregation has constructed a new facility adjacent to the old structure and this building stands unused and in disrepair. It is also set within feet of U.S. Highway 501 Bypass and may be suffering from structural decay due to the heavy traffic on this road. It is recommended that the neighborhood and community recognize the historical and architectural significance of this structure and take action to stabilize, if not restore, this important structure. If it is not suitable for the church's current needs, then perhaps it could be adaptively reused for a museum, community center, or other purpose that would most benefit the residents.

APPENDIX A: COMPILED INVENTORY

Surv	Survey Inventory	•		
Site No	Address/Location	Historic Name and Use	Date	Eligibility
0550	223 Main St.		c. 1920	Not Eligible
		Commercial		
0551	206 Main St.		c. 1935	Not Eligible
		Residential/Domestic		,
0552	317 Main St. / 323 Main St.		c. 1900	Not Eligible
		Commercial		•
0553	337 Main St.		c. 1950	Contributes to Listed District
		Commercial		
0554	1011, 1013, 1015 Fourth Ave.		c. 1950	Contributes to Listed District
		Commercial		
0555	312-314 Laurei St.	Conway Post Office	c. 1925	Contributes to Listed District
		Commercial		
0556	308 Laurel St.		c. 1925	Contributes to Listed District
		Commercial		
0557	1028 Third Ave.		c. 1910	Contributes to Listed District
		Commercial		
0558	1026 Third Ave.		c. 1910	Contributes to Listed District
		Commercial		
0559	1024 Third Ave.		c. 1910	Contributes to Listed District
		Commercial		
0560	1022 Third Ave.		c. 1910	Contributes to Listed District
		Commercial		
0561	1025-1027 Third Ave.		c. 1910	Not Elicible
		Commercial		
0562	927 Fourth Ave.		c. 1925	Not Eligible
		Commercial		

Site No	Address/Location	Historic Name and Use	Date	Eligibility
0563	909 Fourth Ave.	Commercial	c. 1935	Not Eligibie
0564	915 Norman Alley; 910 Third Ave.	Commercial	c. 1925	Not Eligible
0565	911 Nomnan Alley; 908 Third Ave.	Commercial	c. 1925	Not Eligible
0566	909-915 Third Ave.	Commercial	1923	Not Eligible
0567	1203 Seventh Ave.	J.P. McNeill House Residential/Domestic	c. 1915	Contributes to Eligible District
0568	900 Fourth Ave.	Residential/Domestic	c. 1900	Not Eligible
0569	Between Kingston St. and Main St. in 400 block of Kingston St.	Carolina Theater Commercial	1935-1936	Not Eligible
0220	422 Main St.	Canal Wood Company Commercial	c. 1945	Not Eligible
0571	428 Main St.	Conway Post Office Other	1935	Eligible
0572	1100 Third Ave.	Соттегсіа	c. 1910	Not Eligible
0573	1108 Third Ave.	Commercial	c. 1940	Not Eligible
0574	1112 Third Ave.	Commercial	c. 1940	Not Eligible
0575	1118 Third Ave.	Commercial	c. 1945	Not Eligible
0576	1120 Third Ave.	Commercial	c. 1945	Not Eligible
			•	

Site No	Address/Location	Historic Name and Use	Date	Eligibility
0577	307 Laurel St.		c. 1935	Not Eligible
		Commercial		
0578	307 Laurel St.		c. 1935	Not Eligible
		Commercial		
0579	315 Laurel St.		c. 1935	Not Eligible
		Commercial)
0280	317 Laurel St.		c. 1935	Not Eligible
		Commercial		,
0581	321 Laurel St.		c. 1935	Not Eligible
		Commercial		,
0582	325 Laurel St.		c. 1935	Not Eligible
		Commercial		,
0583	329-331 Laurel St.		c. 1935	Not Eligible
		Commercial		
0584	314 Laurel St.		c. 1925	Not Eligible
		Commercial		
0585	215 Laurel St.		c. 1935	Not Eligible
		Commercial		,
0586	211 Laurel St.		c. 1940	Not Eligible
		Commercial		
0587	209 Laurel St.		c. 1940	Not Eligible
		Commercial		
0588	1103-1105 Third Ave.	Gulf Super Station	1948	Not Eligible
		Commercial		
0589	1111 Third Ave.		1923	Not Eligible
		Commercial		•
0290	1115 Third Ave.		1923	Not Eligible
		Commercial)

Site No	Address/Location	Historic Name and Use	Date	Eligibility
0591	1125 Third Ave.	Commondial	c. 1935	Not Eligible
0592	1127-1129 Third Ave.	Commercial	c. 1910	Not Eligible
0593	308 Elm St.	Commercial	c. 1945	Not Eligible
0594	312 Elm St.	Commercial	c. 1945	Not Eligible
0595	319 Elm St.	Hotel Austin Charles Aux. Building Commercial	c. 1945	Not Eligible
9690	315 Elm St.	Commercial	c. 1940	Not Eligible
0597	313 Elm St.	Commercial	c. 1940	Not Eligible
0598	Fourth Ave between Beaty and Elm Streets	Big Planters Tobacco Warehouse Commercial	c. 1925	Not Eligible
0288	1001 Second Ave.	Commercial	c. 1950	Not Eligible
0090	Second Ave. between Laurel and Main Streets	Warehouse	c. 1935	Not Eligible
0601	110 Laurel St.	Potato House Commercial	c. 1925	Not Eligible
0602	104 Laurel St.	Commercial	c. 1935	Not Eligible
0603	Over Waccamaw River	Other	1927	Eligible
0603.01	Adjacent to Waccamaw River	Other		Eligible

0604 405 Beaty St. 0605 411 Beaty St. 0606 408 Elm St. 0607 1008 Fifth Ave.	aty St.	Recidential/Domactio	c. 1930	Not Eligible
	aty St.			
	aty St.			
		Residential/Domestic	с. 1940	Not Eligible
		; ;	c. 1935	Not Eligible
		Residential/Domestic		
	fth Ave.	Horry County Memorial Library	1949	Eligible
		Other		
	J.St.		c. 1935	Contributes to Eligible District
		Residential/Domestic		
0609 505 Elm St.	J.St.		c. 1935	Contributes to Elimibia District
		Residential/Domestic	} }	
0610 503 Elm St.		Kingston Presbyterian Manse	1905	Contributes to Elicible District
		Residential/Domestic		
0611 501 Elm St.	J.St.	Kingston Presbyterian Manse	1940	Contributes to Eligible District
į		Residential/Domestic		
0612 504 Beaty St.	ıty St.	James H. and Laura S. Marsh House	c. 1925	Contributes to Eligible District
		Residential/Domestic		
0613 506 Beaty St.	ıty St.		c. 1925	Contributes to Fligible District
		Residential/Domestic		
0613.01 506 Beaty St.	rty St.		c. 1935	Contributes to Eligible District
		Other		
0614 509 Beaty St.	ty St.	D.G. Spivey House	1939	Contributes to Elicible District
		Residential/Domestic		
0614.01 509 Beaty St.	ty St.		c. 1939	Contributes to Eligible District
		Other		
0615 511 Beaty St.	ty St.	Dr. John Kelly Staivey House	c. 1915	Contributes to Eliaible District
		Residential/Domestic		

Site No	Address/Location	Historic Name and Use	Date	Eligibility
0616	1303 Sixth Ave.		c. 1925	Not Eligible
		Residential/Domestic		
0616.01	1303B Sixth Ave.		c. 1950	Not Eligible
		Residential/Domestic		
0617	1308 Sixth Ave.		c. 1920	Not Eligible
		Residential/Domestic		,
0618	1302 Sixth Ave.		c. 1940	Not Eligibie
		Residential/Domestic		,
0619	603 Beaty St.		c. 1935	Contributes to Eligible District
		Residential/Domestic		
0620	607 Beaty St.		c. 1950	Contributes to Eligible District
		Residential/Domestic		
0621	609 Beaty St.		c. 1925	Contributes to Eligible District
		Residential/Domestic		3
0622	1307 Seventh Ave.		c. 1925	Contributes to Eligible District
		Residential/Domestic		
0623	609 Burroughs St.		c. 1915	Not Eligible
		Residential/Domestic		
0624	1402 Seventh Ave.		c. 1925	Not Eliaible
		Residential/Domestic		
0625	1404 Seventh Ave.		c. 1925	Not Eligible
		Residential/Domestic		
0626	1304 Seventh Ave.		c. 1925	Contributes to Eligible District
		Residential/Domestic		
0627	1300 Seventh Ave.		c. 1920	Contributes to Eligible District
ı		Residential/Domestic		
0628	701 Beaty St.		c. 1935	Not Eligible
		Residential/Domestic		

ORS2 7.05 Beary St. Residential/Domestic c. 1925 Not Eligible ORS3 7.05 Beary St. Residential/Domestic c. 1925 Not Eligible ORS3 1.301 Elighth Ave. Residential/Domestic c. 1925 Not Eligible ORS4 7.05-708 Burnughs St. Residential/Domestic c. 1930 Not Eligible ORS5 7.04 Burnughs St. Residential/Domestic c. 1940 Contributes to Eligible District ORS5 7.04 Burnughs St. Residential/Domestic c. 1940 Not Eligible ORS6 1307 Elighth Ave. Residential/Domestic c. 1940 Not Eligible ORS7 1304 Elighth Ave. Residential/Domestic c. 1940 Not Eligible ORS8 705 Burnughs St. Residential/Domestic c. 1940 Not Eligible ORS9 707 Burnughs St. Residential/Domestic c. 1940 Not Eligible ORS9 707 Burnughs St. Residential/Domestic c. 1945 Not Eligible ORS9 1401 Ninth Ave. Residential/Domestic c. 1945 Not Eligible	Site No	Address/Location	Historic Name and Use	Date	Eligibility
Residential/Domestic Residential/Domestic C 1925 801 Beray St. Residential/Domestic C 1925 1307 Eighth Ave. Residential/Domestic C 1935 1307 Eighth Ave. Residential/Domestic C 1940 1308 Eighth Ave. Residential/Domestic C 1940 1308 Eighth Ave. Residential/Domestic C 1940 1309 Eighth Ave. Residential/Domestic C 1940 1401 Ninth Ave. Residential/Domestic C 1935 I 1401 Ninth Ave. D - James Archibald Sasser House C 1935 C 1401 Ninth Ave. D - James Archibald Sasser House C 1935 C 1401 Ninth Ave. D - James Archibald Sasser House C 1935 C 1401 Ninth Ave. D - James Archibald Sasser House C 1935 C 1401 Ninth Ave. D - James Archibald Sasser House C 1935 C 1401 Ninth Ave. D - James Archibald Sasser House C 1935 C 1401 Ninth Ave. D - James Archibald Sasser House C 1935 C 1401 Ninth Ave. D - James Archibald Sasser House C 1935 C 1401 Ninth Ave. D - James Archibald Sasser House C 1935 C 1401 Ninth Ave. D - James Archibald Sasser House C 1935 C 1401 Ninth Ave. D - James Archibald Sasser House C 1935 C 1402 Ninth Ave. D - James Archibald Sasser House C 1935 C 1403 Ninth Ave. D - James Archibald Sasser House C 1935 C 1403 Ninth Ave. D - James Archibald Sasser House C 1935 C 1403 Ninth Ave. D - James Archibald Sasser House C 1935 C 1404 Ninth Ave. D - James Archibald Sasser House C 1935 C 1405 Ninth Ave. D - James Archibald Sasser House C 1935 C 1406 Ninth Ave. D - James Archibald Sasser House C 1935 C 1407 Ninth Ave. D - James Archibald Sasser House C 1935 C 1408 Ninth Ave. D - James Archibald Sasser House C 1935 C 1408 Ninth Ave. D - James Archibald Sasser	6290	703 Beaty St.		c. 1925	Not Eligible
705 Beaty St. Residential/Domestic C. 1925 1301 Eighth Ave. Residential/Domestic C. 1935 1307 Eighth Ave. Residential/Domestic C. 1935 1302 Eighth Ave. Residential/Domestic C. 1935 1302 Eighth Ave. Residential/Domestic C. 1940 1304 Eighth Ave. Residential/Domestic C. 1940 1305 Eighth Ave. Residential/Domestic C. 1940 1306 Burroughs St. Residential/Domestic C. 1945 1307 Burroughs St. Residential/Domestic C. 1945 1308 Burroughs St. Residential/Domestic C. 1945 1401 Ninth Ave. Dr. James Archibad Sasser House C. 1935 1401 Ninth Ave. Dr. James Archibad Sasser House C. 1935 1401 Ninth Ave. Dr. James Archibad Sasser House C. 1935 1401 Ninth Ave. Dr. James Archibad Sasser House C. 1935 1401 Ninth Ave. Dr. James Archibad Sasser House C. 1935 1401 Ninth Ave. Dr. James Archibad Sasser House C. 1935 1401 Ninth Ave. Dr. James Archibad Sasser House C. 1935 1402 Ninth Ave. Dr. James Archibad Sasser House C. 1935 1403 Ninth Ave. Dr. James Archibad Sasser House C. 1935 1404 Ninth Ave. Dr. James Archibad Sasser House C. 1935 1405 Ninth Ave. Dr. James Archibad Sasser House C. 1935 1406 Ninth Ave. Dr. James Archibad Sasser House C. 1935 1407 Ninth Ave. Dr. James Archibad Sasser House C. 1935 1408 Ninth Ave. Dr. James Archibad Sasser House C. 1935 1408 Ninth Ave. Dr. James Archibad Sasser House C. 1935 1409 Ninth Ave. Dr. James Archibad Sasser House C. 1935 1409 Ninth Ave. Dr. James Archibad Sasser House C. 1935 1409 Ninth Archibad Sasser House C. 1935 1409 Ninth Archibad Sasser House C. 1935 1400 Ninth Archibad Sasser House C.			Residential/Domestic		
801 Beary St. Residential/Domestic c. 1925 1307 Eighth Ave. Residential/Domestic c. 1935 706-708 Burnughs St. Residential/Domestic c. 1936 704 Burnughs St. Residential/Domestic c. 1940 1302 Eighth Ave. Residential/Domestic c. 1940 1304 Eighth Ave. Residential/Domestic c. 1946 1304 Eighth Ave. Residential/Domestic c. 1946 1304 Eighth Ave. Residential/Domestic c. 1946 1304 Eighth Ave. Residential/Domestic c. 1945 1304 Eighth Ave. Residential/Domestic c. 1945 1304 Eighth Ave. Residential/Domestic c. 1946 1304 Burnughs St. Residential/Domestic c. 1925 1401 Ninth Ave. Dr. James Archibald Sasser House c. 1935 1401 Ninth Ave. Dr. James Archibald Sasser House c. 1935	0630	705 Beaty St.	Recidential/Domactic	c. 1925	Not Eligible
1301 Eighth Ave. Residential/Domestic C. 1925 1307 Eighth Ave. Residential/Domestic C. 1935 1307 Eighth Ave. Residential/Domestic C. 1935 1302 Eighth Ave. Residential/Domestic C. 1940 1304 Eighth Ave. Residential/Domestic C. 1940 1304 Eighth Ave. Residential/Domestic C. 1945 1304 Eighth Ave. Residential/Domestic C. 1945 1304 Eighth Ave. Residential/Domestic C. 1945 1304 Eighth Ave. Residential/Domestic C. 1935 1401 Ninth Ave. Residential/Domestic C. 1935 1401 Ninth Ave. Dr. James Archibaid Sasar House C. 1935 1401 Ninth Ave. Residential/Domestic C. 1935 1401 Ninth Ave. C. 1935 1401 Ninth Ave. Dr. James Archibaid Sasar House C. 1935 1401 Ninth Ave. Dr. James Archibaid Sasar House C. 1935 1401 Ninth Ave. Dr. James Archibaid Sasar House C. 1935 1401 Ninth Ave. Dr. James Archibaid Sasar House C. 1935 1401 Ninth Ave. Dr. James Archibaid Sasar House C. 1935 1401 Ninth Ave. Dr. James Archibaid Sasar House C. 1935 1401 Ninth Ave. Dr. James Archibaid Sasar House C. 1935 1401 Ninth Ave. Dr. James Archibaid Sasar House C. 1935 1401 Ninth Ave. Dr. James Archibaid Sasar House C. 1935 1401 Ninth Ave. Dr. James Archibaid Sasar House C. 1935 1402 Dr. James Archibaid Sasar House C. 1935 1403 Dr. James Archibaid Sasar House C. 1935 1404 Dr. James D	0631	801 Beaty St.		c 1925	
1301 Eighth Ave. Residential/Domestic 1.935 1307 Eighth Ave. Residential/Domestic 1.935 704 Burroughs St. Residential/Domestic 1.935 1302 Eighth Ave. Residential/Domestic 1.946 1304 Eighth Ave. Residential/Domestic 1.945 1.940 1304 Eighth Ave. Residential/Domestic 1.925 1			Residential/Domestic	3	
1307 Eighth Ave. Residential/Domestic C. 1935 706-708 Burroughs St. Residential/Domestic C. 1935 704 Burroughs St. Residential/Domestic C. 1940 1302 Eighth Ave. Residential/Domestic C. 1940 1304 Eighth Ave. Residential/Domestic C. 1945 705 Burroughs St. Residential/Domestic C. 1925 I 707 Burroughs St. Residential/Domestic C. 1925 I 801 Burroughs St. Residential/Domestic C. 1935 I 1401 Minth Ave. Residential/Domestic C. 1935 I 1402 Eighth Ave. Residential/Domestic C. 1935 I 1403 Minth Ave. Residential/Domestic C. 1935 I 1404 Minth Ave. Residential/Domestic C. 1935 I 1405 Minth Ave. Residential/Domestic C. 1935 I 1406 Minth Ave. Residential/Domestic C. 1935 I 1407 Minth Ave. Residential/Domestic C. 1935 I 1408 Minth Ave. Residential/Domestic C. 1935 I 1409 Minth Ave. Residential/Domestic C. 1935 I 1400 Minth Ave. Residential/Domestic C. 1935 I 1401 Minth Ave. Residential/Domestic C. 1935 I 1402 Minth Ave. Residential/Domestic C. 1935 I 1403 Minth Ave. Residential/Domestic C. 1935 I 1404 Minth Ave. Residential/Domestic C. 1935 I 1405 Minth Ave. Residential/Domestic C. 1935 I 1406 Minth Ave. Residential/Domestic C. 1935 I 1407 Minth Ave. Residential/Domestic C. 1935 I 1408 Minth Ave. Residential/Domestic C. 1935 I 1409 Minth Ave. Residential/Domestic C. 1935 I 1400 Minth Ave. Residential/Domestic C. 1935 I 1400 Minth Ave. Residential/Domestic C. 1935 I 1401 Minth Ave. Residential/Domestic C. 1935	0632	1301 Eighth Ave.		c. 1925	Not Eligible
1307 Eighth Ave. Residential/Domestic C. 1935 706-708 Burnughs St. Residential/Domestic C. 1935 704 Burnughs St. Residential/Domestic C. 1940 1302 Eighth Ave. Residential/Domestic C. 1940 1304 Eighth Ave. Residential/Domestic C. 1940 1304 Eighth Ave. Residential/Domestic C. 1925 705 Burnughs St. Residential/Domestic C. 1925 801 Burnughs St. Residential/Domestic C. 1935 Dt. James Archibald Sasser House C. 1935 C. 1935 1401 Minth Ave. Dt. James Archibald Sasser House C. 1935 C. 1935 1401 Minth Ave. Residential/Domestic C. 1935 C. 1935			Residential/Domestic		
706-708 Burnoughs St. Residential/Domestic C. 1935 704 Burnoughs St. Residential/Domestic C. 1940 704 Burnoughs St. Residential/Domestic C. 1940 1304 Eighth Ave. Residential/Domestic C. 1940 800 Burnoughs St. Residential/Domestic C. 1925 I 707 Burnoughs St. Residential/Domestic C. 1935 I 801 Burnoughs St. Residential/Domestic C. 1935 I 801 Burnoughs St. Residential/Domestic C. 1935 I 801 Residential/Domestic C. 1935 I 801 Ninth Ave. Dr. James Archibald Sasser House C. 1935 C. 1935 I 802 Residential/Domestic C. 1935 C. 1935	0633	1307 Eighth Ave.		c. 1935	Not Eligible
706-708 Burroughs St. Residential/Domestic c. 1935 704 Burroughs St. Residential/Domestic 1302 Eighth Ave. Residential/Domestic 800 Burroughs St. Residential/Domestic 705 Burroughs St. Residential/Domestic 707 Burroughs St. Residential/Domestic 707 Burroughs St. Residential/Domestic 707 Burroughs St. Residential/Domestic 707 Burroughs St. Residential/Domestic 801 Burroughs St. Residential/Domestic 707 Burroughs St. Residential/Domestic 801 Burroughs St. Residential/Domestic 6. 1925 II 801 Burroughs St. Residential/Domestic 801 Burroughs St. Residential/Domestic 802 Burroughs St. Residential/Domestic 803 Burroughs St. Residential/Domestic 804 Burroughs St. Residential/Domestic 805 Burroughs St. Residential/Domestic 806 Burroughs St. Residential/Domestic 807 Burroughs St. Residential/Domestic 808 Burroughs St. Residential/Domestic 809 Burroughs St. Residential/Domestic			Residential/Domestic		•
704 Burnoughs St. Residential/Domestic C. 1940 1302 Eighth Ave. Residential/Domestic 1304 Eighth Ave. Residential/Domestic 1304 Eighth Ave. Residential/Domestic 1305 Burnoughs St. Residential/Domestic 707 Burnoughs St. Residential/Domestic 707 Burnoughs St. Residential/Domestic 707 Burnoughs St. Residential/Domestic 707 Burnoughs St. Residential/Domestic 801 Burnoughs St. Residential/Domestic 1401 Ninth Ave. Dr. James Archibald Sasser House C. 1935 C. 1935 1401 Ninth Ave. Dr. James Archibald Sasser House C. 1935 C. 1935 1401 Ninth Ave. Dr. James Archibald Sasser House C. 1935 C. 1935 1401 Ninth Ave. Dr. James Archibald Sasser House C. 1935 C. 1935	0634	706-708 Burroughs St.		c. 1935	Contributes to Eligible District
704 Burroughs St. Residential/Domestic 1302 Eighth Ave. Residential/Domestic 800 Burroughs St. Residential/Domestic 705 Burroughs St. Residential/Domestic 707 Burroughs St. Residential/Domestic 708 Burroughs St. Residential/Domestic 709 Burroughs St. Residential/Domestic 709 Burroughs St. Residential/Domestic 700 Burroughs St. Residential/Domestic	ļ		Residential/Domestic		ì
1302 Eighth Ave. Residential/Domestic c. 1940 1304 Eighth Ave. Residential/Domestic c. 1945 1305 Burroughs St. Residential/Domestic c. 1925 705 Burroughs St. Residential/Domestic c. 1925 801 Burroughs St. Residential/Domestic c. 1935 r. 1935 1401 Ninth Ave. Dr. James Archibald Sasser House c. 1935 c. 1935 Residential/Domestic c. 1935 r.	0635	704 Burroughs St.		c. 1910	Contributes to Eligible District
1302 Eightth Ave. Residential/Domestic c. 1940 1304 Eightth Ave. Residential/Domestic c. 1945 800 Burroughs St. Residential/Domestic c. 1925 705 Burroughs St. Residential/Domestic c. 1925 707 Burroughs St. Residential/Domestic c. 1935 801 Burroughs St. Residential/Domestic c. 1935 1401 Ninth Ave. Dr. James Archibald Sasser House c. 1935 Residential/Domestic c. 1935			Residential/Domestic		1
1304 Eightth Ave. Residential/Domestic c. 1940 800 Burroughs St. Residential/Domestic c. 1945 705 Burroughs St. Residential/Domestic c. 1926 707 Burroughs St. Residential/Domestic c. 1936 801 Burroughs St. Residential/Domestic c. 1935 1401 Ninth Ave. Dr. James Archibald Sasser House c. 1935 Residential/Domestic c. 1935	0636	1302 Eighth Ave.		c. 1940	Not Eligible
1304 Eighth Ave. Residential/Domestic c. 1945 800 Burroughs St. Residential/Domestic c. 1925 705 Burroughs St. Residential/Domestic c. 1925 707 Burroughs St. Residential/Domestic c. 1935 801 Burroughs St. Residential/Domestic c. 1935 1401 Ninth Ave. Dr. James Archibald Sasser House c. 1935 Residential/Domestic c. 1935			Residential/Domestic		•
800 Burroughs St. Residential/Domestic c. 1945 705 Burroughs St. Residential/Domestic c. 1925 707 Burroughs St. Residential/Domestic c. 1925 801 Burroughs St. Residential/Domestic c. 1935 1401 Ninth Ave. Dr. James Archibald Sasser House c. 1935 Residential/Domestic c. 1935	0637	1304 Eighth Ave.		c. 1940	Not Eligible
800 Burroughs St. Residential/Domestic 705 Burroughs St. Residential/Domestic 707 Burroughs St. Residential/Domestic 801 Burroughs St. Residential/Domestic 1401 Ninth Ave. Dr. James Archibald Sasser House Residential/Domestic c. 1925 c. 1926 Residential/Domestic c. 1935 Residential/Domestic			Residential/Domestic)
705 Burroughs St. Residential/Domestic 707 Burroughs St. Residential/Domestic 801 Burroughs St. Residential/Domestic 1401 Ninth Ave. Dr. James Archibald Sasser House C. 1925 C. 1935 Residential/Domestic C. 1935	0638	800 Burroughs St.		c. 1945	Not Eligible
705 Burroughs St. 707 Burroughs St. Residential/Domestic 801 Burroughs St. Residential/Domestic 1401 Ninth Ave. Residential/Domestic c. 1925 c. 1925 c. 1935 Residential/Domestic c. 1935			Residential/Domestic		,
Residential/Domestic 707 Burroughs St. Residential/Domestic 801 Burroughs St. Residential/Domestic 1401 Ninth Ave. Dr. James Archibald Sasser House c. 1925 c. 1925 c. 1935 Residential/Domestic	6290	705 Burroughs St.		c. 1925	Not Eligible
707 Burroughs St. Residential/Domestic 801 Burroughs St. Residential/Domestic 1401 Ninth Ave. C. 1935 C. 1935 Residential/Domestic C. 1935			Residential/Domestic		
801 Burroughs St. Residential/Domestic 1401 Ninth Ave. Residential/Domestic c. 1935 Residential/Domestic	0640	707 Burroughs St.		c. 1925	Not Eligible
801 Burroughs St. Residential/Domestic 1401 Ninth Ave. Dr. James Archibald Sasser House c. 1935 Residential/Domestic			Residential/Domestic		
1401 Ninth Ave. Dr. James Archibald Sasser House C. 1935 Residential/Domestic	0641	801 Burroughs St.		c. 1935	Not Eligible
1401 Ninth Ave. C. 1935 Residential/Domestic			Residential/Domestic		
	0642	1401 Ninth Ave.	Dr. James Archibald Sasser House	c. 1935	Contributes to Eligible District
			Residential/Domestic		

0643 1310 Ninth Ave. Residential/Dor 0644 1302 Ninth Ave. Residential/Dor 0645 802 Burroughs St. Residential/Dor 0646 804 Burroughs St. Residential/Dor 0647 910 Pine St. Residential/Dor 0648 1206 Ninth Ave. Dan Taylor Hou 0649 1200 Ninth Ave. Other 0650 907 Elm St. Residential/Dom 0651 909 Elm St. Residential/Dom 0652 1207 and 1209 Tenth Ave. Residential/Dom 0653 1100 Ninth Ave. Residential/Dom 0654 1101 Ninth Ave. Residential/Dom		1004	
1302 Ninth Ave. 802 Burroughs St. 910 Pine St. 1206 Ninth Ave. 1207 In 1209 Telm St. 909 Elm St. 1100 Ninth Ave. F 1107 and 1209 Tenth Ave. F 1101 Ninth Ave.		c. 1925	Contributes to Eligible District
802 Burroughs St. 910 Pine St. 1206 Ninth Ave. 1200 Ninth Ave. 907 Elm St. 909 Elm St. 7100 Ninth Ave. 71100 Ninth Ave.	Residential/Domestic	•	
802 Burroughs St. 910 Pine St. 1206 Ninth Ave. 1200 Ninth Ave. 907 Elm St. 6909 Elm St. 7100 Ninth Ave. 71101 Ninth Ave. 71101 Ninth Ave.		c. 1950	Contributes to Eligible District
802 Burroughs St. 804 Burroughs St. 1206 Ninth Ave. 1200 Ninth Ave. 907 Elm St. 909 Elm St. 1207 and 1209 Tenth Ave. F. 1100 Ninth Ave.	Residential/Domestic		,
910 Pine St. 1206 Ninth Ave. 1200 Ninth Ave. 907 Elm St. 1207 and 1209 Tenth Ave. 1100 Ninth Ave. 1101 Ninth Ave.		c. 1945	Not Eligible
910 Pine St. 1206 Ninth Ave. 1200 Ninth Ave. 907 Elm St. 909 Elm St. 81100 Ninth Ave. 81101 Ninth Ave. 81101 Ninth Ave.	Residential/Domestic		,
910 Pine St. 1206 Ninth Ave. 1200 Ninth Ave. 907 Elm St. 1207 and 1209 Tenth Ave. F 1100 Ninth Ave. F		c. 1950	Contributes to Eligible District
910 Pine St. 1206 Ninth Ave. 01 1200 Ninth Ave. 907 Elm St. 1207 and 1209 Tenth Ave. 1100 Ninth Ave.	Residential/Domestic		
1206 Ninth Ave. 1200 Ninth Ave. 301 1200 Ninth Ave. 907 Elm St. 1207 and 1209 Tenth Ave.		c. 1925	Not Eligible
1206 Ninth Ave. 1200 Ninth Ave. 307 Elm St. 909 Elm St. 1207 and 1209 Tenth Ave.	Residential/Domestic		
1200 Ninth Ave. 307 Elm St. 909 Elm St. 1207 and 1209 Tenth Ave.		c. 1925	Not Eligible
1200 Ninth Ave. 301 1200 Ninth Ave. 909 Elm St. 1207 and 1209 Tenth Ave.	Residential/Domestic		
907 Elm St. 909 Elm St. 1207 and 1209 Tenth Ave.	Dan Taylor House	c. 1940	Contributes to Eligible District
907 Elm St. 909 Elm St. 1207 and 1209 Tenth Ave. 1100 Ninth Ave.	Residential/Domestic		
907 Elm St. 909 Elm St. 1207 and 1209 Tenth Ave. 1100 Ninth Ave.		c. 1940	Contributes to Flighble District
907 Elm St. 1207 and 1209 Tenth Ave. 1100 Ninth Ave.	Other		
909 Elm St. 1207 and 1209 Tenth Ave. 1100 Ninth Ave.		c. 1935	Contributes to Eligible District
909 Elm St. 1207 and 1209 Tenth Ave. 1100 Ninth Ave.	Residential/Domestic		
1207 and 1209 Tenth Ave. 1100 Ninth Ave.		c. 1935	Contributes to Eligible District
1207 and 1209 Tenth Ave. 1100 Ninth Ave.	Residential/Domestic		
1100 Ninth Ave. 1101 Ninth Ave.		c. 1940	Not Eligible
1100 Ninth Ave.	Residential/Domestic		
1101 Ninth Ave.		c. 1935	Contributes to Eligible District
1101 Ninth Ave.	Residential/Domestic		
		c. 1955	Contributes to Eligible District
Residential/Dom	Residential/Domestic		•
0655 1105 Ninth Ave. Jollie-Elliott House	Jollie-Elliott House	c. 1858	Contributes to Eligible District
Residential/Dom	Residential/Domestic		

Site No	Address/Location	Historic Name and Use	Date	Eligibility
0656	1109 Ninth Ave.	Dr. Hal B. Holmes House	c. 1945	Contributes to Eligible District
		Residential/Domestic		
290	900 Laurel St.		c. 1930	Not Eligible
		Residential/Domestic		
0658	1004 Ninth Ave.		c. 1935	Contributes to Eligible District
		Residential/Domestic		7
0659	1002 Ninth Ave.		c. 1910	Contributes to Eligible District
		Residential/Domestic		3
0990	901 Main St.		c. 1935	Not Eligible
		Residential/Domestic		
0661	706 Laurel St.		c. 1935	Contributes to Eligible District
-		Residential/Domestic	-	
0661.01	706 Laurel St.		c. 1935	Contributes to Effaible District
		Other		
0662	704 Laurel St.		c. 1910	Contributes to Eliaible District
		Residential/Domestic		
0663	705 Main St.		c. 1925	Not Eligible
		Residential/Domestic		
0664	1001 Seventh Ave.		c. 1940	Contributes to Flicible District
		Residential/Domestic		
0665	1003 Seventh Ave.		c. 1925	Contributes to Eligible District
		Residential/Domestic		
9990	1005 Seventh Ave.		c. 1925	Contributes to Eligible District
		Residential/Domestic		•
2990	606 Laurel St.		c. 1930	Contributes to Eligible District
		Residential/Domestic		
9990	600 Laurel St.		c. 1950	Contributes to Eligible District
		Residential/Domestic		1

OR72 DI SON Main St. Readdental/Domestic C. 1900 Contributes to Eligible District OR72 DI SON Main St. PREADMENTIONNESSIC c. 1900 Not Eligible District OR72 DI SON Main St. Readdental/Domestic c. 1900 Contributes to Eligible District OR72 DI SON Main St. Franklin Burrought Mouse c. 1900 Contributes to Eligible District OR72 DI SON Main St. Franklin Burrought Mouse c. 1900 Contributes to Eligible District OR72 DI SON Main St. Franklin Burrought Mouse gassge c. 1900 Contributes to Eligible District OR72 DI SON Main St. Franklin St. Contributes to Eligible District OR72 DI SON Main St. Franklin St. Contributes to Eligible District OR72 DI SON Main St. Franklin St. C. 1900 Contributes to Eligible District OR72 DI SON Main St. Readertala/Domestic c. 1900 Contributes to Eligible District OR72 DI SON Main St. Readertala/Domestic c. 1900 Contributes to Eligible District OR72 DI Laurel St. Readertala/Domestic c. 1900 Contributes to Eligible District OR77 St. Laurel St. Readertala/Domestic </th <th>Site No</th> <th>Address/Location</th> <th>Historic Name and Use</th> <th>Date</th> <th>Eligibility</th>	Site No	Address/Location	Historic Name and Use	Date	Eligibility
Still Laurel St. Residential/Domestic	6990	1004 Sixth Ave.		c. 1935	Contributes to Eligible District
SOB Laurel St. Dr. H.L. Scarborough House Residential/Domestic C. 1900			Residential/Domestic		
Residential/Domestic Residential/Domestic C. 1900	0670	510 Laurel St.	Dr. H.L. Scarborough House	1919	Contributes to Eligible District
509 Laurel St. Residential/Domestic C. 1900			Residential/Domestic		ı
So3 Main St. Henry Burroughs House C. 1940	1290	508 Laurel St.		c. 1900	Not Eligible
S03 Main St. Henry Burroughs House Residential/Domestic Franklin Burroughs House outbuilding C. 1900			Residential/Domestic		,
Residential/Domestic Franklin Burroughs House outbuilding C. 1900	0672	503 Main St.	Henry Burroughs House	c. 1940	Contributes to Eligible District
104 State State Franklin Burroughs House outbuilding C. 1900			Residential/Domestic		
Other Residential/Domestic C. 1925 C.	0672.01	503 Main St.	Franklin Burroughs House outbuilding	c. 1900	Contributes to Eliaible District
Other Henry Burroughs House garage c. 1925 505 Main St. Residential/Domestic c. 1925 01 505 Main St. Residential/Domestic c. 1925 805 Laurel St. Hinson Tourist Home c. 1930 801 Laurel St. Residential/Domestic c. 1940 703 Laurel St. Residential/Domestic c. 1948 613 Laurel St. Residential/Domestic c. 1948 Residential/Domestic c. 1930 Residential/Domestic c. 1948			Other		
Other c. 1925 305 Main St. Residential/Domestic c. 1925 301 So5 Main St. Other c. 1925 302 Laurel St. Residential/Domestic c. 1930 703 Laurel St. Residential/Domestic c. 1940 613 Laurel St. Residential/Domestic c. 1946 603 Laurel St. Residential/Domestic c. 1948 Residential/Domestic c. 1930 c. 1948 Residential/Domestic c. 1930 c. 1930	0672.02	503 Main St.	Henry Burroughs House garage	c. 1940	Contributes to Eligible District
505 Main St. Residential/Domestic c. 1925 .01 505 Main St. Other c. 1925 805 Laurel St. Residential/Domestic c. 1940 703 Laurel St. Residential/Domestic c. 1950 613 Laurel St. Residential/Domestic c. 1948 603 Laurel St. Residential/Domestic c. 1948 1104 Sixth Ave. Residential/Domestic c. 1930			Other		
Residential/Domestic C. 1925 805 Laurel St. Residential/Domestic 801 Laurel St. Hinson Tourist Home 703 Laurel St. Residential/Domestic 613 Laurel St. Residential/Domestic 603 Laurel St. Residential/Domestic 603 Laurel St. Residential/Domestic 603 Laurel St. Residential/Domestic 804 Laurel St. Residential/Domestic 805 Laurel St. Residential/Domestic 806 Laurel St. Residential/Domestic 807 Laurel St. Residential/Domestic 808 Laurel St. Residential/Domestic 809 Laurel St. Residential/Domestic 800 Laurel St. Residential/Domesti	0673	505 Main St.		c. 1925	Contributes to Elicible District
Of 505 Main St. Other c. 1925 805 Laurel St. Residential/Domestic c. 1930 801 Laurel St. Hinson Tourist Home Residential/Domestic c. 1940 703 Laurel St. Residential/Domestic c. 1950 613 Laurel St. Residential/Domestic c. 1948 603 Laurel St. Residential/Domestic c. 1948 Residential/Domestic c. 1948 r. 1948 Residential/Domestic c. 1948 r. 1948			Residential/Domestic		
805 Laurel St. Residential/Domestic c. 1930 801 Laurel St. Hinson Tourist Home Residential/Domestic c. 1940 703 Laurel St. Residential/Domestic c. 1950 613 Laurel St. Residential/Domestic c. 1948 603 Laurel St. Residential/Domestic c. 1948 1104 Sixth Ave. Residential/Domestic c. 1930	0673.01	505 Main St.		c. 1925	Contributes to Eligible District
805 Laurel St. Residential/Domestic c. 1930 801 Laurel St. Hinson Tourist Home Residential/Domestic c. 1940 703 Laurel St. Residential/Domestic c. 1950 613 Laurel St. Residential/Domestic c. 1948 603 Laurel St. Residential/Domestic c. 1948 1104 Sixth Ave. Residential/Domestic c. 1930			Other		
Residential/Domestic Hinson Tourist Home C. 1940	0674	805 Laurel St.		c. 1930	Contributes to Elicible District
801 Laurel St. Hinson Tourist Home Residential/Domestic c. 1940 703 Laurel St. Residential/Domestic c. 1950 613 Laurel St. Residential/Domestic c. 1948 603 Laurel St. Residential/Domestic c. 1948 1104 Sixth Ave. Residential/Domestic c. 1930			Residential/Domestic		
Residential/Domestic C. 1950	9290	801 Laurel St.	Hinson Tourist Home	c. 1940	Contributes to Elicible District
703 Laurel St. 613 Laurel St. Residential/Domestic 603 Laurel St. Residential/Domestic 1104 Sixth Ave. Residential/Domestic c. 1948 c. 1948			Residential/Domestic		
613 Laurel St. Residential/Domestic 603 Laurel St. Robert Scarborough II House Residential/Domestic 1104 Sixth Ave. Residential/Domestic c. 1948 c. 1948	9290	703 Laurel St.		c. 1950	Contributes to Eligible District
613 Laurel St. Residential/Domestic 603 Laurel St. Robert Scarborough II House Residential/Domestic 1104 Sixth Ave. Residential/Domestic c. 1948 c. 1930			Residential/Domestic		
603 Laurel St. Robert Scarborough II House Residential/Domestic 1104 Sixth Ave. Residential/Domestic c. 1948 c. 1930	2290	613 Laurel St.		c. 1915	Not Eligible
603 Laurel St. Residential/Domestic 1104 Sixth Ave. Residential/Domestic c. 1948 Residential/Domestic			Residential/Domestic		,
1104 Sixth Ave. c. 1930 Residential/Domestic	0678	603 Laurel St.	Robert Scarborough II House	c. 1948	Not Eligible
1104 Sixth Ave. c. 1930 Residential/Domestic	i		Residential/Domestic		•
	6290	1104 Sixth Ave.		c. 1930	Contributes to Eliable District
			Residential/Domestic		

Site No	Address/Location	Historic Name and Use	Date	Eligibility
0690	700 Elm St.	Baptist Church Manse Residential/Domestic	c. 1945	Contributes to Eligible District
0681	702 Elm St.	Walter A. Stilley, Jr. House Residential/Domestic	c. 1927	Contributes to Eligible District
0681.01	702 Elm St.	Walter A. Stilley, Jr. House Residential/Domestic	c. 1940	Contributes to Eligible District
0682	708 Elm St.	Residential/Domestic	1930	Contributes to Eligible District
0683	802 Elm St.	Scurry-Massey House Residential/Domestic	c. 1935	Contributes to Eligible District
0684	701 Elm St.	Colonel H.L. Buck House Residential/Domestic	1929	Contributes to Eligible District
0685	611 Elm St.	Dr. Paul Sasser House Residential/Domestic	c. 1935	Contributes to Eligible District
9890	603 Elm St.	First Baptist Church Other	1951	Contributes to Eligible District
0686.01	603 Elm St.	First Baptist Church Education Building Other	1939	Contributes to Eligible District
0687	800 Fifth Ave.	Collins A. Spivey House Residential/Domestic	c. 1935	Not Eligible
9890	906 Fifth Ave.	Residential/Domestic	c. 1950	Not Eligible
6890	502 Main St.	Residential/Domestic	c. 1900	Not Eligible
0690		Residential/Domestic	c. 1910	Not Eligible
0691	901 Sixth Ave.	Residential/Domestic	c. 1910	Not Eligible

ORES SOAT Kingston SL. Colorind James S. Duserbury House C. 1935 Countbuses to Eligible Diserted 0684 1307 Ninth Ave. Residential/Domestic c. 1935 Countbuses to Eligible Diserted 0685 1307 Ninth Ave. Residential/Domestic c. 1930 Countbuses to Eligible Diserted 0686 8105 Elm St. Guilly Stree - Burnough's Hospital c. 1923 Not Eligible Diserted 0687 916 Kingston Lake Dr. Lake Dr. Lake Dr. Lake Dr. Not Eligible 0688 916 Kingston Lake Dr. Residential/Domestic c. 1925 Not Eligible 0689 916 Kingston Lake Dr. Residential/Domestic c. 1925 Not Eligible 0689 916 Kingston Lake Dr. Residential/Domestic c. 1925 Not Eligible 0700 910 Kein St. Residential/Domestic c. 1925 Not Eligible 0701 920 Severith Ave. Residential/Domestic c. 1926 Not Eligible 0702 720 Main St. Residential/Domestic c. 1926 Not Eligible 0704 710 Main St. Residen	Site No	Address/Location	Historic Name and Use	Date	Eligibility
1305 Ninth Ave. Residential/Domestic C. 1935 1305 Ninth Ave. Residential/Domestic C. 1940 1305 Ninth Ave. Residential/Domestic C. 1940 1305 Ninth Ave. Residential/Domestic C. 1925 1305 Seventh Ave. Residential/Domestic C. 1925 1305 Seventh Ave. Residential/Domestic C. 1925 1306 Main St. Residential/Domestic C. 1925 1307 Main St. Residential/Domestic C. 1925 N 1307 Main St. Residential/Domestic C. 1925 N 1308 Main St. Residential/Domestic C. 1925 N 1308 Main St. Residential/Domestic C. 1925 N 1309 Seventh Ave. Residential/Domestic C. 1925 N 1309 Main St. Residenti	0692	504 Kingston St.	Colonel James S. Dusenbury House	c. 1936	Not Eligible
1305 Ninth Ave. Residential/Domestic C. 1935 1305 Ninth Ave. Residential/Domestic C. 1940 1305 Ninth Ave. Residential/Domestic C. 1925 1305 Skingston Lake Dr. Residential/Domestic C. 1925 1305 Kingston Lake Dr. Residential/Domestic C. 1925 1305 Main St. Residential/Domestic C. 1925 1305 Reventh Ave. Residential/Domestic C. 1925 1306 Main St. Residential/Domestic C. 1925 1307 Main St. Residential/Domestic C. 1925 1308 Main St. Residential/Domestic C. 1925 1309 Main St. Residential/Domestic C. 1925 1309 Main St. Residential/Domestic C. 1925 1300 Main St. Residential/Domestic C.			Residential/Domestic	j	
Fasidential/Domestic Residential/Domestic C : 1940	0693	1307 Ninth Ave.		c. 1935	Contributes to Eligible District
1305 Ninth Ave. Residential/Domestic Cutify Store - Burroughs Hospital Cutify Store - Burroughs Hospital Cutify Store - Burroughs Hospital Residential/Domestic Cutify Store - Burroughs Hospital Cutify Store - Burroughs Cutify Store - Bur			Residential/Domestic		
Sesidential/Domestic Cauly Store - Burroughs Hospital C. 1970	0694	1305 Ninth Ave.		c. 1940	Contributes to Eligible District
Son Seiner St. Gully Store - Burnoughs Hospital C. 1870			Residential/Domestic		•
8905 Kingston Lake Dr. Jerry Cox House Residential/Domestic C. 1925 1925 Residential/Domestic C. 1935 1926 Main St. Residential/Domestic C. 1925 1927 Residential/Domestic C. 1925 1928 Residential/Domestic C. 1925 1929 Seventh Ave. Residential/Domestic C. 1925 1920 Seventh Ave. Residential/Domestic C. 1925 1920 Seventh Ave. Residential/Domestic C. 1925 1920 Main St. Residential/Domestic C. 1925 1920 Main St. Residential/Domestic C. 1925 1920 Main St. Residential/Domestic C. 1925 P. Main St. Residential/Domestic C. 1940 P. Main St. Residential/Domestic C. 1942 P. Main St. P. Main St. Residential/Domestic C. 1942 P. Main St. P. Main St. Residential/Domestic C. 1942 P. Main St. P.	0695	805 Elm St.	Gully Store - Burroughs Hospital	c. 1870	Contributes to Eligible District
905 Kingston Lake Dr. Jarry Cox House C. 1925			Residential/Domestic		
Sesidential/Domestic Residential/Domestic C. 1935 C. 1925	9690	905 Kingston Lake Dr.	Jerry Cox House	c. 1925	Not Eligible
Flesidential/Domestic C. 1925 Flesidential/Domestic Residential/Domestic C. 1925 Flesidential/Domestic C. 1925 903. 905. 907 Seventh Ave. Residential/Domestic C. 1936 901 Seventh Ave. Residential/Domestic C. 1925 902 Seventh Ave. Residential/Domestic C. 1925 700 Main St. Residential/Domestic C. 1925 710 Main St. Residential/Domestic C. 1940 P. Residential/Domestic			Residential/Domestic		
Residential/Domestic Residential/Domestic C. 1925 610 Main St. Residential/Domestic C. 1925 903. 905. 907 Seventh Ave. Residential/Domestic C. 1935 700 Main St. Residential/Domestic C. 1925 702 Main St. Residential/Domestic C. 1925 710 Main St. Residential/Domestic C. 1940 710 Main St. Residential/Domestic C. 1942 N. Other 710 Main St. St. Paul's Episcopal Church Education Building C. 1942 N. Other 710 Main St. St. Paul's Episcopal Church Education Building C. 1942 N. Other 710 Main St. St. Paul's Episcopal Church Education Building C. 1942 N. Other 710 Main St. St. Paul's Episcopal Church Education Building C. 1942 N. Other 710 Main St. St. Paul's Episcopal Church Education Building C. 1942 N. Other 710 Main St. St. Paul's Episcopal Church Education Building C. 1942 N. Other 710 Main St. St. Paul's Episcopal Church Education Building C. 1942 N. Other 710 Main St. St. Paul's Episcopal Church Education Building C. 1942 N. Other 710 Main St. St. Paul's Episcopal Church Education Building C. 1942 N. Other 710 Main St. St. Paul's Episcopal Church Education Building C. 1942 N. Other 710 Main St. St. Paul's Episcopal Church Education Building C. 1942 N. Other 710 Main St. St. Paul's Episcopal Church Education Building C. 1944 N. Other 710 Main St. St. Paul's Episcopal Church Education Building C. 1944 N. Other 710 Main St. St. Paul's Episcopal Church Education Building C. 1944 N. Other 710 Main St. St. Paul's Episcopal Church Education Building C. 1944 N. Other 710 Main St. St. Paul's Episcopal Church Education Building C. 1944 N. Other 710 Main St. St. Paul's Episcopal Church Education Building C. 1944 N. Other 710 Main St. St. Paul's Episcopal Church Education Building C. 1944 N. Other 710 Main St. St. Paul's Episcopal Church Education Building C. 1944 N. Other 710 Main	2690	916 Kingston Lake Dr.		c. 1935	Not Eligible
610 Main St. Residential/Domestic C. 1925 903. 905. 907 Seventh Ave. Residential/Domestic C. 1935 901 Seventh Ave. Residential/Domestic C. 1925 700 Main St. Residential/Domestic C. 1940 P. Residential/Domestic C. 1940 P. A. A. Residential/Domestic C. 1940 P. A.			Residential/Domestic		ì
Residential/Domestic C. 1925 903, 905, 907 Seventh Ave. Residential/Domestic 900 Seventh Ave. Residential/Domestic 900 Seventh Ave. Residential/Domestic 900 Seventh Ave. Residential/Domestic 700 Main St. Residential/Domestic 702 Main St. Residential/Domestic 702 Main St. Residential/Domestic 702 Main St. Residential/Domestic 704 Main St. Residential/Domestic 705 Main St. Residential/Domestic 706 Main St. Residential/Domestic 707 Main St. Residential/Domestic 708 Main St. Residential/Domestic 709 Main St. Residential/Domestic 700 Main St. Resident	8690	608 Main St.		c. 1925	Not Eligible
Residential/Domestic Residential/Domestic C. 1925 903, 905, 907 Seventh Ave. Residential/Domestic 900 Seventh Ave. Residential/Domestic 900 Seventh Ave. Residential/Domestic 700 Main St. Residential/Domestic 702 Main St. Residential/Domestic 702 Main St. Residential/Domestic 704 Main St. Residential/Domestic 705 Main St. Residential/Domestic 706 Main St. Residential/Domestic 707 Main St. Residential/Domestic 708 Main St. St. Paul's Episoopal Church Education Building C. 1942 P. 1942 709 Main St. Other Other 709 Main St. St. Paul's Episoopal Church Education Building C. 1942 P. 1942 709 Main St. Other Other 709 Main St. St. Paul's Episoopal Church Education Building C. 1942 P. 1942 709 Main St. St. Paul's Episoopal Church Education Building C. 1942 P. 1942 709 Main St. St. Paul's Episoopal Church Education Building C. 1942 P. 1943 P. 1944			Residential/Domestic		
803, 905, 907 Seventh Ave. Residential/Domestic 901 Seventh Ave. Residential/Domestic 700 Main St. Residential/Domestic 702 Main St. Residential/Domestic 702 Main St. Residential/Domestic 704 Main St. Residential/Domestic 705 Main St. Residential/Domestic 706 Main St. Residential/Domestic 707 Main St. Residential/Domestic 708 Main St. Residential/Domestic 710 Main St.	6690	610 Main St.		c. 1925	Not Eligible
903, 905, 907 Seventh Ave. Residential/Domestic 900 Seventh Ave. Residential/Domestic 700 Main St. Residential/Domestic 702 Main St. Residential/Domestic 702 Main St. Residential/Domestic 702 Main St. Residential/Domestic 710 Main St. Residential/Domestic 710 Main St. Residential/Domestic 710 Main St. Residential/Domestic 710 Main St. Other			Residential/Domestic		
Residential/Domestic C. 1910	0020	903, 905, 907 Seventh Ave.		c. 1935	Not Eligible
901 Seventh Ave. Residential/Domestic 700 Main St. Residential/Domestic 702 Main St. Residential/Domestic 710 Main St. St. Paul's Episcopal Church Education Building C. 1925 C. 1925 C. 1925 C. 1925 C. 1925 C. 1925 C. 1940 P. Residential/Domestic C. 1940 C. 1940 P. Daul's Episcopal Church Education Building C. 1942 C. 1942			Residential/Domestic		
900 Seventh Ave. Residential/Domestic 700 Main St. Residential/Domestic 702 Main St. Residential/Domestic 710 Main St. St. Paul's Episcopal Church Education Building Co. 1925 Co. 1940	0701	901 Seventh Ave.		c. 1910	Not Elicible
900 Seventh Ave. Residential/Domestic 700 Main St. Residential/Domestic 702 Main St. Residential/Domestic 702 Main St. Residential/Domestic 710 Main St. Other			Residential/Domestic		
700 Main St. Residential/Domestic 702 Main St. Residential/Domestic 7.10 Main St. St. Paul's Episcopal Church Education Building c. 1940 C. 1940 Other	0702	900 Seventh Ave.		c. 1925	Not Eligible
700 Main St. Residential/Domestic 702 Main St. Residential/Domestic 710 Main St. St. Paul's Episcopal Church Education Building C. 1942 Other			Residential/Domestic		
702 Main St. c. 1940 Residential/Domestic 710 Main St. St. Paul's Episcopal Church Education Building c. 1942 Other	0703	700 Main St.		c. 1925	Not Eligible
702 Main St. Residential/Domestic 710 Main St. St. Paul's Episcopal Church Education Building c. 1942 Other			Residential/Domestic		
710 Main St. St. Paul's Episcopal Church Education Building c. 1942 Other	0704	702 Main St.		c. 1940	Not Eligible
710 Main St. St. Paul's Episcopal Church Education Building c. 1942 Other			Residential/Domestic		
	0705	710 Main St.	St. Paul's Episcopal Church Education Building	c. 1942	Not Eligible
			Other		

Site No	Address/Location	Historic Name and Use	Date	Eligibility
9020	907 Lakewood Ave.	McMillan House	1930	Not Eligible
		Residential/Domestic		
0706.01	907 Lakewood Ave.	McMillan House garage	c. 1930	Not Eligible
		Other		
0707	905 Applewhite Ln.	Bamhill - Weston - Godfrey House	c. 1847	Not Eligible
		Residential/Domestic		
0708	904 Kingston Lake Dr.	Edwin J. Sherwood House	1910	Not Eligible
		Residential/Domestic		•
0708.01	904 Kingston Lake Dr.		c. 1910	Not Eligible
		Other		
0200	605 Lakeside Dr.	James H. (Jimmy) Burroughs House	1927	Not Eligible
		Residential/Domestic		
0709.01	605 Lakeside Dr.		c. 1930	Not Eligible
		Other		
0710	610 Lakeside Dr.		c. 1925	Not Eligible
		Residential/Domestic		1
0711	700 Lakeside Dr.	Jack Burroughs House	c. 1935	Not Eligible
		Residential/Domestic)
0712	504 Lakewood Ave.		c. 1945	Not Eliable
		Residential/Domestic.		
0713	500 Lakewood Ave.		c. 1945	Not Eligible
		Residential/Domestic		
0714	Lakeside Ave.		1869	Not Eligible
		Other		
0715	507 Ninth Ave.		c. 1940	Not Eligible
		Residential/Domestic		•
0716	702 Lakeside Dr.	Dr. C.L. Busbee House	c. 1935	Not Eligible
		Residential/Domestic		

Site No	Address/Location	Historic Name and Use	Date	Eligibility
0717	900 Lakeside Dr.	DesidontialDemocitie	c. 1925	Not Eligible
0718	904 Lakeside Dr.		c. 1950	Not Eligible
		Residential/Domestic		
0719	513 Tenth Ave.		c. 1940	Not Eligible
		Residential/Domestic		
0720	511 Tenth Ave.		c. 1940	Not Eligible
		Residential/Domestic		
0721	503 Tenth Ave.		c. 1950	Not Eligible
		Residential/Domestic		•
0722	903 Hart St.		c. 1940	Not Eligible
		Residential/Domestic		•
0723	500 Ninth Ave.		c. 1940	Not Eligible
		Residential/Domestic		,
0724	417 Tenth Ave.		c. 1950	Not Eligible
		Residential/Domestic)
0725	410 Tenth Ave.		c. 1945	Not Eligible
		Residential/Domestic		•
0726	506 Tenth Ave.		c. 1940	Not Eligible
		Residential/Domestic		
0727	508 Tenth Ave.		c. 1950	Not Eligible
		Residential/Domestic		
0728	1006 Lakeside Dr.		c. 1940	Not Eligible
		Residential/Domestic		
0729	1007 Hart St.		c. 1940	Not Eligible
		Residential/Domestic		,
0220	500 Eleventh Ave.		c. 1940	Not Eligible
		Residential/Domestic		þ

Site No	Address/Location	Historic Name and Use	Date	Eligibility
0731	1100 Hart St.		c. 1940	Not Eligible
		Residential/Domestic		3
0732	1102 Hart St.		c. 1940	Not Eligible
		Residential/Domestic		
0733	1108 Hart St.		с. 1940	Not Eligible
		Kesidential/Lomestic		
0734	1107 Hart St.		c. 1940	Not Eligible
		Residential/Domestic		
0735	514 Eleventh Ave.		c. 1940	Not Eliaible
		Residential/Domestic		
0736	1101 Lakeside Dr.		c. 1940	Not Eligible
		Residential/Domestic		9
0737	1005 Lakeside Dr.		c. 1940	Not Eliable
		Residential/Domestic		
0738	1001 Lakeside Dr.		c. 1940	Not Elicible
1		Residential/Domestic		
0739	907 Lakeside Dr.		c. 1940	Not Eliable
		Residential/Domestic		
0740	905 Lakeside Dr.		c. 1940	Not Eligible
		Residential/Domestic		
0741	903 Lakeside Dr.		c. 1940	Not Eliaible
		Residential/Domestic		
0742	901 Lakeside Dr.	Raiph Marhis House	1935	Not Eligible
		Residential/Domestic		,
0742.01	901 Lakeside Dr.	Raiph Mathis House garage and apartment	c. 1940	Not Eliaible
		Other		
0743	701 Lakeside Dr.	R.T. Edwards House	c. 1935	Not Eligible
		Residential/Domestic		

0744 1002 Cast St. Residential/Domestic C. 1925 Not Eligible 0746 1100 Cast St. Residential/Domestic C. 1925 Not Eligible 0747 1100 Cast St. Residential/Domestic C. 1925 Not Eligible 0748 1112 Coulins St. Residential/Domestic C. 1925 Not Eligible 0749 305 Eleventh Ave. Residential/Domestic C. 1925 Not Eligible 0750 305 Eleventh Ave. Residential/Domestic C. 1925 Not Eligible 0751 305 Eleventh Ave. Residential/Domestic C. 1925 Not Eligible 0752 305 Tivelith Ave. Residential/Domestic C. 1925 Not Eligible 0753 305 Tivelith Ave. Residential/Domestic C. 1925 Not Eligible 0755 307 Tivelith Ave. Residential/Domestic C. 1925 Not Eligible 0755 307 Tivelith Ave. Residential/Domestic C. 1935 Not Eligible 0756 308 Tivelith Ave. Residential/Domestic C. 1930 Not Eligible 0756 <th>Site No</th> <th>Address/Location</th> <th>Historic Name and Use</th> <th>Date</th> <th>Eligibility</th>	Site No	Address/Location	Historic Name and Use	Date	Eligibility
Residential/Domestic Residential/Domestic 1940	0744	1002 Oak St.		c. 1925	Not Eligible
1006 Main St. Residential/Domestic 1940			Residential/Domestic		
1109 Oak St. Residential/Domestic C. 1925 1112 Collins St. Residential/Domestic C. 1925 1112 Collins St. Residential/Domestic C. 1940 1006 Main St. Residential/Domestic C. 1930 1105 Collins St. Residential/Domestic C. 1930 1105 Collins St. Residential/Domestic C. 1940 1105 Main St. Residential/Domestic C. 1940 1105 Main St. Residential/Domestic C. 1940 1106 Main St. Residential/Dome	0745	1006 Oak St.	Residential/Domestic	1940	Not Eligible
1112 Collins St. Residential/Domestic C. 1925 112 Collins St. Residential/Domestic C. 1925 112 Collins St. Residential/Domestic C. 1940 1105 Collins St. Residential/Domestic C. 1930 1106 Collins St. Residential/Domestic C. 1935 1106 Collins St. Residential/Domestic C. 1935 1106 Collins St. Residential/Domestic C. 1935 1107 Collins St. Residential/Domestic C. 1935 1108 Collins St. Residential/Domestic C. 1935 1109 Collins St. Residential/Domestic C. 1935 1109 Collins St. Residential/Domestic C. 1935 1109 Main St. Residential/Domestic C. 1935 1100 Main St. Resident	0746	1109 Oak St.	Residential/Domestic	c. 1925	Not Eligible
806 Eleventh Ave. Residential/Domestic C. 1925 806 Eleventh Ave. Residential/Domestic C. 1925 806 Eleventh Ave. Residential/Domestic C. 1930 807 Eleventh Ave. Residential/Domestic C. 1930 807 Eleventh Ave. Residential/Domestic C. 1925 807 Eleventh Ave. Residential/Domestic C. 1925 807 Eleventh Ave. Residential/Domestic C. 1925 907 Twelfth Ave Residential/Domestic C. 1930 106 Main St. Residential/Domestic C. 1935 P. Residential/Domestic C. 1936 P. Residential/Domestic C. 1930 P. Residen	0747	801 Tweifth Ave.	Residential/Domestic	c. 1925	Not Eligible
808 Eleverith Ave. Residential/Domestic c. 1940 805 Eleventh Ave. Residential/Domestic c. 1925 807 Eleventh Ave. Residential/Domestic c. 1910 807 Eleventh Ave. Residential/Domestic c. 1940 903 Twelfth Ave. Residential/Domestic c. 1925 1106 Main St. Residential/Domestic c. 1930 1006 Main St. Residential/Domestic c. 1935 1004 Tenth Ave. Residential/Domestic c. 1930	0748	1112 Collins St.	Residential/Domestic		Not Eligible
806 Eleventh Ave. Residential/Domestic c. 1925 805 Eleventh Ave. Residential/Domestic c. 1910 807 Eleventh Ave. Residential/Domestic c. 1925 903 Twelfth Ave. Residential/Domestic c. 1925 1106 Collins St. Residential/Domestic c. 1935 1006 Main St. Residential/Domestic c. 1935 1004 Tenth Ave. Residential/Domestic c. 1935 1006 Main St. Residential/Domestic c. 1950	0749	808 Eleventh Ave.	Residential/Domestic	c. 1940	Not Eligible
805 Eleventh Ave. Residential/Domestic 903 Twelffth Ave. Residential/Domestic 901 Twelffth Ave Residential/Domestic 1105 Collins St. Residential/Domestic 1006 Main St. Residential/Domestic	0750	806 Eleventh Ave.	Residential/Domestic	c. 1925	Not Eligible
807 Eleventh Ave. Residential/Domestic 901 Twelfth Ave Residential/Domestic 901 Twelfth Ave Residential/Domestic 1105 Collins St. Residential/Domestic 1006 Main St. Residential/Domestic c. 1935 1 Residential/Domestic c. 1935 1 Residential/Domestic c. 1935 1 Residential/Domestic	0751	805 Eleventh Ave.	Residential/Domestic	c. 1930	Not Eligible
903 Twelfth Ave. Residential/Domestic 1105 Collins St. Residential/Domestic 1006 Main St. Residential/Domestic 1006 Main St. Residential/Domestic 2. 1935 Residential/Domestic 3. 1935 Residential/Domestic 3. 1935	0752	807 Eleventh Ave.	Residential/Domestic	c. 1910	Not Eligible
901 Twelfth Ave Residential/Domestic 1105 Collins St. Residential/Domestic 1006 Main St. Residential/Domestic c. 1935 c. 1935 Residential/Domestic 904 Tenth Ave. Residential/Domestic	0753	903 Twelfth Ave.	Residential/Domestic	c. 1925	Not Eligible
1105 Collins St. Residential/Domestic 1006 Main St. Residential/Domestic 904 Tenth Ave. Residential/Domestic c. 1935 c. 1950	0754	901 Tweifth Ave	Residential/Domestic	c. 1925	Not Eligible
1006 Main St. Residential/Domestic 904 Tenth Ave. Residential/Domestic	0755	1105 Collins St.	Residential/Domestic	c. 1940	Not Eligible
904 Tenth Ave. c. 1950 Residential/Domestic	0756	1006 Main St.	Residential/Domestic	c. 1935	Not Eligible
	0757		Residential/Domestic	c. 1950	Not Eligible

Site No	Address/Location	Historic Name and Use	Date	Eligibility
0758	902 Tenth Ave.		c. 1930	Not Eligible
		Residential/Domestic		
0759	806 Tenth Ave.	Residential/Domestic	c. 1950	Not Eligible
02/0	807 Tenth Ave.	RacidantialDomactio	c. 1945	Not Eligible
0761	907 Collins St.	Residential/Domestic	c. 1940	Not Eligible
0762	908 Ninth Ave.	Residential/Domestic	c. 1935	Not Eligible
0763	906 Ninth Ave.	Residential/Domestic	c. 1940	Not Eligible
0764	910 Lakewood Ave.	Residential/Domestic	c. 1950	Not Eligible
0765	804 Main St.	Residential/Domestic	c. 1925	Not Eligible
0766	902 Twelfth Ave.	Residential/Domestic	c. 1925	Not Eligible
0767	900 Twelfth Ave.	Residential/Domestic	c. 1935	Not Eligible
0768	804 Tweifth Ave.	Residential/Domestic	c. 1925	Not Eligible
6920	714 Twelfth Ave.	Residential/Domestic	1941	Not Eligible
0770	708 Twelfth Ave.	Creel Oil and Gas Company Commercial	c. 1925	Not Eligible
0770.01	708 Twelfth Ave.	Creel Oil and Gas Company Shop Other	c. 1925	Not Eligible

OTTO 0.2 TOS Twalfth Ave. Commercial c. 1925 Not Eligible OTTO 0.3 TOS Twalfth Ave. Commercial c. 1925 Not Eligible OTTO 0.4 TOS Twalfth Ave. Residential/Domestic c. 1930 Not Eligible OTT \$60 Twelfth Ave. Residential/Domestic c. 1960 Not Eligible OTT \$60 Twelfth Ave. Residential/Domestic c. 1960 Not Eligible OTT \$1205 Lakestide Dr. Commercial c. 1960 Not Eligible OTT Fifteenth Ave. Residential/Domestic c. 1960 Not Eligible OTT Fifteenth Ave. Residential/Domestic c. 1960 Not Eligible OTT Fifteenth Ave. Residential/Domestic c. 1948 Not Eligible OTT T15 Fifteenth Ave. Residential/Domestic c. 1960 Not Eligible OTT T15 Fifteenth Ave. Residential/Domestic c. 1960 Not Eligible OTT T15 Fifteenth Ave. Residential/Domestic c. 1960 Not Eligible OTS T15 Fiftee	Site No	Address/Location	Historic Name and Use	Date	Eligibility
Commercial Commercia	0770.02			c. 1925	Not Eligible
10.03 7.08 Twelfth Ave. Commercial C. 1925 5.06 Twelfth Ave. Residential/Domestic C. 1930 I 5.06 Twelfth Ave. Residential/Domestic C. 1950 I 5.00 Twelfth Ave. Residential/Domestic C. 1950 I 5.00 Twelfth Ave. Residential/Domestic C. 1950 I 12.05 Lateside Dr. Commercial Commercial Fifteenth Ave. Commercial Fifteenth Ave. Shifting House Commercial Commerci			Commercial		
206 Twelfth Ave. Commercial Commercial	0770.03			c. 1925	Not Eligible
506 Twelffth Ave. Commercial Commercia			Commercial		
506 Twetfth Ave. Residential/Domestic c. 1940	0770.04			c. 1925	Not Eligible
502 Twelfth Ave. Residential/Domestic C. 1940			Commercial		
Soz Twelfth Ave. Residential/Domestic C. 1950	0771	506 Twelfth Ave.		c. 1940	Not Eligible
502 Twentth Ave. Residential/Domestic c. 1950			Residential/Domestic		
Son Twertiff Ave. Residential/Domestic C. 1950	0772	502 Twelfth Ave.		c. 1950	Not Eligible
1205 Lakeside Dr. Residential/Domestic Commercial			Residential/Domestic		•
Au6 Twelfth Ave. Residential/Domestic 1205 Lakeside Dr. Commercial Commer	0773	500 Twelfth Ave.		c. 1950	Not Eliable
406 Twelfth Ave. Residential/Domestic c. 1950 1205 Lakeside Dr. Commercial c. 1930 700 Fourteenth Ave. Mctver-Shaw Lumber Company 1946 Fifteenth Ave. Commercial c. 1948 101 Fifteenth Ave. Shrimp House c. 1948 710 Fifteenth Ave. Residential/Domestic c. 1950 712 Fifteenth Ave. Residential/Domestic c. 1950 716 Fifteenth Ave. Residential/Domestic c. 1950			Residential/Domestic		
1205 Lakeside Dr. Commercial Commercia	0774	406 Twelfth Ave.		c. 1950	Not Eligible
1205 Lakeside Dr. Commercial c. 1930 700 Fourteenth Ave. Mictiver-Shaw Lumber Company 1946 Fifteenth Ave. Commercial c. 1948 71 Fifteenth Ave. Shrimp House c. 1948 710 Fifteenth Ave. Residential/Domestic c. 1950 715 Fifteenth Ave. Residential/Domestic c. 1950 716 Fifteenth Ave. Residential/Domestic c. 1950			Residential/Domestic		
Commercial 1946 T00 Fourteenth Ave. Michier-Shaw Lumber Company 1946 Fifteenth Ave. Horry County Ice Company c. 1948 .01 Fifteenth Ave. Shrimp House c. 1948 710 Fifteenth Ave. Residential/Domestic c. 1950 712 Fifteenth Ave. Residential/Domestic c. 1950 716 Fifteenth Ave. Residential/Domestic c. 1950	0775	1205 Lakeside Dr.		c. 1930	Not Eliaible
700 Fourteenth Ave. McIver-Shaw Lumber Company 1946 Commercial Commercial c. 1948 .01 Fifteenth Ave. Shrimp House c. 1948 710 Fifteenth Ave. Residential/Domestic c. 1950 716 Fifteenth Ave. Residential/Domestic c. 1950 716 Fifteenth Ave. Residential/Domestic c. 1950			Commercial		
Fifteenth Ave. Horry County Ice Company C. 1948	92.20	700 Fourteenth Ave.		1946	Not Eligible
Fifteenth Ave. Horry County Ice Company c. 1948 .01 Fifteenth Ave. Shrimp House c. 1948 710 Fifteenth Ave. Residential/Domestic c. 1950 712 Fifteenth Ave. Residential/Domestic c. 1950 716 Fifteenth Ave. Residential/Domestic c. 1950			Commercial		,
Commercial Commercial c. 1948 710 Fifteenth Ave. Residential/Domestic c. 1950 712 Fifteenth Ave. Residential/Domestic c. 1950 716 Fifteenth Ave. Residential/Domestic c. 1950	77.70	Fifteenth Ave.		c. 1948	Not Eligible
Of Fifteenth Ave. Shrimp House c. 1948 710 Fifteenth Ave. Residential/Domestic c. 1950 712 Fifteenth Ave. Residential/Domestic c. 1950 716 Fifteenth Ave. Residential/Domestic c. 1950			Commercial		•
710 Fifteenth Ave. Residential/Domestic 712 Fifteenth Ave. Residential/Domestic 716 Fifteenth Ave. Residential/Domestic 716 Fifteenth Ave. C. 1950	0777.01	Fifteenth Ave.	Shrimp House	c. 1948	Not Eligible
710 Fifteenth Ave. Residential/Domestic 712 Fifteenth Ave. Residential/Domestic 716 Fifteenth Ave. Residential/Domestic c. 1950			Commercial		1
712 Fifteenth Ave. Residential/Domestic 716 Fifteenth Ave. Residential/Domestic c. 1950	0778	710 Fifteenth Ave.		c. 1950	Not Eliable
712 Fifteenth Ave. Residential/Domestic 716 Fifteenth Ave. C. 1950 C. 1950 Residential/Domestic			Residential/Domestic		
Residential/Domestic 716 Fifteenth Ave. C. 1950 Residential/Domestic	6220	712 Fifteenth Ave.		c. 1950	Not Eligible
716 Fifteenth Ave. C. 1950 Residential/Domestic			Residential/Domestic		
	0220	716 Fifteenth Ave.		c. 1950	Not Eligible
			Residential/Domestic		

Site No	Address/Location	Historic Name and Use	Date	Eligibility
0781	718 Fifteenth Ave.		c. 1950	Not Eligible
		Residential/Domestic		
0782	720 Fifteenth Ave.		c. 1950	Not Eligible
		Residential/Domestic		
0783	1401 "A" St.		c. 1950	Not Eligible
		Residential/Domestic		
0784	716 Fourteenth Ave.		c. 1950	Not Eligible
		Residential/Domestic		,
0785	1204 Main St.		c. 1935	Not Eligible
		Residential/Domestic		,
0786	1206 Main St.	Charles B. Edwards House	c. 1940	Not Eligible
		Residential/Domestic		•
0787	1208 Main St.		c. 1935	Not Eligible
		Residential/Domestic		
0788	1300 Main St.		c. 1935	Not Eligible
		Residential/Domestic		1
0789	East side of Main St. between Fifteenth and Sixteenth Ave.		c. 1925	Not Eligible
		Residential/Domestic		
0620	1506 Main St.	Hucks and Washington Furniture Store	c. 1950	Not Eligible
		Commercial		
0791	900 Fifteenth Ave.		c. 1945	Not Eliable
		Residential/Domestic		,
0792	903 Fifteenth Ave.	Masonic Lodge	1948	Not Eliaible
		Other		
0793	801 Fifteenth Ave.		c. 1945	Not Fliaible
		Residential/Domestic		
0794	1502 Oak St.		c. 1945	Not Eliaible
		Residential/Domestic		

Site No	Address/Location	Historic Name and Use	Date	Eligibility
0795	900 Sixteenth Ave.	Donny Thompkins House	c. 1945	Not Eligible
		Residential/Domestic		
9620	1510 McKeithan St.		c. 1940	Not Eligibie
		Residential/Domestic		
0797	1502 McKeithan St.		c. 1950	Not Eligible
		Residential/Domestic		
0798	712 Fifteenth Ct.		c. 1950	Not Eligible
		Residential/Domestic		
0799	809 Fifteenth Ct.		c. 1950	Not Eligible
		Residential/Domestic		
0800	803 Fifteenth Ct.		c. 1950	Not Eligible
ļ		Residential/Domestic		1
0801	801 Fifteenth Ct.		c. 1950	Not Eligible
		Residential/Domestic		1
0802	711 Fifteenth Ct.		c. 1945	Not Eligible
		Residential/Domestic		•
0803	709 Fifteenth Ct.		c. 1949	Not Eliable
		Residential/Domestic		
0804	705 Fifteenth Ct.		c. 1940	Not Eligible
		Residential/Domestic		
0805	701 Fifteenth Ct.		c. 1950	Not Eligible
		Residential/Domestic		
9080	709 Fourteenth Ave.		c. 1950	Not Eligible
		Residential/Domestic		
2080	705 Fifteenth Ave.		c. 1950	Not Eligible
		Residential/Domestic		•
8080	709 Fifteenth Ave.		c. 1950	Not Eligible
		Residential/Domestic		

0809	711 Fifteenth Ave			
	Ave.	!	c. 1950	Not Eligible
		Residential/Domestic		
0810 14	1404 "A" St.	RacidantialDomactio	c. 1950	Not Eligible
0811 71	719 Fourteenth Ave.	Racidantia/Domactio	c. 1950	Not Eligible
0812 71	713 Fourteenth Ave.		c. 1950	Not Eligible
		Residential/Domestic		
0813 71	711 Fourteenth Ave.		c. 1950	Not Eligible
		Residential/Domestic		1
0814 17	1705 McKeithan St.	Dr. Ed Norton House	c. 1920	Not Eligible
		Residential/Domestic		
0815 60	609 Eighteenth Ave.		1939	Not Eligible
		Residential/Domestic		
0816 18	1801 Sessions St.		c. 1940	Not Eligible
		Residential/Domestic		,
0817 18	1800 Sessions St.		c. 1940	Not Eliaible
		Residential/Domestic		
0818 60	606 Eighteenth Ave.		c. 1940	Not Eligible
		Residential/Domestic		
0819 60;	602 Eighteenth Ave.		c. 1940	Not Eligible
		Residential/Domestic		3
0820 18(1800 McDermott St.		c. 1940	Not Eligible
		Residential/Domestic		
0821 60	601 Eighteenth Ave.		c. 1940	Not Eligible
		Residential/Domestic		1
0822 170	1705 McDermott St.		c. 1940	Not Eliable
		Residential/Domestic		

Site No	Address/Location	Historic Name and Use	Date	Eligibility
0823	1704 Main St.		c. 1950	Not Eligible
		Commercial		
0824	603 Sixteenth Ave.	Aberdeen Manufacturing	c. 1950	Not Eligible
		Commercial		
0825	407 Lakeland Dr.		c. 1935	Not Eligible
		Residential/Domestic		
0826	405 Lakeland Dr.		c. 1940	Not Eligible
		Residential/Domestic		
0827	403 Lakeland Dr.		c. 1935	Not Eligible
		Residential/Domestic		,
0828	Lakeland Dr. at Winding Rd.		c. 1940	Not Eligible
		Residential/Domestic		•
0829	305 Lakeland Dr.		c. 1940	Not Eligible
		Residential/Domestic		•
0830	210 Jessamine St.		c. 1945	Not Eligible
		Residential/Domestic		,
0830,01	210 Jessamine St.		c. 1945	Not Eligible
		Other		•
0831	202 Jessamine St.		c. 1945	Not Eligible
		Residential/Domestic		,
0832	205 Jessamine St.		1949	Not Eligible
		Residential/Domestic		•
0833	1205 Lakeland Dr.		c. 1950	Not Eligible
		Residential/Domestic		•
0834	100 Park Ave.		c. 1940	Not Eligible
		Residential/Domestic		
0835	201 Lakeland Dr.		c. 1950	Not Eligible
		Residential/Domestic		·

Site No	Address/Location	risionic name and Use	Date	Eligibility
0836	406 Lakeland Dr.		c. 1951	Not Eligible
		Residential/Domestic		
0836.01	406 Lakeland Dr.		c. 1951	Not Eligible
		Other		
0837	402 Lakeland Dr.		c. 1947	Not Eligible
		Residential/Domestic		
0838	1001 Winding Rd.		c. 1951	Not Eligible
		Residential/Domestic		
0839	210 Lakeland Dr.		c. 1949	Not Eligible
		Residential/Domestic		,
0840	208 Lakeland Dr.		c. 1940	Not Eligible
		Residential/Domestic		
0840.01	208 Lakeland Dr.		c. 1940	Not Eliable
		Other		·
0841	401 Tweifth Ave.		c. 1950	Not Elioible
		Residential/Domestic		
0842	1008 Winding Rd.		c. 1950	Not Eligible
		Residential/Domestic		,
0843	305 Twelfth Ave.		c. 1946	Not Eligible
		Residential/Domestic		,
0844	1009 Snowhill Dr.		c. 1947	Not Eligible
		Residential/Domestic		
0845	403 Twelfth Ave.		c. 1955	Not Eligible
		Residential/Domestic		•
0846	305 Lakeland Dr.		c. 1950	Not Eligible
		Residential/Domestic		,
0847	210 Busbee St.	Pecidential/Domostia	c. 1953	Not Eligible
		Nesider Half Domestic		

0848 1309 Snowhill Dr. 0850 210 McGrath Ave. 0851 1006 Laurel St. 0852 1004 Laurel St. 0853 1006 Laurel St. 0854 1002 Eleventh Ave.	Jr. ve.	Residential/Domestic Residential/Domestic Residential/Domestic Residential/Domestic	c. 1952 c. 1954 c. 1935 c. 1940	Not Eligible Not Eligible Contributes to Eligible District Not Eligible Not Eligible
	Ve.	Residential/Domestic Residential/Domestic Residential/Domestic Residential/Domestic	c. 1954 c. 1935 c. 1940 c. 1940	Not Eligible Contributes to Eligible District Not Eligible Not Eligible
	Ave.	Residential/Domestic Residential/Domestic Residential/Domestic	c. 1954 c. 1935 c. 1940 c. 1940	Not Eligible Contributes to Eligible District Not Eligible Not Eligible
	Ave.	Residential/Domestic Residential/Domestic Residential/Domestic	c. 1935 c. 1935 c. 1940	Not Eligible Contributes to Eligible District Not Eligible Not Eligible
	Ave.	Residential/Domestic Residential/Domestic Residential/Domestic	c. 1935 c. 1935 c. 1940	Not Eligible Contributes to Eligible District Not Eligible Not Eligible
	dve.	Residential/Domestic Residential/Domestic Residential/Domestic	c. 1935 c. 1940	Contributes to Eligible District Not Eligible Not Eligible
	Ave.	Residential/Domestic Residential/Domestic Residential/Domestic	c. 1935 c. 1940	Contributes to Eligible District Not Eligible Not Eligible
	Ave.	Residential/Domestic Residential/Domestic Residential/Domestic	c. 1940	Not Eligible
	dve.	Residential/Domestic Residential/Domestic	c. 1940	Not Eligible Not Eligible
	Jve.	Residential/Domestic Residential/Domestic	c. 1940	Not Eligible
	Ave.	Residential/Domestic	c. 1940	Not Eligible
	dve.	Residential/Domestic		3
	lve. Ave.			
	Ave.		c. 1940	Not Eliable
	4ve.	Residential/Domestic		
			c. 1945	Not Elicible
		Residential/Domestic		7
0856 1108 Laurel St.			c. 1940	Not Eligible
		Residential/Domestic		
0857 1005 Twelfth Ave.	øj		c. 1945	Not Eligible
		Residential/Domestic		
0858 1204 Laurel St.			c. 1945	Not Eliable
		Residential/Domestic		•
0859 1302 Laurel St.			c. 1940	Not Eliaibie
		Residential/Domestic)))
0860 1400 Laurel St. (a	1400 Laurel St. (and Fourteenth Ave.)		c. 1940	Not Eligible
		Residential/Domestic)
0861 1500 Laurel St.			c. 1935	Not Eligible
		Residential/Domestic		,

Site No	Address/Location	Historic Name and Use	Date	Eligibility
0862	1504 Laurel St.		c. 1940	Not Eligible
		Residential/Domestic		
0863	1506 Laurel St.		c. 1940	Not Eligible
		Residential/Domestic		
0864	1502 Laurel St.		c. 1940	Not Eligible
		Residential/Domestic		1
0865	1516 Laurel St.		c. 1940	Not Eligible
		Residential/Domestic)
9980	1502 Elm St.		c. 1940	Not Eligible
		Residential/Domestic		•
0867	1500 Elm St.		c. 1950	Not Eligible
		Residential/Domestic		
0868	Thirteenth Ave. and West Alley		c. 1940	Not Eligible
		Residential/Domestic		1
0869	1104 Twelfth Ave.		c. 1940	Not Eligible
		Residential/Domestic		
0870	1200 Collins Park St.		c. 1940	Not Eligible
		Residential/Domestic		•
0871	1201 Twelfth Ave.		c. 1940	Not Eligible
		Residential/Domestic		
0872	1000 Burroughs St.		c. 1925	Not Eligible
		Residential/Domestic		
0873	1006 Burroughs St.		c. 1925	Not Eligible
		Residential/Domestic		•
0874	1005 Burroughs St.	John Long House	c. 1925	Not Eligible
		Residential/Domestic		,
0875	1011 Burroughs St.		c. 1920	Not Eligible
		Residential/Domestic		

Site No	Address/Location	Historic Name and Use	Date	Eligibility
0876	1013 Burroughs St.		c. 1940	Not Eligible
		Residential/Domestic		
0877	1020 Pine St.		c. 1925	Not Eligible
		Residential/Domestic		
0878	1302 Forest View Rd.		c. 1940	Not Eligible
		Residential/Domestic		
0879	1100 Buck St.		c. 1950	Not Eligible
		Residential/Domestic		
0880	1010 Buck St.	Henry Lee and Dorothy H. Buck III House	1939	Not Eligible
		Residential/Domestic		•
0881	1006 Buck St.		c. 1935	Not Eligible
		Residential/Domestic		•
0882	1600 Ninth Ave.	Conway Hospital	c. 1950	Not Eligible
		Other		•
0883	1500 Ninth Ave.		c. 1925	Not Eligible
		Residential/Domestic		
0884	1402 Ninth Ave.		c. 1935	Not Eligible
		Residential/Domestic		
0885	1411 Tenth Ave.		c. 1920	Not Eligible
•		Residential/Domestic		
0886	1413 Tenth Ave.		c. 1925	Not Eligible
		Residential/Domestic		i
0887	1416 Tenth Ave.		c. 1940	Not Eligible
		Residential/Domestic		
0888	1412 Tenth Ave.		c. 1920	Not Eligible
		Residential/Domestic		
0889	905 Main St.		c. 1935	Contributes to Eligible District
		Residential/Domestic		•

Site No	Address/Location	Historic Name and Use	Date	Eligibility
0880	1003 Main St.		c. 1940	Not Eligible
		Residential/Domestic		
0891	1005 Main St.		c. 1950	Not Eligible
		Residential/Domestic		
0892	1007 Main St.		c. 1940	Not Eligible
		Residential/Domestic		
0893	1101 Main St.		c. 1945	Not Eligibie
		Residential/Domestic		,
0894	1103 Main St.		c. 1940	Not Eligible
		Residential/Domestic		1
0895	1105 Main St.		c. 1940	Not Eligible
		Residential/Domestic		1
9680	1201 Main St.		c. 1940	Not Eligible
		Residential/Domestic		
0897	1209 Main St.		c. 1940	Not Eligible
		Residential/Domestic)
0898	1305 Main St.		c. 1940	Not Eligible
		Residential/Domestic		
0899	1505 Main St.		c. 1935	Not Eligible
		Residential/Domestic		,
0060	1507 Main St.		c. 1935	Not Eligible
		Residential/Domestic		
0901	1515 Main St.		c. 1945	Not Eligible
		Residential/Domestic		
0902	1005 Sixteenth Ave.		c. 1940	Not Eligible
		Residential/Domestic		
0903	1409 Laurel St.		c. 1945	Not Eligible
		Residential/Domestic		

0904 1405 Laurel St. Reaidential/Demestic c. 1940 Not Eligible 0905 1401 Laurel St. Residential/Demestic c. 1940 Not Eligible 0907 1205 Laurel St. Residential/Demestic c. 1940 Not Eligible 0907 1205 Laurel St. Residential/Demestic c. 1950 Not Eligible 0908 1201 Laurel St. Residential/Demestic c. 1950 Not Eligible 0909 1104 Seventeenth Ave. Residential/Demestic c. 1930 Not Eligible 0910 1114 Seventeenth Ave. Residential/Demestic c. 1930 Not Eligible 0912 1104 Seventeenth Ave. Residential/Demestic c. 1930 Not Eligible 0913 1616 Elm St. Residential/Demestic c. 1935 Not Eligible 0914 1616 Elm St. Residential/Demestic c. 1935 Not Eligible 0915 1607 Park View Rd. Residential/Demestic c. 1935 Not Eligible 0916 1607 Park View Rd. Residential/Demestic c. 1935 Not Eligible 0917 1700 Statemth Ave. Residential/Demestic c. 1935 Not Eligible 0917 1700 Statemth Ave. Residential	Site No	Address/Location	Historic Name and Use	Date	Eligibility
1209 Laurel St. Residential/Domestic C. 1945 1209 Laurel St. Residential/Domestic C. 1945 1209 Edurel St. Residential/Domestic C. 1950 1209 Edurel St. Residential/Domestic C. 1930 1104 Seventeenth Ave. Residential/Domestic C. 1925 1111 Seventeenth Ave. Residential/Domestic C. 1926 1114 Seventeenth Ave. Residential/Domestic C. 1926 1115 Seventeenth Ave. Residential/Domestic C. 1926 1116 Elm St. Residential/Domestic C. 1926 1117 Seventeenth Ave. Collins Park C. 1926 1117 Seventeenth Ave. Collins Park C. 1926 1117 Seventeenth Ave. Collins Park C. 1926 1118 Seventeenth Ave. Collins Park C. 1926 1119 Sixteenth Ave. Collins Park C. 1930 1110 Sixteenth Ave. C. 1930 C. 1930 1110 Sixteenth Ave. C. 1930 C. 1930 C. 1930 1111 Seventeenth Ave. C. 1930 C. 1930 C. 1930 1111 Seventeenth Ave. C. 1930	0904	1405 Laurel St.		c. 1935	Not Eligible
1206 Laurel St. Residential/Domestic C. 1940 1206 Laurel St. Residential/Domestic C. 1950 1206 Laurel St. Residential/Domestic C. 1950 1201 Laurel St. Residential/Domestic C. 1930 1104 Seventeenth Ave. Residential/Domestic C. 1925 1114 Seventeenth Ave. Residential/Domestic C. 1925 1704 Elm St. Residential/Domestic C. 1926 1605 Park View Rd. Residential/Domestic C. 1939 1605 Park View Rd. Residential/Domestic C. 1939 1605 Park View Rd. Residential/Domestic C. 1939 1709 Stateenth Ave. Colline Park Residential/Domestic C. 1935 N. Residential/Domesti			Residential/Domestic		
1209 Laurel St. Residential/Domestic C. 1945	0905	1401 Laurel St.		c. 1940	Not Eligible
1205 Laurel St. Residential/Domestic C. 1950 1201 Laurel St. Residential/Domestic C. 1930 1201 Laurel St. Residential/Domestic C. 1930 1104 Seventeenth Ave. Residential/Domestic C. 1925 1111 Seventeenth Ave. Residential/Domestic C. 1920 1114 Seventeenth Ave. Residential/Domestic C. 1920 1106 Elm St. Residential/Domestic Collins Park Residential/Domestic Collins Park Residential/Domestic C. 1935 1607 Park View Rd. Residential/Domestic C. 1935 N 1608 Park View Rd. Residential/Domestic C. 1939 N 1608 Park View Rd. Residential/Domestic Residential/Domestic C. 1935 N 1608 Park View Rd. Residential/Domestic C. 1935 N 1608 Park View Rd. Residential/Domestic C. 1935 N 1608 Park View Rd. Residential/Domestic C. 1935 N 1609 Park View Rd. Residential/Domestic C. 1935 N			Residential/Domestic		
1205 Laurel St. Residential/Domestic C. 1950	9060	1209 Laurel St.		c. 1945	Not Eligible
1205 Laurel St. Residential/Domestic C. 1950 1201 Laurel St. Residential/Domestic C. 1930 1104 Seventeenth Ave. Residential/Domestic C. 1930 1111 Seventeenth Ave. Residential/Domestic C. 1925 1104 Elm St. Residential/Domestic C. 1925 1605 Park View Rd. Residential/Domestic C. 1935 1605 Park View Rd. Residential/Domestic Residential/Domestic C. 1935 1309 Sixteenth Ave. Residential/Domestic C. 1935 1309 Sixteenth Ave. Residential/Domestic C. 1935 1309 Sixteenth Ave. Collins Park Residential/Domestic C. 1935 1309 Sixteenth Ave. Collins Park Residential/Domestic C. 1935 1309 Sixteenth Ave. Collins Park Residential/Domestic Residential/Domestic C. 1935 1309 Sixteenth Ave. Dr. Joe Smith House C. 1935 Residential/Domestic C. 1935 P. Re			Residential/Domestic		
1201 Laurel St. Residential/Domestic c. 1930 1104 Seventeenth Ave. Residential/Domestic c. 1925 1111 Seventeenth Ave. Residential/Domestic c. 1930 1114 Seventeenth Ave. Residential/Domestic c. 1925 1704 Elm St. Residential/Domestic c. 1925 1616 Elm St. Residential/Domestic c. 1925 1601 Sixteenth Ave. Collins Park Collins Park	2060	1205 Laurel St.		c. 1950	Not Eligible
1101 Laurel St. Residential/Domestic C. 1925 1104 Seventeenth Ave. Residential/Domestic C. 1925 1111 Seventeenth Ave. Residential/Domestic C. 1926 I 1114 Seventeenth Ave. Residential/Domestic C. 1926 I 1104 Elm St. Residential/Domestic C. 1926 I 1616 Elm St. Residential/Domestic Collins Park Coll			Residential/Domestic		,
1114 Seventeenth Ave. Residential/Domestic C. 1925 1114 Seventeenth Ave. Residential/Domestic C. 1926 1114 Seventeenth Ave. Residential/Domestic C. 1926 1704 Elm St. Residential/Domestic Collins Park	8060	1201 Laurel St.		c. 1930	Not Eligible
1104 Seventeenth Ave. Residential/Domestic C. 1925 1114 Seventeenth Ave. Residential/Domestic 1114 Seventeenth Ave. Residential/Domestic 1104 Seventeenth Ave. Residential/Domestic 1114 Seventeenth Ave. Residential/Domestic 1114 Seventeenth Ave. Collins Park Residential/Domestic 1616 Elm St. Residential/Domestic 1607 Park View Rd. Residential/Domestic 1605 Park View Rd. Residential/Domestic 1606 Park View Rd. Residential/Domestic 1608 Sixteenth Ave. Dr. Joe Smith House 1609 Residential/Domestic Residential/Domestic 1609 Residential/Residential/Domestic Residential/Residential/Residential/Residential/Residential/Residential/Residential/Residential/Residential/Residential/Residential/Residential/Residential/Residential/Residential/Residenti			Residential/Domestic		•
1111 Seventeenth Ave. Residential/Domestic C. 1930 1114 Seventeenth Ave. Residential/Domestic C. 1925 1704 Elm St. Residential/Domestic Collins Park Collins Collins Park Collins Col	6060	1104 Seventeenth Ave.		c. 1925	Not Eligible
1111 Seventeenth Ave. Residential/Domestic C. 1925 1114 Seventeenth Ave. Residential/Domestic C. 1926 1704 Elm St. Residential/Domestic Collins Park Collins Collins Park Collins Collins Collins Park Collins Park			Residential/Domestic		
1114 Seventeenth Ave. Residential/Domestic C. 1925 1704 Elm St. Residential/Domestic C. 1926 1616 Elm St. Residential/Domestic Collins Park Collins Park Collins Park View Rd. Residential/Domestic Residential/Domestic Got Park View Rd. Residential/Domestic Got Sixteenth Ave. Collins Park Got Park View Rd. Residential/Domestic Got Park View Rd. Got Park View Rd. Residential/Domestic Got Park View Rd. Got Park View Rd. Residential/Domestic Got Park View Rd. Got Park View Rd. Got Park View Rd. Residential/Domestic Got Park View Rd. Got Park View Rd.	0910	1111 Seventeenth Ave.		c. 1930	Not Eligible
Tit 4 Seventeenth Ave. Residential/Domestic c. 1925 1704 Elm St. Residential/Domestic c. 1926 1616 Elm St. Residential/Domestic c. 1935 1601 Sixteenth Ave. Collins Park Other c. 1936 1607 Park View Rd. Residential/Domestic c. 1940 1605 Park View Rd. Residential/Domestic c. 1939 1309 Sixteenth Ave. Dr. Joe Smith House c. 1955 1309 Sixteenth Ave. Dr. Joe Smith House c. 1955			Residential/Domestic		,
1704 Elm St. Residential/Domestic c. 1920 1616 Elm St. Residential/Domestic c. 1925 1601 Sixteenth Ave. Collins Park Other c. 1935 1607 Park View Rd. Residential/Domestic c. 1940 1605 Park View Rd. Residential/Domestic 1939 1309 Sixteenth Ave. Dr. Joe Smith House c. 1955 1309 Sixteenth Ave. Pr. Joe Smith House c. 1955	0911	1114 Seventeenth Ave.		c. 1925	Not Eliqible
1704 Elm St. Residential/Domestic 1616 Elm St. Residential/Domestic 1601 Sixteenth Ave. Collins Park Other 1605 Park View Rd. Residential/Domestic 1309 Sixteenth Ave. Dr. Joe Smith House Residential/Domestic Residential/Domestic 1309 Sixteenth Ave. C. 1920 C. 1925 C. 1935 C. 1935 C. 1940 Residential/Domestic Residential/Domestic Residential/Domestic Residential/Domestic			Residential/Domestic		1
1616 Elm St. Residential/Domestic c. 1925 1601 Sixteenth Ave. Collins Park Other c. 1935 1607 Park View Rd. Residential/Domestic c. 1940 1605 Park View Rd. Residential/Domestic 1939 1309 Sixteenth Ave. Dr. Joe Smith House c. 1955 Residential/Domestic Residential/Domestic c. 1955	0912	1704 Elm St.		c. 1920	Not Eligible
1616 Elm St. Residential/Domestic 1601 Sixteenth Ave. Collins Park Other 1607 Park View Rd. Residential/Domestic 1309 Sixteenth Ave. Collins Park Other Collins Park Other Collins Park Other Residential/Domestic 1309 Sixteenth Ave. C. 1935 C. 1935 C. 1940 Residential/Domestic C. 1955 Residential/Domestic			Residential/Domestic		
1601 Sixteenth Ave. Collins Park c. 1935 1607 Park View Rd. Residential/Domestic c. 1940 1605 Park View Rd. Residential/Domestic 1939 1309 Sixteenth Ave. Dr. Joe Smith House c. 1955 Residential/Domestic c. 1955	0913	1616 Elm St.		c. 1925	Not Eligible
1601 Sixteenth Ave. Collins Park c. 1935 1607 Park View Rd. Residential/Domestic c. 1940 1605 Park View Rd. Raymond Ambrose House 1939 1309 Sixteenth Ave. Dr. Joe Smith House c. 1955 Residential/Domestic c. 1955			Residential/Domestic		
1607 Park View Rd. Residential/Domestic 1605 Park View Rd. Residential/Domestic 1309 Sixteenth Ave. Dr. Joe Smith House Residential/Domestic c. 1940 c. 1939 Residential/Domestic	0914	1601 Sixteenth Ave.	Collins Park	c. 1935	Not Eligible
1607 Park View Rd. Residential/Domestic 1605 Park View Rd. Residential/Domestic 1309 Sixteenth Ave. C. 1940 Residential/Domestic C. 1955			Other		
1605 Park View Rd. Raymond Ambrose House Residential/Domestic 1309 Sixteenth Ave. Dr. Joe Smith House Co. 1955	0915	1607 Park View Rd.		c. 1940	Not Eligible
1605 Park View Rd. Residential/Domestic 1309 Sixteenth Ave. Residential/Domestic c. 1955			Residential/Domestic		,
1309 Sixteenth Ave. Dr. Joe Smith House c. 1955 Residential/Domestic	0916	1605 Park View Rd.	Raymond Ambrose House	1939	Not Eligible
1309 Sixteenth Ave. Dr. Joe Smith House c. 1955 Residential/Domestic			Residential/Domestic		
	0917	1309 Sixteenth Ave.	Dr. Joe Smith House	c. 1955	Not Eliaible
			Residential/Domestic		

0910 Is Bell St. C. L. Smith House c. 1-67 Mort Bell St. Not Eligible 0920 Is Soot Teal St. Commercial c. 1990 Not Eligible 0921 Is Soot Teal Name Commercial c. 1990 Not Eligible 0922 Is Soot Teal St. Commercial c. 1990 Not Eligible 0923 Is To Plene St. Commercial c. 1990 Not Eligible 0924 Is To Plene St. Residential/Domestic c. 1990 Not Eligible 0925 Is To Plene St. Residential/Domestic c. 1990 Not Eligible 0926 Is To Plene St. Residential/Domestic c. 1940 Not Eligible 0927 Is Till Sim St. Residential/Domestic c. 1940 Not Eligible 0928 Is Till Sim St. Residential/Domestic c. 1940 Not Eligible 0929 Is Till Fim St. Residential/Domestic c. 1940 Not Eligible 0929 Is Till Fim St. Residential/Domestic c. 1940 Not Eligible 0929 Is Till Fim St. Residential/Domestic c. 1940 Not Eligible 0939 Is Smith St. Residential/Domestic c. 1940 Not	Site No	Address/Location	Historic Name and Use	Date	Eligibility
1600 Tenth Ave. Residential/Domestic Commercial C	0918	901 Bell St.	C.L. Smith House	c. 1940	Not Eligible
1600 Tenth Ave. Commercial Commercial Commercial Commercial Commercial Commercial Commercial Commercial Commercial Residential/Domestic Commercial Commercial Commercial Commercial Residential/Domestic Commercial Commercial Commercial Commercial Residential/Domestic Commercial Comme			Residential/Domestic		
1600 Tenth Ave. Commercial Residential/Domestic Co. 1920 Co. 1935 Commercial Co. 1940 Co.	0919	903 Bell St.		c. 1950	Not Eligible
1600 Tenth Ave. Nye's Pharmacy 1953 1015 Pine St. Commercial C. 1920 1015 Pine St. Residential/Domestic C. 1920 1015 Pine St. Residential/Domestic C. 1935 1007 Elm St. Residential/Domestic C. 1940 1018 Elm St. Residential/Domestic C. 1940 1511 Elm St. Residential/Domestic C. 1960 1514 Elm St. Residential/Domestic C. 1960 1514 Elm St. Residential/Domestic C. 1960 1515 Elm St. Residential/Domestic C. 1960 1516 Elm St. Residential/Domestic C. 1960 1517 Elm St. Residential/Domestic C. 1960 1518 Elm St. Residential/Domestic C. 1960 1519 Elm St. Residential/Domestic C. 1960 1510 El			Commercial		
1015 Pine St. Commercial	0920	1600 Tenth Ave.	Nye's Pharmacy	1953	Eligible
1015 Pine St. Residential/Domestic Commercial Com			Commercial		
1013 Pine St. Residential/Domestic 1013 Pine St. Residential/Domestic 1005 Pine St. Residential/Domestic 1005 Pine St. Residential/Domestic 1007 Elm St. Residential/Domestic 1007 Elm St. Residential/Domestic 1009 Elm St. 1000 El	0921	907 Bell St.		c. 1955	Not Eligible
1013 Pine St. Residential/Domestic C. 1920 1013 Pine St. Residential/Domestic C. 1935 1005 Pine St. Residential/Domestic C. 1940 1007 Eim St. Residential/Domestic C. 1940 1018 Eim St. Residential/Domestic C. 1940 1516 Eim St. Residential/Domestic C. 1950 1511 Eim St. Residential/Domestic C. 1950 1511 Eim St. Residential/Domestic C. 1950 1512 Eim St. Residential/Domestic C. 1950 1513 Eim St. Residential/Domestic C. 1950 1514 Eim St. Residential/Domestic C. 1950 1515 Eim St. Residential/Domestic C. 1950 1515 Eim St. Residential/Domestic C. 1950 1516 Eim St. Residential/Domestic C. 1950 1517 Eim St. Residential/Domestic C. 1950 1518 Eim St. Residential/Domestic C. 1950 1519 Eim St. Residential/Domestic C. 1950 1510 Eim St. Residential/Domestic C.			Commercial		
1013 Pine St. Residential/Domestic C. 1920 1005 Pine St. Residential/Domestic C. 1935 1006 Pine St. Residential/Domestic C. 1940 I 1009 Elm St. Residential/Domestic C. 1940 I 1013 Elm St. Residential/Domestic C. 1940 I 1509 Elm St. Residential/Domestic C. 1950 I 1511 Elm St. Residential/Domestic C. 1950 I 1511 Elm St. Residential/Domestic C. 1950 I 1512 Elm St. Residential/Domestic C. 1950 I 1513 Elm St. Residential/Domestic C. 1950 I 1514 Elm St. Residential/Domestic C. 1950 I 1515 Elm St. Residential/Domestic C. 1950 I 1515 Elm St. Residential/Domestic C. 1950 I 1515 Elm St. Residential/Domestic C. 1950 I 1516 Elm St. Residential/Domestic C. 1950 I 1517 Elm St. Residential/Domestic C. 1950 I 1518 Elm St. Residential/Domestic C. 1950 I	0922	1015 Pine St.		c. 1920	Not Eligible
1013 Pine St. Residential/Domestic C. 1920 1005 Pine St. Residential/Domestic C. 1940 1007 Eim St. Residential/Domestic C. 1940 1013 Eim St. Residential/Domestic C. 1940 1514 Eim St. Residential/Domestic C. 1940 1511 Eim St. Residential/Domestic C. 1940 1511 Eim St. Residential/Domestic C. 1945 1512 Eim St. Residential/Domestic C. 1945 1513 Eim St. Residential/Domestic C. 1945 1514 Eim St. Residential/Domestic C. 1945 1515 Eim St. Residential/Domestic C. 1945 1516 Eim St. Residential/Domestic C. 1945 1517 Eim St. Residential/Domestic C. 1945 1518 Eim St. Residential/Domestic C. 1950 1518 Eim St. Residential/Domestic C. 1			Residential/Domestic		,
1005 Pine St. Residential/Domestic C. 1935 1007 Elm St. Residential/Domestic C. 1940 1008 Elm St. Residential/Domestic C. 1940 1008 Elm St. Residential/Domestic C. 1940 1509 Elm St. Residential/Domestic C. 1950 1511 Elm St. Residential/Domestic C. 1950 1611 Elm St. Residential/Domestic C. 1950 1600 Smith St. Residential/	0923	1013 Pine St.		c. 1920	Not Eligible
1007 Elm St. Residential/Domestic c. 1940 1007 Elm St. Residential/Domestic 1008 Elm St. Residential/Domestic 1013 Elm St. Residential/Domestic 1508 Elm St. Residential/Domestic 1511 Elm St. Residential/Domestic 800 Smith St. Residential/Domestic			Residential/Domestic		,
1007 Elm St. Residential/Domestic c. 1940 1008 Elm St. Residential/Domestic c. 1940 1013 Elm St. Residential/Domestic 1509 Elm St. Residential/Domestic 1511 Elm St. Residential/Domestic 1511 Elm St. Residential/Domestic 1512 Elm St. Residential/Domestic 1513 Elm St. Residential/Domestic 1514 Elm St. Residential/Domestic 1515 Elm St. Residential/Domestic 1516 Elm St. Residential/Domestic 1517 Elm St. Residential/Domestic 1518 Elm St. Residential/Domestic 1519 Elm St. Residential/Domestic 1510 Elm St. Residential/Domestic 1510 Elm St. Residential/Domestic 1511 Elm St. Residential/Domestic 1511 Elm St. Residential/Domestic 1511 Elm St. Residential/Domestic 1512 Elm St. Residential/Domestic 1513 Elm St. Residential/Domestic 1514 Elm St. Residential/Domestic 1515 Elm St. Residential/Domestic 1516 Elm St. Residential/Domestic 1517 Elm St. Residential/Domestic 1518 Elm St. Residential/Domestic 1519 Elm St. Residential/Domestic 1510 Elm St. Residenti	0924	1005 Pine St.		c. 1935	Not Eligible
1007 Elm St. Residential/Domestic 1013 Elm St. Residential/Domestic 1509 Elm St. Residential/Domestic 1509 Elm St. Residential/Domestic 1511 Elm St. Residential/Domestic 802 Smith St. Residential/Domestic 800 Smith St. Residential/Domestic 0 c. 1940 0 c. 1950 1 c. 1950			Residential/Domestic		,
1009 Elm St. Residential/Domestic C. 1940 1013 Elm St. Residential/Domestic C. 1940 1509 Elm St. Residential/Domestic 1511 Elm St. Residential/Domestic 1940 1511 Elm St. Residential/Domestic 1940 1940 1940 1940 1940 1940 1940 1945 1940 1945 1940 1945 1940 1945 1940	0925	1007 Elm St.		c. 1940	Not Eligible
1009 Elm St. 1013 Elm St. 1509 Elm St. Residential/Domestic 1509 Elm St. Residential/Domestic 802 Smith St. Residential/Domestic 800 Smith St. Residential/Domestic 6. 1940 6. 1950 7. 1950 802 Smith St. Residential/Domestic 803 Smith St. Residential/Domestic 904 Smith St. Residential/Domestic 905 Smith St. Residential/Domestic			Residential/Domestic		1
1013 Elm St. Residential/Domestic C. 1940	9260	1009 Elm St.		c. 1940	Not Eligible
1013 Elm St. Residential/Domestic 1509 Elm St. Residential/Domestic 802 Smith St. Residential/Domestic 6. 1950 c. 1950 c. 1950 c. 1950 c. 1950 c. 1950 Residential/Domestic Residential/Domestic c. 1950			Residential/Domestic)
1509 Elm St. Residential/Domestic 15.11 Elm St. Residential/Domestic 802 Smith St. Residential/Domestic 800 Smith St. Residential/Domestic c. 1950 c. 1950 c. 1945	0927	1013 Elm St.		c. 1940	Not Eligible
1509 Elm St. Residential/Domestic 802 Smith St. Residential/Domestic 800 Smith St. Residential/Domestic c. 1950 c. 1945 Residential/Domestic c. 1945			Residential/Domestic)
Residential/Domestic 802 Smith St. Residential/Domestic 800 Smith St. Residential/Domestic c. 1945 Residential/Domestic c. 1950	0928	1509 Elm St.		c. 1950	Not Eligible
Residential/Domestic 802 Smith St. Residential/Domestic 6. 1945 Residential/Domestic 6. 1950			Residential/Domestic		
802 Smith St. Residential/Domestic 800 Smith St. Residential/Domestic c. 1945	0929	1511 Elm St.		c. 1950	Not Eligible
802 Smith St. Residential/Domestic 800 Smith St. Residential/Domestic c. 1945			Residential/Domestic		
800 Smith St. c. 1950 Residential/Domestic	0830	802 Smith St.		c. 1945	Not Eligible
800 Smith St. c. 1950 Residential/Domestic			Residential/Domestic		
	0931	800 Smith St.		c. 1950	Not Eligible
			Residential/Domestic		,

0932 801 Smith St. 0933 1600 Seventh Ave. 0935 1505 Eighth Ave. 0936 1503 Eighth Ave. 0937 1413 Eighth Ave.	St. Inth Ave. In Ave. In Ave. In Ave. In Ave. In Ave.	Residential/Domestic Residential/Domestic Residential/Domestic Residential/Domestic	c. 1950 c. 1940 c. 1940 c. 1940	Not Eligible Not Eligible Not Eligible Not Eligible
	inth Ave. In Ave. In Ave. In Ave. St.	Residential/Domestic Residential/Domestic Residential/Domestic Residential/Domestic	c. 1940 c. 1940 c. 1940	Not Eligible Not Eligible Not Eligible Not Eligible
	th Ave. h Ave. h Ave. h Ave.	Residential/Domestic Residential/Domestic Residential/Domestic	c. 1940 c. 1940 c. 1940	Not Eligible Not Eligible Not Eligible Not Eligible
	th Ave. h Ave. h Ave.	Residential/Domestic Residential/Domestic Residential/Domestic	c. 1940 c. 1940 c. 1940	Not Eligible Not Eligible Not Eligible
	th Ave. h Ave. h Ave.	Residential/Domestic Residential/Domestic Residential/Domestic	c. 1940 c. 1940 c. 1940	Not Eligible Not Eligible Not Eligible
	h Ave. h Ave. St.	Residential/Domestic Residential/Domestic Residential/Domestic	c. 1940 c. 1940	Not Eligible Not Eligible Not Eligible
	th Ave. h Ave.	Residential/Domestic Residential/Domestic	c. 1940 c. 1940	Not Eligible Not Eligible
	h Ave. h Ave. St.	Residential/Domestic Residential/Domestic Residential/Domestic	c. 1940 c. 1940	Not Eligible Not Eligible
	h Ave. h Ave. St.	Residential/Domestic Residential/Domestic	c. 1940 c. 1940	Not Eligible Not Eligible
	h Ave.	Residential/Domestic Residential/Domestic	c. 1940	Not Eligible
	h Ave. h Ave. St.	Residential/Domestic	c. 1940	Not Eligible
	h Ave. St.	Residential/Domestic		Not Eligible
	h Ave.			Not Eligible
	S.		c. 1950	
	St.	Residential/Domestic		
0939 805 Sweet St.			c. 1940	Not Fligible
,		Residential/Domestic		
0940 1405 Ninth Ave.	Ave.		c. 1920	Not Eligible
		Residential/Domestic		1
0941 1403 Ninth Ave.	Ave.		c. 1935	Not Elicible
		Residential/Domestic		
0942 1507 Seventh Ave.	oth Ave.		c. 1940	Not Eligible
		Residential/Domestic		
0943 608 Smith St.	**		c. 1945	Not Eliable
		Residential/Domestic)
0944 507 Gene St.	**	Ella Green House	1956	Not Eliqible
		Residential/Domestic)
0945 609 Smith St.	**		c. 1945	Not Eliaible
		Residential/Domestic		

c. 1925 c. 1925 life Baptized Holiness) Church life Baptized Holiness Chur	Site No	Address/Location	Historic Name and Use	Date	Eligibility
1619 Sixth Ave. Residential/Domestic 1625 Sixth Ave. Residential/Domestic 1635 Sixth Ave. Residential/Domestic 1635 Sixth Ave. Residential/Domestic 1637 Sixth Ave. Residential/Domestic 1637 Sixth Ave. Mount Zon F.B.H. (Fire Baptized Holiness) Church 1846	0946	Sixth Ave. and Smith St.	Davidantin (I) constitution (I) constitu	c. 1925	Not Eligible
1613 Sixth Ave. Residential/Domestic 1926			Nesidential Donnessic		
1613 Sixth Ave. Essis Johnson House 1926 1621 Sixth Ave. Residential/Domestic 1622 Racepath 1946 1622 Racepath Residential/Domestic 1.946 1630 Racepath Residential/Domestic 1.940 1610 Racepath Residential/Domestic 1.940 1610 Racepath Residential/Domestic 1.950 1610 Racepath 1.950 1610	0947	1609 Sixth Ave.	Residential/Domestic	c. 1925	Not Eligible
1615 Sixth Ave. Residential/Domestic C . 1925 1621 Sixth Ave. Residential/Domestic Other Other 1622 Racepath Residential/Domestic C . 1925 1107 Tenth Ave. Residential/Domestic C . 1940 1510 Racepath Residential/Domestic C . 1915 1510 Racepath Residential/Domestic C . 1915 1510 Racepath Residential/Domestic C . 1920 1510 Racepath Residential/Domestic C . 1930 1510 Racepath Residential/Domestic C . 1930 1508 Racepath Residential/Domestic C . 1930 1408 Racepath Residential/Domestic C . 1925 1408	0948	1613 Sixth Ave.	Essie Johnson House	1926	Not Eligible
1615 Sixth Ave. Residential/Domestic C . 1925 1621 Sixth Ave. Mount Zion F.B.H. (Fire Baptized Hollness) Church 1946 1622 Racepath Residential/Domestic C . 1940 1630 Racepath Residential/Domestic C . 1940 1530 Racepath Residential/Domestic C . 1930 1512 Racepath Annie Spain Moore House C . 1930 1518 Racepath Residential/Domestic C . 1930 1508 Racepath Residential/Domestic C . 1930 1408 Racepath Residential/Domestic C . 1930 1508 Racepath Residential/Domestic C . 1930 1509 Racepath Residential/Domestic C . 1930 1509 Racepath Residential/Domestic C . 1930 1509 Racepath Residential/Domestic C . 1930 1508 Racepath Residential/Domestic C . 1930 1509 Racepath Residential/Domestic			Residential/Domestic		
1621 Sixth Ave. Mount Zion F.B.H. (Fire Baptized Holiness) Church 1946 1622 Racepeth	0949	1615 Sixth Ave.		c. 1925	Not Eligible
1621 Sixth Ave. Mount Zion F.B.H. (Fire Baptized Holiness) Church 1946 1622 Racepeth Residential/Domestic c. 1925 1107 Tenth Ave. Residential/Domestic c. 1915 1610 Racepath Residential/Domestic C. 1915 1512 Racepath Residential/Domestic C. 1920 1512 Racepath Annie Spain Moore House C. 1920 1510 Racepath Residential/Domestic C. 1930 1408 Racepath Residential/Domestic Residential/Domestic C. 1930 1408 Sixth Ave. Residential/Domestic C. 1925 P. 1408 Sixth Ave. C. 1925			Residential/Domestic)
1622 Racepeth Residential/Domestic 1.107 Tenth Ave. 1.107 Tenth A	0920	1621 Sixth Ave.	Mount Zion F.B.H. (Fire Baptized Holiness) Church	1946	Not Eligible
1107 Tenth Ave. Residential/Domestic 1.1940			Other		,
1107 Tenth Ave. Residential/Domestic 1610 Racepath Residential/Domestic 1530 Racepath Residential/Domestic 1512 Racepath Annie Spain Moore House C. 1920 1512 Racepath Annie Spain Moore House C. 1920 1518 Racepath Residential/Domestic 1508 Racepath Residential/Domestic 1408 Racepath Residential/Domestic C. 1925 P. Residential/Domestic 1406 Sixth Ave. Residential/Domestic C. 1925 P. Residential/Domestic 1406 Sixth Ave. Residential/Domestic C. 1925 P. Residential/Domestic 1508 Racepath Residential/Domestic C. 1925 P. Re	0951	1622 Racepath		c. 1925	Not Eliable
107 Tenth Ave. Residential/Domestic 1610 Racepath Residential/Domestic 1530 Racepath Bethel A.M.E. (African Methodist Episcopal) Church 1940 1512 Racepath Annie Spain Moore House C. 1920 1510 Racepath Residential/Domestic 1508 Racepath Residential/Domestic 1408 Racepath Residential/Domestic 1508 Racepath Residential/Domestic 1509 Racepath Residential/Domestic 1500 Racepath Ra			Residential/Domestic		
1610 Racepath Residential/Domestic 1530 Racepath Residential/Domestic 1530 Racepath Bethel A.M.E. (African Methodist Episcopal) Church 1940 Other Other Annie Spain Moore House Residential/Domestic Residential/Domestic 1508 Racepath Residential/Domestic Residential/Domestic 1408 Racepath McKlever Funeral Home Residential/Domestic	0952	1107 Tenth Ave.		c. 1940	Not Eligible
1610 Racepath Residential/Domestic c. 1915 1530 Racepath Bethel A.M.E. (African Methodist Episcopal) Church 1940 1512 Racepath Annie Spain Moore House c. 1920 1510 Racepath Residential/Domestic c. 1930 1508 Racepath Residential/Domestic c. 1925 1408 Racepath Residential/Domestic c. 1950 1406 Sixth Ave. Residential/Domestic c. 1925 Residential/Domestic c. 1925			Residential/Domestic		,
1530 Racepath Residential/Domestic 1940 1512 Racepath Other Annie Spain Moore House c. 1920 1510 Racepath Residential/Domestic c. 1930 1508 Racepath Residential/Domestic c. 1925 1508 Racepath Residential/Domestic c. 1925 1408 Racepath Residential/Domestic c. 1926 1408 Racepath Residential/Domestic c. 1925 1408 Racepath Residential/Domestic c. 1925 1406 Sixth Ave. Residential/Domestic c. 1925	0953	1610 Racepath		c. 1915	Not Fliaible
1530 Racepath Bethel A.M.E. (African Methodist Episoopal) Church 1940 Other Other c. 1920 1512 Racepath Annie Spain Moore House c. 1920 1510 Racepath Residential/Domestic c. 1930 1508 Racepath Residential/Domestic c. 1950 1406 Sixth Ave. Residential/Domestic c. 1925 1406 Sixth Ave. Residential/Domestic c. 1925			Residential/Domestic		
Other Annie Spain Moore House c. 1920 Residential/Domestic c. 1930 1508 Racepath Residential/Domestic c. 1925 1408 Racepath Residential/Domestic c. 1950 1406 Sixth Ave. Residential/Domestic c. 1925 Residential/Domestic c. 1925	0954	1530 Racepath		1940	Not Eligible
1512 Racepath Annie Spain Moore House c. 1920 Residential/Domestic c. 1930 1508 Racepath Residential/Domestic c. 1925 1408 Racepath McKiever Funeral Home c. 1950 Residential/Domestic c. 1950 Residential/Domestic c. 1925 Residential/Domestic c. 1925			Other		· •
1510 Racepath Residential/Domestic 1508 Racepath Residential/Domestic 1408 Racepath McKiever Funeral Home Residential/Domestic 1406 Sixth Ave. Residential/Domestic c. 1925 c. 1925 Residential/Domestic	0955	1512 Racepath	Annie Spain Moore House	c. 1920	Not Eligible
1510 Racepath c. 1930 1508 Racepath c. 1925 1408 Racepath McKiever Funeral Home c. 1950 1406 Sixth Ave. Residential/Domestic c. 1955 Residential/Domestic c. 1925			Residential/Domestic		,
1508 Racepath Residential/Domestic 1408 Racepath McKiever Funeral Home Residential/Domestic 1406 Sixth Ave. C. 1925 C. 1950 Residential/Domestic	0956	1510 Racepath		c. 1930	Not Eliaible
1508 Racepath Residential/Domestic 1408 Racepath McKlever Funeral Home C. 1950 Residential/Domestic c. 1925 C. 1925			Residential/Domestic		
1408 Racepath McKiever Funeral Home c. 1950 Residential/Domestic c. 1925 Residential/Domestic	0957	1508 Racepath		c. 1925	Not Eligible
1408 Racepath McKlever Funeral Home c. 1950 Residential/Domestic c. 1925 Residential/Domestic			Residential/Domestic		
1406 Sixth Ave. Residential/Domestic	0958	1408 Racepath	McKiever Funeral Home	c. 1950	Not Eligible
1406 Sixth Ave. c. 1925 Residential/Domestic			Residential/Domestic		,
	0959	1406 Sixth Ave.		c. 1925	Not Eligible
			Residential/Domestic)

Site No	Address/Location	Historic Name and Use	Date	Eligibility
0960	1404 Sixth Ave.		c. 1925	Not Eligible
		Residential/Domestic		
0961	1402 Sixth Ave.		c. 1925	Not Eligible
		Residential/Domestic		
0962	1413 Sixth Ave.		c. 1910	Not Eligible
		Residential/Domestic		
0963	1304 Racepath		c. 1925	Not Eligible
		Residential/Domestic		
0964	1515 Sixth Ave.		c. 1925	Not Eligible
		Residential/Domestic		•
0965	1310 Fifth Ave.		c. 1920	Not Eligible
		Residential/Domestic		,
9960	1400 Fifth Ave.		c. 1925	Not Eligible
		Residential/Domestic		•
2960	1402 Fifth Ave.		c. 1910	Not Eligible
		Residential/Domestic		,
8960	1404 Fifth Ave.		c. 1950	Not Eligible
		Residential/Domestic		
6960	1406 Fifth Ave.		c. 1910	Not Eligible
		Residential/Domestic		
0260	1408 Fifth Ave.		c. 1925	Not Eligible
		Residential/Domestic		
0971	1414 Fifth Ave.		c. 1925	Not Eligible
		Residential/Domestic		
0972	1416 Fifth Ave.		c. 1925	Not Eligible
		Residential/Domestic		
0973	1508 Fifth Ave.		c. 1900	Not Eligible
		_Residential/Domestic))

0977 672 Smith St. Readdential/Domestic c. 1940 Not Eligible 0977 417 Biossom St. Readdential/Domestic c. 1920 Not Eligible 0977 405 Biossom St. Readdential/Domestic c. 1925 Not Eligible 0977 405 Biossom St. Readdential/Domestic c. 1925 Not Eligible 0978 405 Biossom St. Readdential/Domestic c. 1925 Not Eligible 0979 405 Biossom St. Readdential/Domestic c. 1925 Not Eligible 0980 1316 Fourth Ave. Readdential/Domestic c. 1925 Not Eligible 0981 1412 Gamerock St. Readdential/Domestic c. 1925 Not Eligible 0982 4115 Smith St. Readdential/Domestic c. 1925 Not Eligible 0983 1412 Gamerock St. Readdential/Domestic c. 1925 Not Eligible 0984 415 Smith St. Readdential/Domestic c. 1925 Not Eligible 0989 4215 Smith St. Readdential/Domestic c. 1925 Not Eligible 0987 <t< th=""><th>Site No</th><th>Address/Location</th><th>Historic Name and Use</th><th>Date</th><th>Eligibility</th></t<>	Site No	Address/Location	Historic Name and Use	Date	Eligibility
A 11 Blossom St. Residential/Domestic C. 1940	0974	502 Smith St.		c. 1940	Not Eligible
417 Blossom St. Residential/Domestic C. 1926			Residential/Domestic		
407 Blossom St. Residential/Donestic c. 1925 405 Blossom St. Residential/Donestic c. 1925 406 Blossom St. Residential/Donestic c. 1925 406 Blossom St. Residential/Donestic c. 1940 416 Fourth Ave. Residential/Donestic c. 1945 415 Am St. Residential/Donestic c. 1945 415 Am St. Residential/Donestic c. 1945 416 Smith St. Residential/Donestic c. 1945 420 Smith St. Residential/Donestic c. 1925 430 Smith St. Residential/Donestic c. 1925 440 Smith St. Residential/Don	0975	411 Blossom St.	Residential/Domestic	c. 1940	Not Eligible
405 Blossom St. Residential/Domestic C. 1925 406 Lewis St. Residential/Domestic C. 1925 410 Fourth Ave. Residential/Domestic C. 1925 411 Camecock St. Residential/Domestic C. 1925 415 Ann St. Residential/Domestic C. 1925 419 Smith St. Residential/Domestic C. 1925 420 Smith St. Residential/Domestic C. 1925 420 Smith St. Residential/Domestic C. 1925 420 Smith St. Residential/Domestic C. 1925 N. 420 Smith St. Residential/Domestic C. 1925 N. 435 Flower Hill Baptist Church C. 1925 N. 436 Flower Hill Baptist Church C. 1925 N. 436 Flower Hill Baptist Church C. 1925 N. 437 Flower Hill Baptist Church C. 1925 N. 438 Flower Hill Baptist Church C. 1925 N. 440 Flower Hill Baptist Church St. Cherry Hill Baptist Church Church St. Cherry Hill Baptist Church St. Cherry Hill Baptist Church C	9260	407 Blossom St.		c. 1925	Not Eliaible
405 Blossom St. Residential/Domestic c. 1925 403 Blossom St. Residential/Domestic c. 1925 406 Blossom St. Residential/Domestic c. 1925 1318 Fourth Ave. Residential/Domestic c. 1925 406 Lewis St. Residential/Domestic c. 1925 415 Ann St. Residential/Domestic c. 1925 416 Ann St. Residential/Domestic c. 1925 420 Smith St. Residential/Domestic c. 1925 D. Cherry Hill Baptist Church legals c. 1925 D. Cherry Hill Baptist Church legals E. Cherry Hill Baptist Church legals c. 1925 D. Cherry Hill Baptist Church c. 1925 D. Cherry Hill Baptist Church legals c. 1925 D. Cherry Hill Baptist Church c. 1925 D. Cherry Hill Baptist Church legals c. 1925 D. Cherry Hill Baptist Church legals c. 1925 D. Cherry Hill Baptist Church c. 1925			Residential/Domestic		•
402 Blossom St. Residential/Domestic c. 1925 406 Blossom St. Residential/Domestic c. 1925 406 Blossom St. Residential/Domestic c. 1925 405 Lewis St. Residential/Domestic c. 1925 415 Ann St. Residential/Domestic c. 1925 415 Smith St. Residential/Domestic c. 1925 r. 420 Smith St. Cherry Hill Baptist Church St. Cherry Hill St. Cherry Hil	7260	405 Blossom St.		c. 1925	Not Eligible
403 Blossom St. Residential/Domestic c. 1925 1318 Fourth Ave. Residential/Domestic c. 1925 1400 Fourth Ave. Residential/Domestic c. 1925 1402 Fourth Ave. Residential/Domestic c. 1925 1412 Gamecock St. Residential/Domestic c. 1925 1412 Gamecock St. Residential/Domestic c. 1925 1412 Gamecock St. Residential/Domestic c. 1925 1415 Ann St. Residential/Domestic c. 1926 P. Residential/Domestic c. 1925 P. Residential/Domestic c. 1925			Residential/Domestic		1
406 Blossom St. Residential/Domestic C. 1925 1318 Fourth Ave. Residential/Domestic C. 1925 1400 Fourth Ave. Residential/Domestic C. 1925 1412 Gamecock St. Residential/Domestic C. 1925 1412 Gamecock St. Residential/Domestic C. 1925 1415 Ann St. Residential/Domestic C. 1925 1419 Smith St. Residential/Domestic C. 1925 N 1420 Smith St. Residential/Domestic C. 1925 N 1430 Smith St. Residential/Domestic C.	8260	403 Blossom St.		c. 1925	Not Eligible
406 Blossom St. Residential/Domestic c. 1925 1318 Fourth Ave. Residential/Domestic c. 1925 405 Lewis St. Residential/Domestic c. 1925 405 Lewis St. Residential/Domestic c. 1945 1412 Gamecock St. Residential/Domestic c. 1945 415 Amn St. Residential/Domestic c. 1926 420 Smith St. Residential/Domestic c. 1926 Racepath at Church St. Cherry Hill Baptist Church c. 1926 Racepath at Church St. Cherry Hill Baptist Church c. 1926			Residential/Domestic		
1318 Fourth Ave. Residential/Domestic C. 1940 1400 Fourth Ave. Residential/Domestic 1405 Fourth Ave. Residential/Domestic 1412 Gamecock St. Residential/Domestic 1412 Gamecock St. Residential/Domestic 415 Am St. Residential/Domestic 416 Smith St. Residential/Domestic 420 Smith St. Residential/Domestic 435	6260	406 Blossom St.		c. 1925	Not Eligible
1318 Fourth Ave. Residential/Domestic c. 1925 1400 Fourth Ave. Residential/Domestic c. 1925 405 Lewis St. Residential/Domestic c. 1945 1412 Gamecock St. Residential/Domestic c. 1920 415 Ann St. Residential/Domestic c. 1925 420 Smith St. Residential/Domestic c. 1925 Racepath at Church St. Residential/Domestic c. 1925 Racepath at Church St. Cherry Hill Beptist Church c. 1925			Residential/Domestic		•
Residential/Domestic c. 1925 405 Lewis St. Residential/Domestic c. 1925 1412 Gamecook St. Residential/Domestic c. 1945 415 Ann St. Residential/Domestic c. 1926 419 Smith St. Residential/Domestic c. 1926 420 Smith St. Residential/Domestic c. 1925 Racepath at Church St. Cherry Hill Baptist Church c. 1935 Racepath at Church St. Cherry Hill Baptist Church c. 1935	0860	1318 Fourth Ave.		c. 1940	Not Eligible
405 Lewis St. Residential/Domestic c. 1925 405 Lewis St. Residential/Domestic c. 1945 1412 Gamecock St. Residential/Domestic c. 1945 415 Ann St. Residential/Domestic c. 1920 419 Smith St. Residential/Domestic c. 1925 420 Smith St. Residential/Domestic c. 1925 Racepath at Church St. Cherry Hill Baptist Church c. 1935 Racepath at Church St. Cherry Hill Baptist Church c. 1935			Residential/Domestic		,
405 Lewis St. Residential/Domestic c. 1925 1412 Gamecock St. Residential/Domestic c. 1945 415 Ann St. Residential/Domestic c. 1920 419 Smith St. Residential/Domestic c. 1925 420 Smith St. Residential/Domestic c. 1925 Racepath at Church St. Cherry Hill Baptist Church c. 1935 Paccepath at Church St. Cherry Hill Baptist Church c. 1935	0981	1400 Fourth Ave.		c. 1925	Not Eligible
405 Lewis St. Residential/Domestic c. 1925 1412 Gamecock St. Residential/Domestic c. 1945 415 Ann St. Residential/Domestic c. 1920 419 Smith St. Residential/Domestic c. 1925 420 Smith St. Residential/Domestic c. 1925 Racepath at Church St. Cherry Hill Baptist Church c. 1935 Racepath at Church St. Cherry Hill Baptist Church c. 1935			Residential/Domestic		•
Residential/Domestic c. 1945 415 Ann St. Residential/Domestic c. 1920 419 Smith St. Residential/Domestic c. 1925 420 Smith St. Residential/Domestic c. 1925 Racepath at Church St. Residential/Domestic c. 1925 Racepath at Church St. Cherry Hill Baptist Church c) 1935 Pater Other Other	0982	405 Lewis St.		c. 1925	Not Elicible
1412 Gamecock St. Residential/Domestic c. 1945 415 Ann St. Residential/Domestic c. 1920 419 Smith St. Residential/Domestic c. 1925 420 Smith St. Residential/Domestic c. 1925 Racepath at Church St. Cherry Hill Baptist Church c. 1935 Pacepath at Church St. Cherry Hill Baptist Church c. 1935			Residential/Domestic		
A15 Ann St. Residential/Domestic 419 Smith St. Residential/Domestic 420 Smith St. Residential/Domestic A20 Smith St. Residential/Domestic A20 Smith St. Residential/Domestic A20 Smith St. Residential/Domestic Othery Hill Baptist Church Other	0983	1412 Gamecock St.		c. 1945	Not Elicible
415 Ann St. Residential/Domestic 419 Smith St. Residential/Domestic 420 Smith St. Residential/Domestic A20 Smith St. Residential/Domestic Cherry Hill Baptist Church Other			Residential/Domestic		
419 Smith St. Residential/Domestic 420 Smith St. Residential/Domestic Cherry Hill Baptist Church Other	0984	415 Ann St.		c. 1920	Not Eligible
A 19 Smith St. Residential/Domestic 420 Smith St. Residential/Domestic Racepath at Church St. Cherry Hill Baptist Church Other			Residential/Domestic		,
A20 Smith St. c. 1925 Residential/Domestic Racepath at Church St. Cherry Hill Baptist Church 1935	0985	419 Smith St.		c. 1925	Not Eligible
A20 Smith St. Residential/Domestic Racepath at Church St. Cherry Hill Baptist Church Other			Residential/Domestic		
Residential/Domestic Racepath at Church St. Cherry Hill Baptist Church Other	9860	420 Smith St.		c. 1925	Not Eligible
Racepath at Church St. Cherry Hill Baptist Church Other			Residential/Domestic		
	0987	Racepath at Church St.	Cherry Hill Baptist Church		Eligible
			Other		1

0968 1601 Racopauth Commercial Commercial C. 1920 Not Eligible 0989 1601 Racopauth Residential/Domestic c. 1920 Not Eligible 0980 1502 Racopauth Residential/Domestic c. 1923 Not Eligible 0981 1509 Racopauth Residential/Domestic c. 1925 Not Eligible 0982 1406 Racopauth Residential/Domestic c. 1925 Not Eligible 0983 1501 Racopauth Residential/Domestic c. 1925 Not Eligible 0984 1300 Racopauth Residential/Domestic c. 1920 Not Eligible 0985 1517 Fifth Ave. Residential/Domestic c. 1920 Not Eligible 0986 1517 Fifth Ave. Residential/Domestic c. 1920 Not Eligible 0989 1517 Fifth Ave. Residential/Domestic c. 1920 Not Eligible 0989 1517 Fifth Ave. Residential/Domestic c. 1920 Not Eligible 0089 1517 Fifth Ave. Residential/Domestic c. 1920 Not Eligible 0089 1507 Fifth Ave. Residential/Domestic c. 1925 Not Eligible 0089 1507 Fifth Ave. Residential/Domestic c. 1925 Not Eligible 0080 1507 Fifth Ave. Residential/Domestic c. 1925 Not El	Site No	Address/Location	Historic Name and Use	Date	Eligibility
1501 Racepath Residential/Domestic C. 1926 1521 Racepath Residential/Domestic C. 1925 1508 Racepath Residential/Domestic C. 1925 1406 Racepath Residential/Domestic C. 1925 1406 Racepath Residential/Domestic C. 1925 1306 Racepath Residential/Domestic C. 1925 1306 Racepath Residential/Domestic C. 1920 1517 Fifth Ave. Residential/Domestic C. 1940 1515 Fifth Ave. Residential/Domestic C. 1940 1419 Fifth Ave. Residential/Domestic C. 1925 1419 Fifth Ave. Residential/Domestic C. 1925 1419 Fifth Ave. Residential/Domestic C. 1925 1413 Fifth Ave. C. 1925 1413 Fifth Ave. C. 1925 1414 Fifth Ave. C. 1925 1415 Fi	9860	1605 Racepath	Savoy Hotel	c. 1920	Not Eligible
1621 Racepath Residential/Domestic C. 1926			Commercial		
1521 Racepath Residential/Domestic C. 1925	6860	1601 Racepath		c. 1920	Not Eligible
1509 Racepath Versen House Residential/Domestic 1509 Racepath Residential/Domestic 1509 Racepath Residential/Domestic 1409 Racepath Residential/Domestic 1405 Racepath Residential/Domestic 1305 Racepath Residential/Domestic 1505 Racepath Residential/Domestic 1517 Fifth Ave. Residential/Domestic 1515 Fifth Ave. Residential/Domestic 1515 Fifth Ave. Residential/Domestic 1516 Fifth Ave. Residential/Domestic 1517 Fifth Ave. 1517 Fifth Ave. Residential/Domestic 1517 Fifth Ave. 1			Residential/Domestic		
1508 Racepath Residential/Domestic	0660	1521 Racepath	Vereen House	c. 1925	Not Eligible
1509 Racepeth Residential/Domestic			Residential/Domestic		
1409 Racepath Residential/Domestic	1991	1509 Racepath		c. 1925	Not Eligible
1409 Racepath Residential/Domestic c. 1925 1405 Racepath Residential/Domestic c. 1925 1305 Racepath Residential/Domestic c. 1925 1305 Racepath Residential/Domestic c. 1920 1517 Fifth Ave. Residential/Domestic c. 1540 1517 Fifth Ave. Residential/Domestic c. 1540 1517 Fifth Ave. Residential/Domestic c. 1945 1419 Fifth Ave. Residential/Domestic c. 1925 1419 Fifth Ave. Residential/Domestic c. 1925 1417 Fifth Ave. Residential/Domestic c. 1925 1418 Fifth Ave. Residential/Domestic c. 1925 1419 Fifth Ave. Residential/Domestic c. 1925 1410 Fifth Ave. Residential/Domestic c. 1925 1411 Fifth Ave. Residential/Domestic c. 1925 1412 Fifth Ave. Residential/Domestic c. 1925 1413 Fifth Ave. Residential/Domestic c. 1925 1413 Fifth Ave. Residential/Domestic c. 1925 1414 Fifth Ave. Residential/Domestic c. 1925 1415 Fifth Ave. Residential/Domestic c. 1925 1416 Fifth A			Residential/Domestic		
1405 Racepath Residential/Domestic C. 1925 1305 Racepath Residential/Domestic C. 1925 1305 Racepath Residential/Domestic C. 1920 1517 Fifth Ave. Residential/Domestic Residential/Domestic C. 1940 1515 Fifth Ave. Residential/Domestic C. 1940 1517 Fifth Ave. Residential/Domestic C. 1945 If the Ave. Residential/Domestic C. 1945 If the Ave. Residential/Domestic C. 1945 If the Ave. Residential/Domestic C. 1925 If the Ave. C	0992	1409 Racepath		c. 1925	Not Eligible
1405 Racepath Residential/Domestic C : 1925 1305 Racepath Residential/Domestic C : 1920 1303 Racepath Residential/Domestic C : 1920 1517 Fifth Ave. Residential/Domestic C : 1940 1515 Fifth Ave. Residential/Domestic C : 1940 1515 Fifth Ave. Residential/Domestic C : 1940 1517 Fifth Ave. Residential/Domestic C : 1945 1419 Fifth Ave. Residential/Domestic C : 1925 1413 Fifth Ave. Residential/Domestic C : 1925 1415 Fifth Ave. Residential/Domestic C : 1925			Residential/Domestic		•
1305 Racepath Residential/Domestic 1303 Racepath Residential/Domestic 1303 Racepath Residential/Domestic 1517 Fifth Ave. Residential/Domestic 1515 Fifth Ave. Residential/Domestic 1518 Fifth Ave. Residential/Domestic 1501 Fifth Ave. Residential/Domestic 1419 Fifth Ave. Residential/Domestic 1419 Fifth Ave. Residential/Domestic 1413 Fifth Ave. Residential/Domestic	0993	1405 Racepath		c. 1925	Not Eligible
1305 Racepath Residential/Domestic c. 1925 1303 Racepath Residential/Domestic c. 1940 1517 Fifth Ave. Residential/Domestic c. 1940 1518 Fifth Ave. Residential/Domestic c. 1910 1501 Fifth Ave. Residential/Domestic c. 1945 1419 Fifth Ave. Residential/Domestic c. 1925 1413 Fifth Ave. Residential/Domestic c. 1925 1413 Fifth Ave. Residential/Domestic c. 1925			Residential/Domestic		•
1303 Racepath Residential/Domestic C. 1920 1517 Fifth Ave. Residential/Domestic C. 1940 1515 Fifth Ave. William and Thillian Afford House Residential/Domestic C. 1945 1513 Fifth Ave. Residential/Domestic C. 1945 D. 1925	0994	1305 Racepath		c. 1925	Not Eligible
1303 Racepath Residential/Domestic c. 1920 1517 Fifth Ave. Residential/Domestic 1954 1513 Fifth Ave. William and Thilian Afrord House 1954 1513 Fifth Ave. Residential/Domestic c. 1940 1501 Fifth Ave. Residential/Domestic c. 1945 1419 Fifth Ave. Residential/Domestic c. 1925 143 Fifth Ave. Residential/Domestic c. 1925 143 Fifth Ave. Residential/Domestic c. 1925			Residential/Domestic		a
1517 Fifth Ave. Residential/Domestic 1518 Fifth Ave. Residential/Domestic 1515 Fifth Ave. Residential/Domestic 1513 Fifth Ave. Residential/Domestic 1501 Fifth Ave. Residential/Domestic 1419 Fifth Ave. Residential/Domestic 1413 Fifth Ave. Residential/Domes	0995	1303 Racepath		c. 1920	Not Eligible
1517 Fifth Ave. Residential/Domestic 1518 Fifth Ave. Residential/Domestic 1513 Fifth Ave. Residential/Domestic 1501 Fifth Ave. Residential/Domestic 1419 Fifth Ave. Residential/Domestic 1413 Fifth Ave. Residential/Domestic Residential/Domestic 1413 Fifth Ave. Residential/Domestic Residential/Domestic C. 1925 Residential/Domestic Residential/Domestic Residential/Domestic			Residential/Domestic		•
1515 Fifth Ave. William and Thilian Alford House 1954	9660	1517 Fifth Ave.		c. 1940	Not Eliaible
1515 Fifth Ave. William and Thilian Alford House 1954 Residential/Domestic c. 1910 1501 Fifth Ave. Lemond Jones House c. 1945 Residential/Domestic c. 1925 1419 Fifth Ave. Residential/Domestic c. 1925 Residential/Domestic c. 1925 Residential/Domestic c. 1925			Residential/Domestic		
1513 Fifth Ave. Residential/Domestic 1501 Fifth Ave. Lemond Jones House Residential/Domestic 1419 Fifth Ave. Residential/Domestic George Jones House c. 1945 c. 1925 Residential/Domestic Residential/Domestic c. 1925	0997	1515 Fifth Ave.	William and Thilian Alford House	1954	Not Eligible
1513 Fifth Ave. Residential/Domestic c. 1945 1501 Fifth Ave. Lemond Jones House c. 1945 1419 Fifth Ave. Residential/Domestic c. 1925 1413 Fifth Ave. George Jones House c. 1925 Residential/Domestic c. 1925			Residential/Domestic		
Residential/Domestic 1501 Fifth Ave. Residential/Domestic 1419 Fifth Ave. Residential/Domestic George Jones House C. 1925 Residential/Domestic Residential/Domestic	8660	1513 Fifth Ave.		c. 1910	Not Eligible
1501 Fifth Ave. Lemond Jones House Residential/Domestic 1419 Fifth Ave. Residential/Domestic c. 1925 Residential/Domestic c. 1925 Residential/Domestic			Residential/Domestic		•
1419 Fifth Ave. Residential/Domestic c. 1925 Residential/Domestic c. 1925 Residential/Domestic	6660	1501 Fifth Ave.	Lemond Jones House	c. 1945	Not Eligible
c. 1925 Residential/Domestic 1413 Fifth Ave. Residential/Domestic c. 1925			Residential/Domestic		,
1413 Fifth Ave. George Jones House c. 1925 Residential/Domestic	1000	1419 Fifth Ave.		c. 1925	Not Eligible
1413 Fifth Ave. George Jones House c. 1925 Residential/Domestic			Residential/Domestic)
	1001	1413 Fifth Ave.	George Jones House	c. 1925	Not Eligible
			Residential/Domestic		•

1002				
1003	1405 Fifth Ave.		c. 1920	Not Eligible
1003		Residential/Domestic		
	1403 Fifth Ave.	Residential/Domestic	c. 1930	Not Eligible
1004	1707 Racepath	Residential/Domestic	c. 1925	Not Eligible
1005	1712 Racepath	H.C. and Lilly Lattimer House Residential/Domestic	c. 1925	Not Eligible
1006	1721 Racepath	Residential/Domestic	c. 1930	Not Eligible
1007	1719 Racepath	Residential/Domestic	c. 1930	Not Eligible
1008	506 Wright Blvd.	Residential/Domestic	c. 1930	Not Eligible
1009	503 Wright Blvd.	Residential/Domestic	c. 1930	Not Eligible
1010	505 Wright Blvd.	Residential/Domestic	c. 1930	Not Eligible
1011	West side of Wright Blvd. Near the intersection with Racepath	Lynch Building / Dr. Kelly Clinic	c. 1935	Not Eligible
1012	607 Wright Bivd.	Commercial	c. 1940	Not Eligible
1013	806 Wright Blvd.	Residential/Domestic	c. 1930	Not Eligible
1014	808 Wright Blvd.	Residential/Domestic	c. 1940	Not Eligible
1015	820 Wright Blvd.	Residential/Domestic	c. 1930	Not Eligible

Site No	Address/Location	Historic Name and Use	Date	Eligibility
1016	1744 Hiland Ave.		c. 1940	Not Eligible
		Residential/Domestic		
1017	1731 Hiland Ave.		c. 1940	Not Eligible
		Residential/Domestic		
1018	1721 Hiland Ave.		c. 1940	Not Eligibie
		Residential/Domestic		
1019	1719 Hiland Ave.		c. 1940	Not Eligible
		Residential/Domestic		,
1020	1710 Hiland Ave.		c. 1910	Not Eligible
		Residential/Domestic		
1021	605 Church St.		c. 1925	Not Eligible
		Residential/Domestic)
1022	1602 Suggs St.		c. 1930	Not Eligible
		Residential/Domestic		•
1023	1521 Tinkertown Ave.		c. 1930	Not Eliaible
		Residential/Domestic		
1024	1525 Tinkertown Ave.		c. 1930	Not Eliable
		Residential/Domestic		
1025	Taylor Square and Tin Top Alley	Hemingway Cemetery	c. 1900	Not Eligible
		Other		,
1026	1013 Tin Top Alley		c. 1920	Not Eligible
		Residential/Domestic		
1027	1004 Tin Top Alley		c. 1930	Not Eligible
		Residential/Domestic		•
1028	1632 Ninth Ave.	Friendship Baptist Church	c. 1940	Not Eligible
		Other		•
1029	1654 Ninth Ave.		c. 1930	Not Eligible
		Commercial)

Site No	Address/Location	Historic Name and Use	Date	Eligibility
1030	1656 Ninth Ave.	Residential/Domestic	c. 1930	Not Eligible
1031	1666 Ninth Ave.	Commercial	с. 1940	Not Eligible
1032	1672 Ninth Ave.	Residential/Domestic	c. 1930	Not Eligible
1033	1663 Ninth Ave.		c. 1940	Not Eligible
1034	1617 Sixteenth Ave.	Armory	1953	Not Eligible
1035	1503 Dewitt Ave.	Residential/Domestic	c. 1940	Not Eligible
1036	1700 Ward Cir.		c. 1945	Not Eligible
1037	1711 Ward Cir.	Residential/Domestic	c. 1945	Not Eligible
1038	1923 Fulmer St.	Residential/Domestic	c. 1925	Not Eligible
1039	2200 Main St.	Commercial		Not Eligible
1040	2207 Main St.	Residential/Domestic	c. 1925	Not Eligible
1041	2205 Main St.	Residential/Domestic	c. 1925	Not Eligible
1042	2401 Main St.	New Farmer's Warehouse / Horry Farm Supply Commercial	£	Not Eligible
1043	1813 Main St.	Residential/Domestic	c. 1925	Not Eligible

1046 1312 Showhill Dr. Residential/Domnetic c. 1855 Not Eligible 1046 2132 Showhill Dr. Residential/Domestic c. 1855 Not Eligible 1047 3152 Showhill Dr. Residential/Domestic c. 1854 Not Eligible 1047 3152 Showhill Dr. Residential/Domestic c. 1849 Not Eligible 1048 205 Jakes St. Residential/Domestic c. 1849 Not Eligible 1049 1550 Lakestand Dr. Residential/Domestic c. 1849 Not Eligible 1054 1550 Lakestand Dr. Residential/Domestic c. 1847 Not Eligible 1054 1550 Lakestand Dr. Residential/Domestic c. 1947 Not Eligible 1055 1550 Lakestand Dr. Residential/Domestic c. 1947 Not Eligible 1056 1550 Lakestand Dr. Residential/Domestic c. 1947 Not Eligible 1057 806 Suth Ave. Durn House (Matrie and Myror) c. 1947 Not Eligible 1058 1225 Lakestand Dr. Residential/Domestic c. 1947 Not Eligible	Site No	Address/Location	Historic Name and Use	Date	Eligibility
1312 Snowfill Dr. Residential/Domestic C. 1955	1044	1301 Woody Ln.		c. 1950	Not Eligible
1312 Showhill Dr. Residential/Domestic C. 1954 213 Shewood Dr. Residential/Domestic C. 1954 206 Busbee St. Residential/Domestic C. 1940 206 Busbee St. Residential/Domestic C. 1940 1505 Lakeland Dr. Residential/Domestic C. 1953 1310 Escale La. Residential/Domestic C. 1954 1311 Escale Lakeland Dr. Residential/Domestic C. 1954 1301 Lakeland Dr. Residential/Domestic C. 1955 1302 Lakeland Dr. Residential/Domestic C. 1957 1303 Lakeland Dr. Residential/Domestic C. 1957 1304 Lakeland Dr. Residential/Domestic C. 1957 1205 Lakeland Dr. Residential/Domestic C. 1950 1206 Lakeland Dr. Residential/Domestic C. 1950 1207 Lakeland Dr. Residential/Domestic C. 1950 Res			Residential/Domestic		
206 Bushee St. Residential/Domestic C. 1954 206 Bushee St. Residential/Domestic C. 1954 206 Bushee St. Residential/Domestic C. 1954 1505 Lakeland Dr. Residential/Domestic C. 1950 1301 Lakeland Dr. Residential/Domestic C. 1950 1301 Lakeland Dr. Residential/Domestic C. 1951 1502 Lakeland Dr. Residential/Domestic C. 1951 1503 Lakeland Dr. Residential/Domestic C. 1951 1504 Lakeland Dr. Residential/Domestic C. 1951 1505 Lakeland Dr. Residential/Domestic C. 1951 1505 Lakeland Dr. Residential/Domestic C. 1951 1505 Lakeland Dr. Residential/Domestic C. 1950 1506 Lakeland Dr. Residential/Domestic C. 1950 1507 Lakeland Dr. Residential/Domestic C. 1950 1508 Lakeland Dr.	1045	1312 Snowhill Dr.		c. 1955	Not Eligible
213 Shewood Dr. Residential/Domestic c. 1954 305 Jackson Ln. Residential/Domestic c. 1940 1505 Lakeland Dr. Residential/Domestic c. 1950 1301 Lakeland Dr. Residential/Domestic c. 1954 1302 Lakeland Dr. Residential/Domestic c. 1957 1303 Lakeland Dr. Residential/Domestic c. 1957 1304 Lakeland Dr. Residential/Domestic c. 1957 1225 Lakeland Dr. Residential/Domestic c. 1950 1225 Lakeland Dr. Residential/Domestic c. 1950 1227 Lakeland Dr. Residential/Domestic c. 1950 1228 Lakeland Dr. Residential/Domestic c. 1950 1228 Lakeland Dr. Residential/Domestic c. 1950 1229 Lakeland Dr. Residential/Domestic c. 1950 1229 Residential/Domestic c. 1950 1229 Residential/Domestic c. 1950 1220 Residential/Domestic c. 1950 1220 Residential/Domestic c. 1950 1220 Residential/Domestic c. 1950 1221 Lakeland Dr. Residential/Domestic c. 1950			Residential/Domestic		
305 Jackson Ln. Residential/Domestic c. 1954 206 Busbee St. Residential/Domestic c. 1940 1505 Lakeland Dr. Residential/Domestic c. 1954 1301 Lakeland Dr. Residential/Domestic c. 1954 1301 Lakeland Dr. Residential/Domestic c. 1954 1301 Lakeland Dr. Residential/Domestic c. 1954 1501 Lakeland Dr. Residential/Domestic c. 1954 1309 Lakeland Dr. Residential/Domestic c. 1957 1205 Lakeland Dr. Residential/Domestic c. 1950 1212 Lakeland Dr. Residential/Domestic c. 1950 1221 Lakeland Dr. Residential/Domestic c. 1950 1222 Lakeland Dr. Residential/Domestic c. 1950 1222 Lakeland Dr. Residential/Domestic c. 1950 1222 Lakeland Dr. Residential/Domestic c. 1950 1233 Lakeland Dr. Residential/Domestic c. 1950 1234 Lakeland Dr. Residential/Domestic c. 1950 1235 Lakeland Dr. Residential/Domestic c. 1950 1235 Lakeland Dr. Residential/Domestic c. 1950 1237 Lakeland Dr. Residential/Domestic c. 1950 1238 Lakeland Dr. Residential/Domestic c. 1950 1239 Lakeland Dr. Residential/Domestic c. 1950 1230 Lakeland Dr. Residential/Domestic c. 1950 1231 Lakeland Dr. Residential/Domestic c. 1950 1232 Lakeland Dr. Residential/Domestic c. 1950 1234 Lakeland Dr. Residential/Domestic c. 1950 1235 Lakeland Dr. Residential/Domestic c. 1950 1236 Lakeland Dr. Residential/Domestic c. 1950 1237 Lakeland Dr. Residential/Domestic c. 1950 1238 Lakeland Dr. Residential/Domestic c. 1950 1238 Lakeland Dr. Residential/Domestic c. 1950 1239 Lakeland Dr. Residential/Domestic c. 1950 1230 Lakeland	1046	213 Sherwood Dr.		c. 1954	Not Eligible
305 Jackson Ln. Residential/Domestic 2.08 Busbee St. Residential/Domestic 2.1940 1505 Lakeland Dr. Residential/Domestic 2.1954 1406 Lakeland Dr. Residential/Domestic 2.1954 1301 Lakeland Dr. Residential/Domestic 2.1954 1301 Lakeland Dr. Residential/Domestic 2.1954 1309 Lakeland Dr. Residential/Domestic 2.1954 1209 Lakeland Dr. Residential/Domestic 2.1957 1225 Lakeland Dr. Residential/Domestic 2.1950 1227 Lakeland Dr. Residential/Domestic 2.1950 1227 Lakeland Dr. Residential/Domestic 2.1950 1227 Lakeland Dr. Residential/Domestic 2.1950 1237 Lakeland Dr. Residential/Domestic 2.1950 1238 La			Residential/Domestic		
1505 Lakeland Dr. Residential/Domestic C. 1940	1047	305 Jackson Ln.		c. 1954	Not Eligible
1505 Lakeland Dr. Residential/Domestic c. 1963			Residential/Domestic		
1505 Lakeland Dr. Residential/Domestic 1.955 Lakeland Dr. Residential/Domestic 1.956 Lakeland Dr. Residential/Domestic 1.301 Lakeland Dr. Residential/Domestic 1.301 Lakeland Dr. Residential/Domestic 1.950 Lakeland Dr. Residential/Domestic 1.955 Lakeland Dr. 1.955 Lakeland Dr. Residential/Domestic 1.955 Lakeland Dr.	1048	206 Busbee St.		c. 1940	Not Eligible
1505 Lakeland Dr. Residential/Domestic C. 1954 1406 Lakeland Dr. Residential/Domestic 1301 Lakeland Dr. Residential/Domestic 1301 Lakeland Dr. Residential/Domestic 1309 Lakeland Dr. Residential/Domestic 1225 Lakeland Dr. Residential/Domestic 1235 Lake			Residential/Domestic		•
1406 Lakeland Dr. Residential/Domestic 1301 Lakeland Dr. Residential/Domestic 1301 Lakeland Dr. Residential/Domestic 1310 Escale Ln. Residential/Domestic 1309 Lakeland Dr. Residential/Domestic 1309 Lakeland Dr. Residential/Domestic 1225 Lakeland Dr. Residential/Domestic 1225 Lakeland Dr. Residential/Domestic 1212 Lakeland Dr. Resid	1049	1505 Lakeland Dr.		c. 1953	Not Eligible
1406 Lakeland Dr. Residential/Domestic c. 1954 1301 Lakeland Dr. Residential/Domestic c. 1954 1310 Esdale Ln. Residential/Domestic c. 1954 1501 Lakeland Dr. Residential/Domestic c. 1957 1309 Lakeland Dr. Residential/Domestic c. 1957 806 Sixth Ave. Dunn House (Maxine and Myron) c. 1956 1225 Lakeland Dr. Residential/Domestic c. 1950 1212 Lakeland Dr. Residential/Domestic c. 1950 1225 Lakeland Dr. Residential/Domestic			Residential/Domestic		
1301 Lakeland Dr. Residential/Domestic 1310 Esdale Ln. Residential/Domestic 1.954 1501 Lakeland Dr. Residential/Domestic 1.954 1309 Lakeland Dr. Residential/Domestic 1.955 1225 Lakeland Dr. Residential/Domestic 1.955 1225 Lakeland Dr. Residential/Domestic 1.950 1225 Lakeland Dr. Residential/Domestic	1050	1406 Lakeland Dr.		c. 1954	Not Eligible
1301 Lakeland Dr. Residential/Domestic c. 1950 1310 Esdale Ln. Residential/Domestic c. 1947 1501 Lakeland Dr. Residential/Domestic c. 1947 1309 Lakeland Dr. Residential/Domestic c. 1951 806 Sixth Ave. Dunn House (Maxine and Myron) 1955-1956 1225 Lakeland Dr. Residential/Domestic c. 1950 1212 Lakeland Dr. Residential/Domestic c. 1950			Residential/Domestic		•
1310 Esdale Ln. Residential/Domestic 1.954 1501 Lakeland Dr. Residential/Domestic 2. 1947 1309 Lakeland Dr. Residential/Domestic 3. 1951 1225 Lakeland Dr. Residential/Domestic 3. 1956-1956 1225 Lakeland Dr. Residential/Domestic 3. 1950 1225 Lakeland Dr. Residential/Domestic 3. 1950 1225 Lakeland Dr. Residential/Domestic 3. 1950 1231 Lakeland Dr. Residential/Domestic 3. 1950 1232 Lakeland Dr. Residential/Domestic 3. 1950 1233 Lakeland Dr. Residential/Domestic 3. 1950 1244	1053	1301 Lakeland Dr.		c. 1950	Not Eligible
1310 Esdale Ln. Residential/Domestic 1501 Lakeland Dr. Residential/Domestic 1309 Lakeland Dr. Residential/Domestic 1225 Lakeland Dr. Residential/Domestic 1225 Lakeland Dr. Residential/Domestic 1212 Lakeland Dr. Residential/Domestic 2. 1950 2. 1950 3. 1950 4. 1950 4. 1950 5. 1950 7. 1950 8. 1950 8. 1950 8. 1950 9. 1950 9. 1950 9. 1950 9. 1950 9. 1950 9. 1950 9. 1950			Residential/Domestic		•
1501 Lakeland Dr. Residential/Domestic C. 1947 1309 Lakeland Dr. Residential/Domestic C. 1951 1309 Lakeland Dr. Residential/Domestic 1225 Lakeland Dr. Residential/Domestic 1212 Lakeland Dr. Residential/Domestic 1213 Lakeland Dr. Residential/Domestic 1214 Lakeland Dr. Residential/Domestic 1315 Lakeland Dr. Residential/Domestic 1316 Lakeland Dr. Residential/Domestic 1317 Lakeland Dr. Residential/Domestic 1318 Lakeland Dr. Residential/Domestic 1319 Lakeland Dr. Residential/Domestic 1319 Lakeland Dr. Residential/Domestic 1310 Lakeland Dr. Residential/Domestic 1310 Lakeland Dr. Residential/Domestic 1310 Lakeland Dr. Residential/Domestic 1311 Lakeland Dr. Residential/Domestic 1312 Lakeland Dr. Residential/Domestic 1312 Lakeland Dr. Residential/Domestic 1312 Lakeland Dr. Residential/Domestic 1313 Lakeland Dr. Residential/Domestic 1314 Lakeland Dr. Residential/Domestic 1315 Lakeland Dr. Residential/Domestic 1315 Lakeland Dr. Residential/Domestic 1315 Lakeland Dr. Residential/Domestic 1316 Lakeland Dr. Residential/Domestic 1316 Lakeland Dr. Residential/Domestic 1317 Lakeland Dr. Residential/Domestic	1054	1310 Esdale Ln.		c. 1954	Not Eligible
1501 Lakeland Dr. Residential/Domestic 1309 Lakeland Dr. Residential/Domestic 1225 Lakeland Dr. Residential/Domestic 1212 Lakeland Dr. Residential/Domestic 1212 Lakeland Dr. Residential/Domestic 1212 Lakeland Dr. Residential/Domestic 1212 Lakeland Dr. Residential/Domestic			Residential/Domestic)
1309 Lakeland Dr. Residential/Domestic C. 1951	1055	1501 Lakeland Dr.		c. 1947	Not Eligible
1309 Lakeland Dr. Residential/Domestic B06 Sixth Ave. Dunn House (Maxine and Myron) Residential/Domestic 1225 Lakeland Dr. Residential/Domestic c. 1951 1955-1956 Residential/Domestic c. 1950 Residential/Domestic			Residential/Domestic		
806 Sixth Ave. Bunn House (Maxine and Myron) Residential/Domestic 1225 Lakeland Dr. Residential/Domestic 1212 Lakeland Dr. Residential/Domestic c. 1950 Residential/Domestic	1056	1309 Lakeland Dr.		c. 1951	Not Eligible
806 Sixth Ave. Punn House (Maxine and Myron) Residential/Domestic c. 1950 Residential/Domestic c. 1950 Residential/Domestic c. 1950			Residential/Domestic		,
1225 Lakeland Dr. Residential/Domestic 1212 Lakeland Dr. Residential/Domestic c. 1950	1057	806 Sixth Ave.	Dunn House (Maxine and Myron)	1955-1956	Not Eligible
1225 Lakeland Dr. Residential/Domestic 1212 Lakeland Dr. Residential/Domestic			Residential/Domestic		,
1212 Lakeland Dr. c. 1950 Residential/Domestic	1058	1225 Lakeland Dr.		c. 1950	Not Eligible
1212 Lakeland Dr. c. 1950 Residential/Domestic			Residential/Domestic		,
	1059	1212 Lakeland Dr.		c. 1950	Not Eligible
	ļ		Residential/Domestic		•

Site No	Address/Location	Historic Name and Use	Date	Eligibility
1060	209 Lakeland Dr.		1947	Not Eligible
		Residential/Domestic		
1061	1817 Racepath		c. 1945	Not Eligible
		Residential/Domestic		
1062	1829 Racepath		c. 1925	Not Eligible
		Residential/Domestic		
1063	1905 Racepath		c. 1920	Not Eligible
		Residential/Domestic		•
1064	813 Wright Blvd.		c. 1930	Not Eligible
		Residential/Domestic		
1065	456 Court St.		c. 1930	Not Eligible
		Residential/Domestic		
1066	1720 Spivey Alley		c. 1935	Not Eligible
		Residential/Domestic		
1067	1724 Spivey Alley		c. 1930	Not Elicible
		Residential/Domestic		
1068	1723 Spivey Alley		c. 1930	Not Eliable
		Residential/Domestic		
1069	403 Church St.		c. 1940	Not Eliable
		Residential/Domestic		
1070	405 Apple Ln.		c. 1910	Not Eligible
		Residential/Domestic		
1071	508 Maulden St.		c. 1930	Not Eligible
		Residential/Domestic		
1072	1905 Sixth Ave.		c. 1925	Not Eligible
		Residential/Domestic		1
1073	2002 Sixth Ave.		c. 1930	Not Eligible
		Residential/Domestic		

1074 2008 South Ave. Reaidential/Domestic c. 1920 Not Eligible 1076 2200 Nemh Ave. Reaidential/Domestic c. 1930 Not Eligible 1076 2 104 Ninth Ave. Reaidential/Domestic c. 1930 Not Eligible 1077 2 100 Ninth Ave. Reaidential/Domestic c. 1930 Not Eligible 1078 2 2006 Ninth Ave. Reaidential/Domestic c. 1930 Not Eligible 1081 1520 Ninth Ave. Reaidential/Domestic c. 1940 Not Eligible 1082 1520 Ninth Ave. Reaidential/Domestic c. 1940 Not Eligible 1083 1550 Ninth Ave. Reaidential/Domestic c. 1940 Not Eligible 1084 1550 Ninth Ave. Reaidential/Domestic c. 1940 Not Eligible 1084 1550 Ninth Ave. Reaidential/Domestic c. 1940 Not Eligible 1084 1704 Ninth Ave. Reaidential/Domestic c. 1940 Not Eligible 1085 1724 Ninth Ave. Reaidential/Domestic c. 1940 Not Eligible 1086 1704 Ninth Ave. Reaidential/Domestic c. 1940 Not Eligible 1087 1704 Ninth Ave. <t< th=""><th>Site No</th><th>Address/Location</th><th>Historic Name and Use</th><th>Date</th><th>Eligibility</th></t<>	Site No	Address/Location	Historic Name and Use	Date	Eligibility
Residential/Domestic Residential/Domestic C. 1930	1074	2006 Sixth Ave.		c. 1920	Not Eligible
2104 Ninth Ave. Residential/Domestic C. 1930 2104 Ninth Ave. Residential/Domestic C. 1930 2206 Ninth Ave. Residential/Domestic C. 1930 2206 Ninth Ave. Residential/Domestic C. 1930 1824 Ninth Ave. Residential/Domestic C. 1930 1930 Ninth Ave. Residential/Domestic C. 1930 1724 Ninth Ave. Residential/Domestic C. 1930 1724 Ninth Ave. Residential/Domestic C. 1935 N. Residential/Domestic		;	Residential/Domestic		
2104 Ninth Ave. Residential/Domestic C. 1930 2104 Ninth Ave. Residential/Domestic C. 1930 2006 Ninth Ave. Residential/Domestic C. 1930 1824 Ninth Ave. Residential/Domestic C. 1940 1804 Ninth Ave. Residential/Domestic C. 1930 1804 Ninth Ave. Residential/Domestic C. 1930 1804 Ninth Ave. Residential/Domestic C. 1930 1724 Ninth Ave. Residential/Domestic C. 1935 N 1725 N 1725 N 1725 N 1726 N 1726 N 1727 N 1727 N 1727 N 1728 N 1728 N 1728 N 1729 N 1729 N 1729 N 1724 N 1725 N 1725 N 1725 N 1725 N 1726 N 1727 N 1727 N 1728 N 1728 N 1728 N 1729 N 1	1075	2200 Ninth Ave.		c. 1945	Not Eligible
2104 Ninth Ave. Residential/Domestic C. 1930			Residential/Domestic		
2100 Ninth Ave. Residential/Domestic C. 1935 2006 Ninth Ave. Residential/Domestic C. 1935 2006 Ninth Ave. Residential/Domestic C. 1930 1804 Ninth Ave. Residential/Domestic 1724 Ninth Ave. Residential/Domestic 1725 Ninth Ave. Residential/Domestic 1726 Ninth Ave. Residential/Domestic 1727 Ninth Ave. Residential/Domestic 1728 Ninth Ave. Residential/Domestic 1728 Ninth Ave. Residential/Domestic 1729 Ninth Ave. Residential/Domestic 1726 Ninth Ave. Residential/Domestic 1727 Ninth Ave. Residential/Domestic 1728 Ninth Ave. Residential/Domestic 1728 Ninth Ave. Residential/Domestic 1729 Ninth Ave. 1720 Ninth Ave. Residential/Domestic 1720 Ninth Ave. Residential/Domestic 1720 Ninth Ave.	1076	2104 Ninth Ave.		c. 1930	Not Eligible
2100 Ninth Ave. Cuther			Residential/Domestic		
2100 Ninth Ave. Residential/Domestic C. 1925 2008 Ninth Ave. Residential/Domestic C. 1930 1824 Ninth Ave. Residential/Domestic C. 1940 1806 Ninth Ave. Residential/Domestic C. 1940 1900 Ninth Ave. Residential/Domestic C. 1940 1724 Ninth Ave. Residential/Domestic C. 1930 1724 Ninth Ave. Residential/Domestic C. 1935 P. 1744 Ninth Ave. Residential/Domestic C. 1935 P	1076.01			c. 1930	Not Eligible
2006 Ninth Ave. Residential/Domestic c. 1935 2006 Ninth Ave. Residential/Domestic c. 1935 2006 Ninth Ave. Residential/Domestic c. 1830 1824 Ninth Ave. Residential/Domestic c. 1840 1806 Ninth Ave. Residential/Domestic 1804 Ninth Ave. Residential/Domestic 1806 Ninth Ave. Residential/Domestic 1724 Ninth Ave. Residential/Domestic 1725 Ninth Ave. Residential/Domestic 1726 Ninth Ave. Residential/Domestic 1727 Ninth Ave. Residential/Domestic 1728 Ninth Ave. Resident			Other		,
Residential/Domestic C. 1935	1077	2100 Ninth Ave.		c. 1925	Not Eligible
2006 Ninth Ave. Residential/Domestic C. 1935 2006 Ninth Ave. Residential/Domestic 1824 Ninth Ave. Residential/Domestic 1804 Ninth Ave. Residential/Domestic 1724 Ninth Ave. Residential/Domestic 1725 Ninth Ave. Residential/Domestic 1726 Ninth Ave. Residential/Domestic 1726 Ninth Ave. Residential/Domestic 1727 Ninth Ave. Residential/Domestic 1728 Ninth Ave. Residential/Domestic 1726 Ninth Ave. Residential/Domestic 1727 Ninth Ave. Residential/Domestic 1728 Ninth Av			Residential/Domestic		1
Residential/Domestic Residential/Domestic 1824 Ninth Ave. Residential/Domestic 1824 Ninth Ave. Residential/Domestic 1806 Ninth Ave. Residential/Domestic 1930 1724 Ninth Ave. Residential/Domestic 1704 Ninth Ave. Residential/Domestic 1705 Ninth Ave. Resid	1078	2008 Ninth Ave.		c. 1935	Not Eligible
1820 Ninth Ave. Residential/Domestic c. 1930 1824 Ninth Ave. Residential/Domestic c. 1940 1806 Ninth Ave. Residential/Domestic c. 1945 1806 Ninth Ave. Residential/Domestic c. 1930 1724 Ninth Ave. Residential/Domestic c. 1930 1724 Ninth Ave. Residential/Domestic c. 1935 1704 Ninth Ave. Residential/Domestic c. 1935			Residential/Domestic		
Residential/Domestic C	1079	2006 Ninth Ave.		c. 1930	Not Eligible
1824 Ninth Ave. Residential/Domestic c. 1940 1824 Ninth Ave. Residential/Domestic c. 1945 1806 Ninth Ave. Residential/Domestic c. 1930 1800 Ninth Ave. Residential/Domestic c. 1930 1724 Ninth Ave. Residential/Domestic c. 1925 1704 Ninth Ave. Residential/Domestic c. 1935			Residential/Domestic		1
1824 Ninth Ave. Residential/Domestic 1.940	1080	1820 Ninth Ave.		c. 1930	Not Eliaible
1824 Ninth Ave. Residential/Domestic c. 1940 1806 Ninth Ave. Residential/Domestic c. 1930 1804 Ninth Ave. Residential/Domestic c. 1930 1724 Ninth Ave. Residential/Domestic c. 1925 1704 Ninth Ave. Residential/Domestic 1704 Ninth Ave. Residential/Domestic			Residential/Domestic		ì
1806 Ninth Ave. Residential/Domestic c. 1945 1804 Ninth Ave. Residential/Domestic c. 1930 1724 Ninth Ave. Residential/Domestic c. 1925 1704 Ninth Ave. Residential/Domestic c. 1935	1081	1824 Ninth Ave.		c. 1940	Not Eliaible
1806 Ninth Ave. Residential/Domestic c. 1945 1804 Ninth Ave. Residential/Domestic c. 1930 1724 Ninth Ave. Residential/Domestic c. 1925 1704 Ninth Ave. Residential/Domestic c. 1935	1		Residential/Domestic)
1804 Ninth Ave. Residential/Domestic 1800 Ninth Ave. Residential/Domestic 1724 Ninth Ave. Residential/Domestic c. 1930 c. 1935 Residential/Domestic 7.04 Ninth Ave. Residential/Domestic	1082	1806 Ninth Ave.		c. 1945	Not Eligible
1804 Ninth Ave. Residential/Domestic 1724 Ninth Ave. Residential/Domestic 1704 Ninth Ave. Residential/Domestic c. 1930 c. 1936 c. 1935			Residential/Domestic		i.
1800 Ninth Ave. Residential/Domestic 1724 Ninth Ave. Residential/Domestic c. 1930 c. 1925 Residential/Domestic c. 1935	1083	1804 Ninth Ave.		c. 1930	Not Eligible
1800 Ninth Ave. Residential/Domestic 1724 Ninth Ave. Residential/Domestic 1704 Ninth Ave. Residential/Domestic c. 1925	!		Residential/Domestic		,
1724 Ninth Ave. Residential/Domestic 1704 Ninth Ave. Residential/Domestic c. 1925	1084	1800 Ninth Ave.		c. 1930	Not Eligible
7724 Ninth Ave. Residential/Domestic 1704 Ninth Ave. Residential/Domestic c. 1925			Residential/Domestic		•
1704 Ninth Ave. C. 1935 Residential/Domestic	1085	1724 Ninth Ave.		c. 1925	Not Eligible
1704 Ninth Ave. c. 1935 Residential/Domestic			Residential/Domestic		
	1086	1704 Ninth Ave.			Not Eligible
)

Site No	Address/Location	Historic Name and Use	Date	Eligibility
1087	905 Blount St.		c. 1930	Not Eligible
		Residential/Domestic		
1088	904 Blount St.		c. 1930	Not Eligible
		Residential/Domestic		
1089	904 Whittemore St.		c. 1935	Not Eligible
		Residential/Domestic		
1090	1001 Whittemore St.		c. 1930	Not Eligible
		Residential/Domestic		
1091	1007 Whittemore St.		c. 1930	Not Eligible
l		Residential/Domestic		•
1092	1708 Brown St.		c. 1930	Not Eligible
		Residential/Domestic		•
1093	1801 Singleton St.		c. 1940	Not Eligible
		Residential/Domestic		
1094	1806 Singleton St.		c. 1930	Not Eligible
		Residential/Domestic		
1095	1805 Singleton St.		c. 1925	Not Eligible
		Residential/Domestic		•
1096	2400 Ninth Ave.		c. 1930	Not Eligible
		Residential/Domestic		•
1097	1519 Grainger Rd.	Rose Hill Cemetery	c. 1910	Not Eligible
		Other		
1098	1203 Grainger Rd.		c. 1930	Not Eligible
		Residential/Domestic		
1099	1109 Grainger Rd.		c. 1935	Not Eligible
		Residential/Domestic		
1100	1103 Grainger Rd.		c. 1930	Not Eligible
		Residential/Domestic		

Site No	Address/Location	Historic Name and Use	Date	Eligibility
1101	1605 Horry St.	Whittemore Elementary School	c. 1954	Not Eligible
		Other		
1102	935 Wright Blvd.	Wright's Grocery Store	c. 1955	Not Eligible
		Commercial		
1103	923 Wright Blvd.	Mary Hemingway House	c. 1930	Not Eligible
		Residential/Domestic		
1104	907 Wright Blvd.		c. 1925	Not Eligible
		Residential/Domestic		
1105	905 Wright Blvd.		c. 1930	Not Eligible
		Residential/Domestic		
1106	903 Wright Blvd.		c. 1925	Not Eligible
		Residential/Domestic		,
1107	2025 Sixth Ave.		c. 1940	Not Eligible
		Residential/Domestic		
1108	2029 Sixth Ave.		c. 1940	Not Eligible
		Residential/Domestic)
1109	2206 Sixth Ave.		c. 1940	Not Eliqible
		Residential/Domestic		
1110	2208 Sixth Ave.		c. 1940	Not Eligible
		Residential/Domestic		
1111	403 Pittman St.		c. 1930	Not Eligible
		Residential/Domestic		
1112	501 Ridge St.		c. 1930	Not Eligible
		Residential/Domestic		
1113	709 Rufus St.		c. 1940	Not Eligible
		Residential/Domestic		
1114	705 Rufus St.		c. 1935	Not Eligible
		Residential/Domestic		•

Site No	Address/Location	Historic Name and Use	Date	Eligibility
1115	503 Live Oak St.		c. 1945	Not Eligible
		Residential/Domestic		
1116	501 Live Oak St.		c. 1940	Not Eligible
		Residential/Domestic		
1117	415 Live Oak St.		c. 1945	Not Eligible
		Residential/Domestic		
1118	416 Live Oak St.		c. 1945	Not Eligible
		Residential/Domestic		,
1119	407 Live Oak St.		c. 1945	Not Eligible
		Residential/Domestic))
1120	403 Live Oak St.		c. 1940	Not Eliaible
ļ		Residential/Domestic		
1121	406 Live Oak St.		c. 1940	Not Eligible
		Residential/Domestic		,
1122	401 Live Oak St.		c. 1940	Not Eligible
		Residential/Domestic		
1123	402 Live Oak St.		c. 1940	Not Eligible
		Residential/Domestic		
1124	2306 Fourth Ave.		c. 1940	Not Eligible
		Residential/Domestic)
1125	2500 Fourth Ave.		c. 1940	Not Eligible
		Residential/Domestic		
1126	404 Palmetto St.		c. 1940	Not Eligible
		Residential/Domestic		,
1127	410 Palmetto St.		c. 1940	Not Eligible
		Residential/Domestic		,
1128	414 Palmetto St.		c. 1940	Not Eligible
		Residential/Domestic		1

1120 50.2 Patimetto St. Residential/Domestic c. 1930 Not Eligible 1131 2501 Namb Ave. Jammetovan Bagrist Church c. 1940 Not Eligible 1132 513 Syvamore St. Residential/Domestic c. 1930 Not Eligible 1133 418 Syvamore St. Residential/Domestic c. 1930 Not Eligible 1134 405 Syvamore St. Residential/Domestic c. 1930 Not Eligible 1134 405 Syvamore St. Residential/Domestic c. 1930 Not Eligible 1135 407 Syvamore St. Residential/Domestic c. 1940 Not Eligible 1136 402 Syvamore St. Residential/Domestic c. 1940 Not Eligible 1137 408 Pearl St. Residential/Domestic c. 1940 Not Eligible 1138 2505 Austin Ave. Residential/Domestic c. 1940 Not Eligible 1141 518 Pearl St. Residential/Domestic c. 1940 Not Eligible 1141 518 Pearl St. Residential/Domestic c. 1940 Not Eligible 1142	Site No	Address/Location	Historic Name and Use	Date	Eligibility
Signature St. Residential/Domestic Co. 1940	1129	502 Palmetto St.		c. 1935	Not Eligible
2501 Minth Ave. Jamestown Baptist Church C. 1950			Residential/Domestic		
2501 Ninth Ave	1130	503 Palmetto St.	Residential/Domestic	c. 1940	Not Eligible
### Sycamore St. Residential/Domestic ### Sycamore St. Residential/Domestic #### Sycamore St. Residential/Domestic ####################################	1131	2501 Ninth Ave.	Jamestown Baptist Church Other	c. 1950	Not Eligible
# 418 Sycamore St. Residential/Domestic c. 1930 # 408 Sycamore St. Residential/Domestic c. 1930 # 407 Sycamore St. Residential/Domestic c. 1940 # 406 Pearl St. Residential/Domestic c. 1940 # 501 Pearl St. Residential/Domestic c. 1940 # Residential/	1132	513 Sycamore St.	Residential/Domestic	c. 1920	Not Eligible
408 Sycamore St. Residential/Domestic c. 1930 407 Syramore St. Residential/Domestic c. 1940 402 Syramore St. Residential/Domestic c. 1940 406 Pearl St. Residential/Domestic c. 1940 501 Pearl St. Residential/Domestic c. 1940 2602 Austin Ave. Residential/Domestic c. 1940 513 Pearl St. Residential/Domestic c. 1940 508 Temple St. Residential/Domestic c. 1940	1133	418 Sycamore St.	Residential/Domestic	c. 1930	Not Eligible
407 Sycamore St. Residential/Domestic c. 1930 402 Sycamore St. Residential/Domestic 406 Pearl St. Residential/Domestic 501 Pearl St. Residential/Domestic 2606 Austin Ave. Residential/Domestic 513 Pearl St. Residential/Domestic 508 Temple St. C. 1930 C. 1940 C. 1940 C. 1940 C. 1940 C. 1940 C. 1940 Residential/Domestic 508 Temple St. Residential/Domestic 508 Temple St. C. 1940 C. 19	1134	408 Sycamore St.	Residential/Domestic	c. 1930	Not Eligible
402 Sycamore St. Residential/Domestic c. 1940 406 Pearl St. Residential/Domestic c. 1935 501 Pearl St. Residential/Domestic c. 1940 2606 Austin Ave. Residential/Domestic c. 1940 513 Pearl St. Residential/Domestic c. 1940 508 Temple St. Residential/Domestic c. 1940	1135	407 Sycamore St.	Residential/Domestic	c. 1930	Not Eligible
406 Pearl St. Residential/Domestic c. 1940 501 Pearl St. Residential/Domestic c. 1940 2606 Austin Ave. Residential/Domestic c. 1940 2602 Austin Ave. Residential/Domestic c. 1930 513 Pearl St. Residential/Domestic c. 1930 508 Temple St. Residential/Domestic c. 1940	1136	402 Sycamore St.	Residential/Domestic	c. 1940	Not Eligible
601 Pearl St. Residential/Domestic 2606 Austin Ave. Residential/Domestic 2602 Austin Ave. Residential/Domestic 513 Pearl St. Residential/Domestic 5. 1940 C. 1940 C. 1930 Residential/Domestic C. 1940 C. 1930	1137	406 Pearl St.	Residential/Domestic	c. 1940	Not Eligible
2602 Austin Ave. 2602 Austin Ave. Residential/Domestic 513 Pearl St. Residential/Domestic 5.1940 c. 1940 c. 1930 Residential/Domestic c. 1940 c. 1930	1138	501 Pearl St.	Residential/Domestic	c. 1935	Not Eligible
2602 Austin Ave. Residential/Domestic 513 Pearl St. Residential/Domestic c. 1940 c. 1930 Residential/Domestic c. 1940	1139	2606 Austin Ave.	Residential/Domestic	c. 1940	Not Eligible
513 Pearl St. Residential/Domestic 508 Temple St. Residential/Domestic	1140	2602 Austin Ave.	Residential/Domestic	c. 1940	Not Eligible
508 Temple St. Residential/Domestic	1141	513 Pearl St.	Residential/Domestic		Not Eligible
	1142				Not Eligible

1142 4.09 Fample St. Residential/Domestic C. 1940 Not Eligible 1146 4.09 Fample St. Residential/Domestic C. 1940 Not Eligible 1146 4.07 Fample St. Residential/Domestic C. 1940 Not Eligible 1147 1705 Fourth Ave. Commercial C. 1940 Not Eligible 1148 1705 Fourth Ave. Commercial C. 1940 Not Eligible 1150 2507 Fourth Ave. Commercial C. 1940 Not Eligible 1151 2504 Fourth Ave. Commercial C. 1940 Not Eligible 1152 2502 Fourth Ave. Residential/Domestic C. 1940 Not Eligible 1154 2504 Fourth Ave. Residential/Domestic C. 1940 Not Eligible 1154 2403 Fourth Ave. Residential/Domestic C. 1940 Not Eligible 1156 2201 Fourth Ave. Residential/Domestic C. 1940 Not Eligible 1156 2201 Fourth Ave. Residential/Domestic C. 1940 Not Eligible 1156 2201 Fourth Ave. Residential/Domestic C. 1940 Not Eligible 1156 2201 Fourth Ave. Residential/Domestic C. 1940 Not Eligible 1157 2201 Fourth Ave. Residential/Domestic C. 1940 Not Eligible 1158 2201 Fourth Ave. Residential/Domestic C. 1940 Not Eligible 1158 2201 Fourth Ave. Residential/Domestic C. 1940 Not Eligible 1159 2201 Fourth Ave. Residential/Domestic C. 1940 Not Eligible 1158 2201 Fourth Ave. Residential/Domestic C. 1940 Not Eligible 1159 2201 Fourth Ave. Residential/Domestic C. 1940 Not Eligible 1159 2201 Fourth Ave. Residential/Domestic C. 1940 Not Eligible 1150 2201 Fourth Ave. Residential/Domestic C. 1940 Not Eligible 1159 2201 Fourth Ave. Residential/Domestic C. 1940 Not Eligible 1150 2201 Fourth Ave. Residential/Domestic C. 1940 Not Eligible 1150 2201 Fourth Ave. Residential/Domestic C. 1940 Not Eligible 1150 2201 Fourth Ave. Residential/Domestic C. 1940 Not Eligible 1150 2201 Fourth Ave. Residential/Domestic C. 1940 Not Eligible 1150 2201 Fourth Ave. Residenti	Site No	Address/Location	Historic Name and Use	Date	Eligibility
408 Tample St. Residential/Domestic C. 1940 406 Tample St. Residential/Domestic C. 1940 407 Tample St. Residential/Domestic Commercial Co	1143	506 Temple St.		c. 1940	Not Eligible
406 Temple St. Residential/Domestic c. 1940 406 Temple St. Residential/Domestic c. 1940 407 Temple St. Residential/Domestic c. 1940 1708 Fourth Ave. Commercial 1701 Fourth Ave. Commercial 2807 Fourth Ave. Commercial 2807 Fourth Ave. Residential/Domestic c. 1940 1701 Sycamore St. Residential/Domestic 2403 Fourth Ave. Residential/Domestic 2209 Fourth Ave. Residential/Domestic 2201 Fourth Ave. Residential/Domestic			Kesidentiai/Domestic		
406 Temple St. Residential/Domestic Co. 1940	1144	408 Temple St.		c. 1940	Not Eligible
4.06 Temple St. Residential/Domestic 4.07 Temple St. Residential/Domestic 2.804 Fourth Ave. Commercial 2.805 Fourth Ave. Residential/Domestic 2.805 Fourth Ave. Residential/Domestic 2.806 Fourth Ave. Residential/Domestic 2.807 Fourth Ave. Residential/Domestic 2.808 Fourth Ave. Residential/Domestic 2.809 Fourth Ave. Residential/Domestic			Residential/Domestic		
1705 Fourth Ave. Residential/Domestic Commercial	1145	406 Temple St.		c. 1940	Not Eligible
1705 Fourth Ave. Residential/Domestic Commercial			Residential/Domestic		
1705 Fourth Ave. Commercial Commercial	1146	407 Temple St.		c. 1940	Not Eligible
1705 Fourth Ave. Commercial Commercial			Residential/Domestic		,
1703 Fourth Ave. Commercial 1701 Fourth Ave. Commercial 2907 Fourth Ave. Commercial 2804 Fourth Ave. Commercial 2802 Fourth Ave. Residential/Domestic 2403 Fourth Ave. Residential/Domestic 2201 Fourth Ave.	1147	1705 Fourth Ave.		c. 1950	Not Eligible
1703 Fourth Ave. Commercial c. 1950 2907 Fourth Ave. Commercial c. 1930 2907 Fourth Ave. Commercial c. 1940 2802 Fourth Ave. Residential/Domestic c. 1940 2403 Fourth Ave. Residential/Domestic c. 1940 2403 Fourth Ave. Residential/Domestic c. 1930 2201 Fourth Ave. Residential/Domestic c. 1930 2201 Fourth Ave. Residential/Domestic c. 1925 PResidential/Domestic c. 1925			Commercial		•
1701 Fourth Ave. Commercial	1148	1703 Fourth Ave.		c. 1950	Not Eligible
2907 Fourth Ave. Commercial c. 1950 2907 Fourth Ave. Commercial c. 1930 2804 Fourth Ave. Residential/Domestic c. 1940 2802 Fourth Ave. Residential/Domestic c. 1940 301 Sycamore St. Residential/Domestic c. 1925 2209 Fourth Ave. Residential/Domestic c. 1930 2201 Fourth Ave. Residential/Domestic c. 1930 2201 Fourth Ave. Residential/Domestic c. 1935			Commercial)
2807 Fourth Ave. 2804 Fourth Ave. 2802 Fourth Ave. Residential/Domestic 2403 Fourth Ave. Residential/Domestic 2403 Fourth Ave. Residential/Domestic 2209 Fourth Ave. Residential/Domestic 2209 Fourth Ave. Residential/Domestic 2201 Fourth Ave. Residential/Domestic	1149	1701 Fourth Ave.		c. 1950	Not Eligible
2804 Fourth Ave. Commercial 2804 Fourth Ave. Residential/Domestic 2802 Fourth Ave. Residential/Domestic 301 Sycamore St. Residential/Domestic 2403 Fourth Ave. Residential/Domestic 2209 Fourth Ave. Residential/Domestic 2201 Fourth Ave. Residential/Domestic 2202 Residential/Domestic 2203 Fourth Ave. Residential/Domestic			Commercial		
2804 Fourth Ave. Residential/Domestic c. 1940 2802 Fourth Ave. Residential/Domestic c. 1940 301 Sycamore St. Residential/Domestic c. 1925 2403 Fourth Ave. Residential/Domestic c. 1930 2201 Fourth Ave. Residential/Domestic c. 1930 2201 Fourth Ave. Residential/Domestic c. 1925	1150	2907 Fourth Ave.		c. 1930	Not Eligible
2802 Fourth Ave. Residential/Domestic 2802 Fourth Ave. Residential/Domestic 2403 Fourth Ave. Residential/Domestic 2209 Fourth Ave. Residential/Domestic 2201 Fourth Ave. Residential/Domestic 2201 Fourth Ave. Residential/Domestic 2.1940 c. 1930 c. 1930 c. 1925			Commercial		•
2802 Fourth Ave. Residential/Domestic 301 Sycamore St. Residential/Domestic 2403 Fourth Ave. Residential/Domestic 2209 Fourth Ave. Residential/Domestic 2201 Fourth Ave. Residential/Domestic	1151	2804 Fourth Ave.		c. 1940	Not Eligible
2802 Fourth Ave. Residential/Domestic 301 Sycamore St. Residential/Domestic 2403 Fourth Ave. Residential/Domestic 2209 Fourth Ave. Residential/Domestic 2201 Fourth Ave. Residential/Domestic c. 1940 c. 1930 Residential/Domestic c. 1930			Residential/Domestic		
301 Sycamore St. Residential/Domestic 2403 Fourth Ave. Residential/Domestic 2209 Fourth Ave. Residential/Domestic 2201 Fourth Ave. Residential/Domestic c. 1925 c. 1930 Residential/Domestic	1152	2802 Fourth Ave.		c. 1940	Not Eligible
301 Sycamore St. Residential/Domestic 2403 Fourth Ave. Residential/Domestic 2209 Fourth Ave. Residential/Domestic c. 1940 c. 1930 c. 1935 Residential/Domestic			Residential/Domestic		•
2403 Fourth Ave. Residential/Domestic 2209 Fourth Ave. Residential/Domestic 2.201 Fourth Ave. Residential/Domestic c. 1940 c. 1930 c. 1935	1153	301 Sycamore St.		c. 1925	Not Eligible
2403 Fourth Ave. Residential/Domestic 2209 Fourth Ave. Residential/Domestic c. 1930 c. 1930 Residential/Domestic c. 1925			Residential/Domestic		•
2209 Fourth Ave. Residential/Domestic c. 1930 Residential/Domestic c. 1925	1154	2403 Fourth Ave.			Not Eligible
2209 Fourth Ave. Residential/Domestic 2201 Fourth Ave. Residential/Domestic c. 1930 c. 1925			Residential/Domestic		
2201 Fourth Ave. c. 1925 Residential/Domestic	1155	2209 Fourth Ave.		c. 1930	Not Eligible
2201 Fourth Ave. c. 1925 Residential/Domestic			Residential/Domestic		
	1156	2201 Fourth Ave.		 	Not Eligible
			Residential/Domestic		•

Site No	Address/Location	Historic Name and Use	Date	Eligibility
1157	2121 Fourth Ave.		c. 1925	Not Eligible
		Residential/Domestic		
1158	2109 Fourth Ave.	Residential/Domestic	c. 1930	Not Eligible
1159	2105 Fourth Ave.	Commercial	c. 1930	Not Eligible
1160	2003 Fourth Ave.	Residential/Domestic	c. 1940	Not Eligible
1161	2100 Fourth Ave.	Residential/Domestic	c. 1955	Not Eligible
1162	2104 Fourth Ave.	Harvey Thompson House Residential/Domestic	1934	Not Eligible
1163	409 Maulden St.	Residential/Domestic	c. 1940	Not Eligible
1164	2107 Ninth Ave.	Residential/Domestic	c. 1930	Not Eligible
1165	2103 Ninth Ave.	Residential/Domestic	c. 1940	Not Eligible
1166	203 Lewis St.	Residential/Domestic	c. 1915	Not Eligible
1167	207 Lewis St.	Residential/Domestic	c. 1915	Not Eligible
1168	209 Lewis St.	Residential/Domestic	c. 1915	Not Eligible
1169	109 Lewis St.	Residential/Domestic	c. 1915	Not Eligible
1170	105 Lewis St.	Residential/Domestic	c. 1930	Not Eligible

Site No	Address/Location	Historic Name and Use	Date	Eligibility
1171	1501 First Ave.		c. 1930	Not Eligible
		Residential/Domestic		
1172	1503 First Ave.		c. 1930	Not Eligible
		Residential/Domestic		
1173	1507 First Ave.		c. 1930	Not Eligible
;		Residential/Domestic		
1174	1508 First Ave.		c. 1930	Not Eligible
		Residential/Domestic		
1175	1413 First Ave.		c. 1930	Not Eligible
		Residential/Domestic		
1176	1411 First Ave.		c. 1930	Not Eligible
		Residential/Domestic		,
1177	105 Powell St.		c. 1930	Not Eligible
-		Residential/Domestic		
1178	107 Powell St.		c. 1930	Not Eligible
		Residential/Domestic		1
1179	109 Powell St.		c. 1930	Not Eligible
		Residential/Domestic		
1180	1504 Second Ave.		c. 1930	Not Eligible
		Residential/Domestic)
1181	1506 Second Ave.		c. 1930	Not Eligible
		Residential/Domestic		
1182	1508 Second Ave.		c. 1930	Not Eligible
		Residential/Domestic		
1183	1510 Second Ave.		c. 1930	Not Eligible
		Residential/Domestic		
1184	1529 Second Ave.		c. 1930	Not Eligible
		Residential/Domestic		

1196 1521 Second Ave. Residential/Ormentic C 1930 Not Eligible 1519 Second Ave. Residential/Ormentic C 1930 Not Eligible 1197 1513 Second Ave. Residential/Ormentic C 1930 Not Eligible 1198 1422 Second Ave. Residential/Ormentic C 1930 Not Eligible 1190 1423 Second Ave. Residential/Ormentic C 1930 Not Eligible 1191 1418 Second Ave. Residential/Ormentic C 1930 Not Eligible 1192 1417 Second Ave. Residential/Ormentic C 1930 Not Eligible 1194 1407 Second Ave. Residential/Ormentic C 1930 Not Eligible 1196 1432 Third Ave. Residential/Ormentic C 1930 Not Eligible 1197 1401 Third Ave. Residential/Ormentic C 1930 Not Eligible 1198 1455 Ave. Residential/Ormentic C 1930 Not Eligible 1199 1450 Third Ave. Residential/Ormentic C 1930 Not Eligible 1190 1450 Third Ave. Residential/Ormentic C 1930 Not Eligible 1198 1450 Third Ave. Commercial C 1930 Not Eligible 1199 1450 Third Ave. C 1930 Not Eligible 1199 1450 Third Ave. C 1930 Not Eligible 1199 1450 Third Ave. C 1930 Not Eligible 1190 1450 Third Ave. C 1930 Third Third Ave. C 1930 Third	Site No	Address/Location	Historic Name and Use	Date	Eligibility
1519 Second Ave. Residential/Domestic C. 1930 1513 Second Ave. Residential/Domestic C. 1930 1422 Second Ave. Residential/Domestic C. 1930 1422 Second Ave. Residential/Domestic C. 1930 1418 Second Ave. Residential/Domestic C. 1930 1419 Second Ave. Residential/Domestic C. 1930 1409 Second Ave. Residential/Domestic C. 1930 1409 Second Ave. Residential/Domestic C. 1930 1407 Third Ave. Residential/Domestic C. 1930 1406 / 1407 Third Ave. Residential/Domestic C. 1940 1406 / 1407 Third Ave. Commercial Commer	1185	1523 Second Ave.		c. 1930	Not Eligible
1519 Second Ave. Residential/Domestic C. 1930 1513 Second Ave. Residential/Domestic C. 1930 1422 Second Ave. Residential/Domestic C. 1930 1415 Second Ave. Residential/Domestic C. 1930 1416 Second Ave. Residential/Domestic C. 1930 1417 Second Ave. Residential/Domestic C. 1930 1405 Second Ave. Residential/Domestic C. 1930 1407 Third Ave. Residential/Domestic Commercial			Kesidential/Domestic		
1509 Second Ave. Residential/Domestic C. 1930 1509 Second Ave. Residential/Domestic C. 1930 1422 Second Ave. Residential/Domestic C. 1930 1422 Second Ave. Residential/Domestic C. 1930 1418 Second Ave. Residential/Domestic C. 1930 1409 Second Ave. Residential/Domestic C. 1930 1401 Third Ave. Residential/Domestic C. 1940 1401 Third Ave. Residential/Domestic C. 1940 1405 I 1407 Third Ave. Residential/Domestic C. 1940 1406 I 1407 Third Ave. Residential/Domestic C. 1940 1406 I 1407 Third Ave. Commercial C. 1940 1408 Second Ave. Residential/Domestic Commercial C. 1940 1408 Second Ave. Residential/Domestic Commercial C. 1940 1408 Second Ave. Residential/Domestic Commercial C	1186	1519 Second Ave.		c. 1930	Not Eligible
1513 Second Ave. Residential/Domestic C. 1930 1422 Second Ave. Residential/Domestic C. 1930 1422 Second Ave. Residential/Domestic C. 1930 1418 Second Ave. Residential/Domestic C. 1930 1418 Second Ave. Residential/Domestic C. 1930 1419 Second Ave. Residential/Domestic C. 1930 1407 Third Ave. Residential/Domestic C. 1940 1407 Third Ave. Commercial C. 1940 1406 / 1407 Third Ave. Commercial C. 1940 P. 1406 / 1407 Third Ave. Commercial C. 1940 P. 1406 / 1407 Third Ave. Commercial C. 1940 P. 1406 / 1407 Third Ave. Commercial C. 1940 P. 1407 Third Ave. Commercial C. 1940 P. 1408 / 1407 Third Ave. Commercial C. 1940 P. 1408 / 1407 Third Ave. Commercial C. 1940 P. 1409 / 1407 Third Ave. Commercial Commercial C. 1940 P. 1400 / 1407 Third Ave. Commercial C. 1940 P. 1400 / 1407 Third Ave. Commercial			Residential/Domestic		
1509 Second Ave. Residential/Domestic c. 1930 1422 Second Ave. Residential/Domestic c. 1930 1420 Second Ave. Residential/Domestic c. 1930 1419 Second Ave. Residential/Domestic 1409 Second Ave. Residential/Domestic 1401 Third Ave. Residential/Domestic 1401 Third Ave. Commercial 1405 Third Ave. Commercial 1406 / 1407 Third Ave. Commercial 1408 Ave. Commercial 1409 Second Ave. Residential/Domestic 1409 Second Ave. Residential/Domestic 1409 Ave. Residential/Domestic 1409 Ave. Commercial 1409 Ave. Commercial 1409 Ave. Commercial 1400 Ave. Commercial	1187	1513 Second Ave.		c. 1930	Not Eligible
1509 Second Ave. Residential/Domestic c. 1930 1422 Second Ave. Residential/Domestic c. 1930 1420 Second Ave. Residential/Domestic c. 1930 1418 Second Ave. Residential/Domestic c. 1930 1409 Second Ave. Residential/Domestic c. 1930 1409 Second Ave. Residential/Domestic c. 1930 1409 Second Ave. Residential/Domestic c. 1930 1401 Third Ave. Residential/Domestic c. 1930 1405 1407 Third Ave. Commercial c. 1940 1406 1407 Third Ave. Commercial c. 1940 1406 1407 Third Ave. Commercial c. 1940 P. 1406 1407 Third Ave. C. 1940 P. 1407 1407 Third Ave. C. 1940 P. 1408 1407 Third Ave. C. 1940 P.		7	Residential/Domestic		
1422 Second Ave. Residential/Domestic c. 1930 1420 Second Ave. Residential/Domestic c. 1930 1418 Second Ave. Residential/Domestic c. 1930 1418 Second Ave. Residential/Domestic c. 1930 1409 Second Ave. Residential/Domestic c. 1930 1407 Second Ave. Residential/Domestic c. 1930 1408 Second Ave. Residential/Domestic c. 1930 1407 Second Ave. Residential/Domestic c. 1930 1408 Second Ave. Residential/Domestic c. 1930 1408 Third Ave. Commercial c. 1940 P. Commer	1188	1509 Second Ave.		c. 1930	Not Eligible
1422 Second Ave. Residential/Domestic c. 1830 1420 Second Ave. Residential/Domestic c. 1830 1418 Second Ave. Residential/Domestic c. 1830 1419 Second Ave. Residential/Domestic 1409 Second Ave. Residential/Domestic 1401 Third Ave. Residential/Domestic 1405 / 1407 Third Ave. Commercial 1406 / 1407 Third Ave. Commercial 1407 Figure Ave. Commercial 1408 Figure Ave. Commercial 1409 Figure Ave. Commercial 1400 Figure Ave.			Residential/Domestic)
1420 Second Ave. Residential/Domestic 1418 Second Ave. Residential/Domestic 1418 Second Ave. Residential/Domestic 1419 Second Ave. Residential/Domestic 1409 Second Ave. Residential/Domestic 1409 Second Ave. Residential/Domestic 1409 Second Ave. Residential/Domestic 1409 Second Ave. Residential/Domestic 1401 Third Ave. Residential/Domestic 1401 Third Ave. Commercial Commercial 1405 / 1407 Third Ave. Commercial	1189	1422 Second Ave.		c. 1930	Not Eligible
1420 Second Ave. Residential/Domestic c. 1930 1418 Second Ave. Residential/Domestic c. 1930 1411 Second Ave. Residential/Domestic c. 1930 1409 Second Ave. Residential/Domestic c. 1940 1401 Third Ave. Commercial c. 1940 1405 / 1407 Third Ave. Commercial			Residential/Domestic		
1418 Second Ave. Residential/Domestic 1418 Second Ave. Residential/Domestic 1411 Second Ave. Residential/Domestic 1409 Second Ave. Residential/Domestic 1407 Second Ave. Residential/Domestic 1409 Second Ave. Residential/Domestic 1401 Third Ave. Residential/Domestic 1401 Third Ave. Residential/Domestic 1401 Third Ave. Commercial 1405 / 1407 Third Ave. Commercial 1405 / 1407 Third Ave. Commercial Comm	1190	1420 Second Ave.		c. 1930	Not Elicible
1418 Second Ave. Residential/Domestic c. 1930 1411 Second Ave. Residential/Domestic c. 1940 1408 Second Ave. Residential/Domestic c. 1930 1409 Second Ave. Residential/Domestic c. 1930 1323 Third Ave. Residential/Domestic c. 1930 1401 Third Ave. Commercial c. 1940 1405 / 1407 Third Ave. Commercial Commercial Commercial			Residential/Domestic		
1411 Second Ave. Residential/Domestic C. 1930 1409 Second Ave. Residential/Domestic C. 1930 1409 Second Ave. Residential/Domestic 1409 Second Ave. Residential/Domestic 1401 Third Ave. Residential/Domestic 1401 Third Ave. Commercial 1405 / 1407 Third Ave. Commercial 1406 / 1407 Third Ave. Commercial 1407 Third Ave. Commercial 1408 / 1407 Third Ave. Commercial 1408 / 1407 Third Ave. Commercial 1409 Second Ave	1191	1418 Second Ave.		c. 1930	Not Eligible
1411 Second Ave. Residential/Domestic c. 1930 1409 Second Ave. Residential/Domestic c. 1930 1407 Second Ave. Residential/Domestic c. 1930 1409 Second Ave. Residential/Domestic c. 1930 1323 Third Ave. Residential/Domestic c. 1930 1401 Third Ave. Commercial c. 1940 1405 / 1407 Third Ave. Commercial c. 1940			Residential/Domestic		
1409 Second Ave. Residential/Domestic 1.940 Residential/Domestic 1.930 Residential/Domestic 1.940 Residentia	1192	1411 Second Ave.		c. 1930	Not Eligible
1409 Second Ave. Residential/Domestic c. 1940 1407 Second Ave. Residential/Domestic c. 1930 1409 Second Ave. Residential/Domestic c. 1930 1323 Third Ave. Residential/Domestic c. 1940 1401 Third Ave. Commercial c. 1940 1405 / 1407 Third Ave. Commercial c. 1940			Residential/Domestic		
1407 Second Ave. Residential/Domestic C. 1930 1409 Second Ave. Residential/Domestic 1323 Third Ave. Residential/Domestic 1401 Third Ave. Commercial 1405 / 1407 Third Ave. Commercial 1407 Third Ave. Commercial 1408 / 1407 Third Ave. Commercial 1409 / 1407 Third Ave. Commercial 1405 / 1407 Third Ave. Commercial 1406 / 1407 Third Ave. Commercial 1407 Third Ave. Commercial 1408 / 1407 Third Ave. Commercial 1408 / 1407 Third Ave. Commercial 1408 / 1407 Third Ave. Commercial 1409 / 1407 Third Ave. Commercial 1400 / 1407 Third Ave. Commercial	1193	1409 Second Ave.		c. 1940	Not Eliaible
1407 Second Ave. Residential/Domestic 1409 Second Ave. Residential/Domestic 1323 Third Ave. Residential/Domestic 1401 Third Ave. Commercial Commercial Commercial Commercial Commercial Commercial Commercial Commercial			Residential/Domestic		
1409 Second Ave. Residential/Domestic c. 1930 1323 Third Ave. Residential/Domestic c. 1930 1401 Third Ave. Commercial c. 1940 1405 / 1407 Third Ave. Commercial c. 1940	1194	1407 Second Ave.		c. 1930	Not Eligible
1409 Second Ave. Residential/Domestic 1323 Third Ave. Residential/Domestic 1401 Third Ave. Commercial 1405 / 1407 Third Ave. Commercial Commercial			Residential/Domestic		
1323 Third Ave. Residential/Domestic 1401 Third Ave. Commercial 1405 / 1407 Third Ave. Commercial Commercial	1195	1409 Second Ave.		c. 1930	Not Eligible
1323 Third Ave. Residential/Domestic 1401 Third Ave. Commercial Commercial Commercial c. 1940 c. 1940			Residential/Domestic		•
1401 Third Ave. Commercial 1405 / 1407 Third Ave. Commercial c. 1940 c. 1940	1196	1323 Third Ave.		c. 1930	Not Eligible
1401 Third Ave. Commercial 1405 / 1407 Third Ave. Commercial			Residential/Domestic		•
1405 / 1407 Third Ave. Commercial	1197	1401 Third Ave.		c. 1940	Not Eligible
1405 / 1407 Third Ave. c. 1940			Commercial		
	1198	1405 / 1407 Third Ave.		c. 1940	Not Eligible
			Commercial		

1200 1419 Third Ave. Commercial c. 1940 Not Biggle 1201 200 Fowerl St. Commercial c. 1940 Not Biggle 1201 200 Fowerl St. Residential/Domestic c. 1925 Not Biggle 1202 1601 Third Ave. Residential/Domestic c. 1930 Not Biggle 1203 1602 Third Ave. Residential/Domestic c. 1935 Not Biggle 1204 104 Long Ave. Extension Residential/Domestic c. 1935 Not Biggle 1204 35th Ave. between Em St. and Laurel St. Residential/Domestic c. 1930 Not Biggle 1206 Stath Ave. between Em St. and Laurel St. Residential/Domestic c. 1930 Not Bigble 1206 Stath Ave. between Em St. and Laurel St. Residential/Domestic c. 1930 Not Bigble 1206 Stath Ave. between Em St. and Laurel St. Residential/Domestic c. 1930 Not Bigble 1207 Stath Ave. between Em St. and Laurel St. Residential/Domestic c. 1930 Not Bigble 1208 Stath Ave. between Em St. and Laurel St. Residential/Domest	Site No	Address/Location	Historic Name and Use	Date	Eligibility
1413 Third Ave. and Powell St. Commercial Commercial Commercial Commercial Commercial Commercial Commercial Commercial Residential/Domestic C. 1925 1601 Third Ave. Residential/Domestic C. 1935 1602 Third Ave. Extension Residential/Domestic C. 1946 1004 Long Ave. Extension Residential/Domestic C. 1946 1004 Long Ave. Extension Residential/Domestic C. 1939 1005 Country Club Dr. Residential/Domestic C. 1939 1006 Country Club Dr. Residential/Domestic C. 1930 1006 Country Club Dr. Residential/Domestic C. 1930 1006 Country Club Dr. Residential/Domestic C. 1930 11723 Sixteenth Ave. Residen	1199	1417 Third Ave.		c. 1950	Not Eligible
1418 Third Ave. and Powel St. Commercial Commercial			Commercial		
1861 Third Ave. Residential/Domestic C. 1925	1200	1418 Third Ave. and Powell St.		c. 1940	Not Eligibte
1601 Third Ave. Residential/Domestic C. 1925			Commercial		
1601 Third Ave. Residential/Domestic C. 1925	1201	209 Powell St.		c. 1925	Not Eligible
1601 Third Ave. Residential/Domestic C. 1925 1603 Third Ave. Residential/Domestic C. 1930 104 Long Ave. Extension Residential/Domestic C. 1945 109 Country Club Dr. Residential/Domestic Confederate Memorial Confederate Me			Residential/Domestic		
1603 Third Ave. Residential/Domestic C. 1930 104 Long Ave. Extension Residential/Domestic C. 1945 109 Country Club Dr. Residential/Domestic Confederate Memorial 1939 109 Country Club Dr. Residential/Domestic Confederate Memorial 1939 100 Country Club Dr. Residential/Domestic Confederate Memorial 1939 100 Country Club Dr. Residential/Domestic Confederate Memorial Confederate Memor	1202	1601 Third Ave.		c. 1925	Not Eligible
1603 Third Ave. Residential/Domestic C. 1930 104 Long Ave. Extension Residential/Domestic C. 1945 109 Country Club Dr. Residential/Domestic C. 1925 Sixth Ave. between Elm St. and Laurel St. Confederate Memorial 1939 Wright Bivd. and Hemingway St. Residential/Domestic C. 1950 918/920 Wright Bivd. Residential/Domestic C. 1925 922 Wright Bivd. Residential/Domestic C. 1930 1716 Sixteenth Ave. Residential/Domestic C. 1930 1723 Sixteenth Ave. Residential/Domestic C. 1930 1724 Sixteenth Ave.			Residential/Domestic		
104 Long Ave. Extension Residential/Domestic	1203	1603 Third Ave.		c. 1930	Not Eligible
104 Long Ave. Extension Residential/Domestic Sixth Ave. between Elm St. and Laurel St. Sixth Ave. between Elm St. and Laurel St. Other Wright Bivd. and Hemingway St. Residential/Domestic 918/920 Wright Bivd. Residential/Domestic 928 Wright Bivd. Residential/Domestic 932 Wright Bivd. Residential/Domestic 1716 Sixteenth Ave. Residential/Domestic 1723 Sixteenth Ave. Residential/Domestic 1723 Sixteenth Ave. Residential/Domestic 1730 Sixteenth Ave. Residential/Domestic 1730 Sixteenth Ave. Residential/Domestic 1730 Sixteenth Ave. Residential/Domestic 1730 Residential/Domestic 1730 Residential/Domestic 1730 Residential/Domestic 1730 Residential/Domestic 1730 Residential/Domestic			Residential/Domestic		
109 Country Club Dr. Residential/Domestic Confederate Memorial 1939	1204	104 Long Ave. Extension		c. 1945	Not Eligible
109 Country Club Dr. Residential/Domestic 2, 1925			Residential/Domestic		,
Sixth Ave. between Elm St. and Laurel St. Confederate Memorial Other 1939 Wright Bivd. and Hemingway St. Residential/Domestic c. 1950 918/920 Wright Bivd. Residential/Domestic c. 1925 928 Wright Bivd. Residential/Domestic c. 1925 1716 Sixteenth Ave. Residential/Domestic c. 1930 1722 Sixteenth Ave. Residential/Domestic c. 1930 Residential/Domestic c. 1930	1205	109 Country Club Dr.		c. 1925	Not Eligible
Sixth Ave. between Elm St. and Laurel St. Other Confederate Memorial 1939 Wright Blvd. and Hemingway St. Residential/Domestic c. 1950 918/920 Wright Blvd. Residential/Domestic c. 1925 928 Wright Blvd. Residential/Domestic c. 1925 1716 Sixteenth Ave. Residential/Domestic c. 1930 1723 Sixteenth Ave. Residential/Domestic c. 1930			Residential/Domestic		•
Wright Bivd. and Hemingway St. Residential/Domestic c. 1950 918/920 Wright Bivd. Residential/Domestic c. 1925 928 Wright Bivd. Residential/Domestic c. 1925 932 Wright Bivd. Residential/Domestic c. 1930 1716 Sixteenth Ave. Residential/Domestic c. 1930 1723 Sixteenth Ave. Residential/Domestic c. 1930	1206	Sixth Ave. between Elm St. and Laurel St.		1939	Contributes to Eligible District
Wright Blvd. and Hemingway St. Residential/Domestic c. 1950 918/920 Wright Blvd. Residential/Domestic c. 1925 928 Wright Blvd. Residential/Domestic c. 1930 1716 Sixteenth Ave. Residential/Domestic c. 1930 1723 Sixteenth Ave. Residential/Domestic c. 1930			Other		
918/920 Wright Blvd. Residential/Domestic c. 1950 928 Wright Blvd. Residential/Domestic c. 1925 932 Wright Blvd. Residential/Domestic c. 1925 1716 Sixteenth Ave. Residential/Domestic c. 1930 1723 Sixteenth Ave. Residential/Domestic c. 1930 1723 Sixteenth Ave. Residential/Domestic c. 1930	1207	Wright Blvd. and Hemingway St.		c. 1950	Not Eligible
918/920 Wright Blvd. Residential/Domestic 928 Wright Blvd. Residential/Domestic 1716 Sixteenth Ave. Residential/Domestic 1723 Sixteenth Ave. Residential/Domestic 1723 Sixteenth Ave. Residential/Domestic 1723 Sixteenth Ave. Residential/Domestic 1 Residential/Domestic			Residential/Domestic		•
928 Wright Blvd. Residential/Domestic 932 Wright Blvd. Residential/Domestic 1716 Sixteenth Ave. Residential/Domestic c. 1925 Residential/Domestic c. 1930 Residential/Domestic 7723 Sixteenth Ave. Residential/Domestic	1208	918/920 Wright Blvd.		c. 1950	Not Eligible
928 Wright Blvd. 932 Wright Blvd. 1716 Sixteenth Ave. 1723 Sixteenth Ave. Residential/Domestic c. 1925 c. 1925 Residential/Domestic c. 1930 c. 1930 Residential/Domestic			Residential/Domestic		•
932 Wright Blvd. Residential/Domestic 1716 Sixteenth Ave. Residential/Domestic 1723 Sixteenth Ave. Residential/Domestic c. 1930 Residential/Domestic	1209	928 Wright Blvd.		c. 1925	Not Eligible
932 Wright Blvd. Residential/Domestic 1716 Sixteenth Ave. Residential/Domestic c. 1930 Residential/Domestic c. 1930			Residential/Domestic		
1716 Sixteenth Ave. Residential/Domestic 1723 Sixteenth Ave. Residential/Domestic c. 1930 Residential/Domestic	1210	932 Wright Blvd.		c. 1925	Not Eligible
1716 Sixteenth Ave. Residential/Domestic 1723 Sixteenth Ave. Residential/Domestic			Residential/Domestic		
1723 Sixteenth Ave. c. 1930 Residential/Domestic	1211	1716 Sixteenth Ave.		c. 1930	Not Eligible
1723 Sixteenth Ave. c. 1930 Residential/Domestic			Residential/Domestic		
Residential/Domestic	1212	1723 Sixteenth Ave.		c. 1930	Not Eligible
	ļ		Residential/Domestic		

Site No	Address/Location	Historic Name and Use	Date	Eligibility
1213	1313 Lakeland Dr.	Residential/Domestic	c. 1952	Not Eligible
1216	1301 Fifth Ave.		c. 1925	Contributes to Eligible District
		Residential/Domestic		
1217	1207 Fifth Ave.	William A. Freeman House	1912	Contributes to Eligible District
		Residential/Domestic		
1217.01	408 Beaty St.		c. 1925	Contributes to Eligible District
		Residential/Domestic		
1217.02	1217.02 1207 Fifth Ave.		c. 1925	Contributes to Eligible District
		Other		
1218	1204 Fifth Ave.	John C. Spivey House	c. 1900	Contributes to Eliaible District
		Residential/Domestic		•
1219	1202 Fifth Ave.	Thomas Boyd Ludlam House	c. 1925	Contributes to Eligible District
		Residential/Domestic)
1219.01	1202 Fifth Ave.		c. 1925	Contributes to Eligible District
		Other		
1220	1201 Fifth Ave.		c. 1905	Contributes to Eligible District
		Residential/Domestic		
1221	1107 Fifth Ave.	Mayers-McMillan-Thomas House	1892	Contributes to Elicible District
		Residential/Domestic		
1222	1108 Fifth Ave.	H.G. Cushman House	c. 1938	Contributes to Eligible District
		Residential/Domestic		
1223	1106 Fifth Ave.	George Jenkins House	1909	Contributes to Eligible District
		Residential/Domestic		
1224	902 Laurel St.		c. 1925	Contributes to Eligible District
		Residential/Domestic		3
1225	707 Laurel St.		c. 1925	Contributes to Eligible District
		Residential/Domestic		3

1227 (1902) Laurel St. L.D. McGraft House Residential Danselsc c. 1955 Contributes to Biggle District 1227 (1902) Laurel St. Residential Danselsc c. 1965 Contributes to Biggle District 1227 (1902) Laurel St. Residential Danselsc c. 1965 Contributes to Biggle District 1228 (50 Laurel St. Residential Danselsc c. 1965 Contributes to Biggle District 1229 (604 Laurel St. Residential Danselsc c. 1965 Contributes to Biggle District 1220 (604 Laurel St. Residential Danselsc c. 1967 Contributes to Biggle District 1220 (604 Laurel St. Residential Danselsc c. 1970 Contributes to Biggle District 1221 (11 Laurel St. Residential Danselsc c. 1970 Contributes to Biggle District 1222 (2004 Laurel St. Residential Danselsc c. 1970 Contributes to Biggle District 1223 (2004 Laurel St. Residential Danselsc c. 1970 Contributes to Biggle District 1224 (2004 Laurel St. Residential Danselsc c. 1970 Contributes to Biggle District 1225 (2004 Laurel St. Residential Danselsc c. 1970 Contributes to Biggle District	Site No	Address/Location	Historic Name and Use	Date	Eligibility
Robert B. Scarborough House Cr. 1885	1226	702 Laurel St.	L.D. McGrath House Residential/Domestic	c. 1925	Contributes to Eligible District
604 Laurel St. Residential/Domestic C. 1885 6104 Laurel St. John McDermott House C. 1882, 1886 625 Laurel St. Gaussy House Causey House C. 1876 635 Laurel St. Causey House Causey House C. 1876 635 Laurel St. Residential/Domestic Causey House C. 1876 635 Laurel St. Residential/Domestic Residential/Domestic C. 1870 630 Laurel St. Norton Drug Sture / Methodist Parsonage / Edward Buroughs House C. 1870 630 Laurel St. Residential/Domestic C. 1950 630 Wright Blvd. Vereen House C. 1955 P. Residential/Domestic Residential/Domestic C. 1925 P. Residential/Domestic Residential/Domestic C. 1925 P. Residential/Domestic C. 192	1227	609 Laurel St.	Robert B. Scarborough House Residential/Domestic	c. 1885	Contributes to Eligible District
604 Laurel St. John McDermott House Residential/Domestic Residential/Domestic Residential/Domestic Residential/Domestic Causey House Residential/Domestic Residential/Domestic Residential/Domestic Residential/Domestic Residential/Domestic Causey House Residential/Domestic Residential/Domestic Residential/Domestic Causey House Cau	1227.01		Residential/Domestic	c. 1885	Contributes to Eligible District
604 Laurel St. Sessions-Mariove House C. 1925	1228	610 Laurel St.	John McDermott House Residential/Domestic	c. 1882, 1896	Not Eligible
805 Laurel St. Causey House Residential/Domestic Residential/Domestic Causey House Co. 1910	1229	604 Laurel St.	Sessions-Marlowe House Residential/Domestic	c. 1925	Contributes to Eligible District
511 Laurel St. Norton-Anderson-Nye House c. 1910 Residential/Domestic Residential/Domestic c. 1870 .01 509 Laurel St. Other c. 1950 .01 509 Laurel St. Other c. 1950 .01 Stor Laurel St. Residential/Domestic c. 1915 .030 Wright Blvd. Vereen House c. 1925 Residential/Domestic c. 1925 1908 Ninth Ave. Residential/Domestic c. 1920 1005 Live Oak St. Residential/Domestic c. 1920 Residential/Domestic c. 1910 Residential/Domestic c. 1910	1230	605 Laurel St.	Causey House Residential/Domestic	c. 1876	Contributes to Eligible District
509 Laurel St. Norton Drug Store / Methodist Parsonage / Edward Burroughs House c. 1870 .01 509 Laurel St. Other c. 1950 507 Laurel St. Residential/Domestic c. 1915 930 Wright Blvd. Vereen House c. 1925 1908 Ninth Ave. Residential/Domestic c. 1926 1005 Live Dak St. Residential/Domestic c. 1920 506 Elm St. King House c. 1910	1231	511 Laurel St.	Norton-Anderson-Nye House Residential/Domestic	c. 1910	Contributes to Eligible District
507 Laurel St. Other c. 1950 507 Laurel St. Residential/Domestic c. 1925 930 Wright Blvd. Vereen House c. 1925 1908 Ninth Ave. Residential/Domestic c. 1920 1005 Live Oak St. Residential/Domestic c. 1920 506 Elm St. King House c. 1910 Residential/Domestic c. 1910	1232	509 Laurei St.	Norton Drug Store / Methodist Parsonage / Edward Burroughs House Residential/Domestic	c. 1870	Contributes to Eligible District
607 Laurel St. Residential/Domestic 930 Wright Blvd. Vereen House Residential/Domestic 1908 Ninth Ave. Residential/Domestic 1005 Live Oak St. Residential/Domestic 506 Elm St. Residential/Domestic 506 Elm St. Residential/Domestic	1232.01		Other	c. 1950	Contributes to Eligible District
930 Wright Blvd. Residential/Domestic 1908 Ninth Ave. 1908 Ninth Ave. Residential/Domestic 1005 Live Oak St. Residential/Domestic 506 Elm St. King House c. 1925 c. 1920 Residential/Domestic c. 1920	1233	507 Laurel St.	Residential/Domestic	c. 1915	Contributes to Eligible District
1908 Ninth Ave. Residential/Domestic 1005 Live Oak St. Residential/Domestic 506 Elm St. King House c. 1920 c. 1920 Residential/Domestic	1234	930 Wright Blvd.	Vereen House Residential/Domestic	c. 1925	Not Eligible
1005 Live Oak St. Residential/Domestic 606 Elm St. King House 606 Elm St. c. 1910 Residential/Domestic c. 1910	1235	1908 Ninth Ave.	Residential/Domestic	c. 1925	Not Eligible
506 Elm St. King House c. 1910 Residential/Domestic	1236	1005 Live Oak St.	Residential/Domestic	c. 1920	Not Eligible
	1237	506 Elm St.	King House Residential/Domestic	c. 1910	Contributes to Eligible District

1238 604 Elm St. William B. King House Residential/Domestic Contributes Contribute	Site No	Address/Location	Historic Name and Use	Date	Eligibility
806 Etm St. Residential/Domestic C. 1925	1238	604 Elm St.	William B. King House Residential/Domostic	1924-1927	Contributes to Eligible District
First House V.F. Platt House C. 1925	1239	606 Elm St.	Residential/Domestic	c. 1900	Contributes to Eligible District
706 Elm St. W.A. Stilley, St. House Residential/Domestic C. 1920	1240	610 Elm St.	V.F. Platt House Residential/Domestic	c. 1925	Contributes to Eligible District
1001 Elm St. Gurganue-Collins House C. 1862 Residential/Domestic Residential/Domestic C. 1840 C. 1850 C. 1850	1241	706 Elm St.	W.A. Stilley, Sr. House Residential/Domestic	c. 1920	Contributes to Eligible District
1001 Elm St. Residential/Domestic C. 1850 Residential/Domestic C. 1850 Residential/Domestic C. 1850 Residential/Domestic C. 1930 Chter C	1242	902 Elm St.	Gurganus-Collins House Residential/Domestic	c. 1862	Contributes to Eligibie District
1001 Elm St. Bell-Marsh House Residential/Domestic Residential/Domestic C. 1930 C. 1931 C. 1932 C. 1933 C. 1933 C. 1933 C. 1933 C. 1934 C. 1934 C. 1934 C. 1935 C. 1	1242.01		Residential/Domestic	c. 1840	Contributes to Eligible District
1307 Elm St. Bell-Marsh House garage c. 1930 1307 Elm St. Residential/Domestic c. 1900 1406 Ninth Ave. Residential/Domestic c. 1900 1311 Ninth Ave. S.P. Hawes House garage c. 1918 0.01 1311 Ninth Ave. S.P. Hawes Greenhouse garage c. 1918 1308 Ninth Ave. S.P. Hawes Greenhouse c. 1918 1308 Ninth Ave. S.P. Hawes Greenhouse c. 1925 1308 Ninth Ave. Residential/Domestic c. 1925	1243	1001 Elm St.	Bell-Marsh House Residential/Domestic	c. 1850	Contributes to Eligible District
1307 Elm St. Residential/Domestic 1.925 Residential/Domestic 1.916 Ninth Ave. Residential/Domestic 1.911 Ninth Ave. S.P. Hawes House garage C. 1918 Other Other	1243.01	1001 Elm St.	Bell-Marsh House garage Other	c. 1930	Contributes to Eligible District
1406 Ninth Ave. Residential/Domestic c. 1900 1311 Ninth Ave. S.P. Hawes House garage 1918 .01 1311 Ninth Ave. S.P. Hawes House garage c. 1918 .02 1311 Ninth Ave. S.P. Hawes Greenhouse c. 1918 .02 1311 Ninth Ave. Other c. 1918 1308 Ninth Ave. Nurses' Home c. 1925 Residential/Domestic c. 1925	1244	1307 Elm St.	Residential/Domestic	c. 1925	Not Eligible
1311 Ninth Ave. S.P. Hawes House .01 1311 Ninth Ave. S.P. Hawes House garage c. 1918 .02 1311 Ninth Ave. S.P. Hawes Greenhouse c. 1918 1308 Ninth Ave. Nurses' Home c. 1925 Residential/Domestic Residential/Domestic	1245	1406 Ninth Ave.	Residential/Domestic	c. 1900	Not Eligible
Of 1311 Ninth Ave. S.P. Hawes House garage c. 1918 Other S.P. Hawes Greenhouse c. 1918 1308 Ninth Ave. Nurses' Home c. 1925 Residential/Domestic c. 1925	1246	1311 Ninth Ave.	S.P. Hawes House Residential/Domestic	1918	Contributes to Eligible District
Co. 1918 Other 1308 Ninth Ave. S.P. Hawes Greenhouse C. 1918 C. 1918 C. 1925 Residential/Domestic	1246.01	1311 Ninth Ave.	S.P. Hawes House garage Other	c. 1918	Contributes to Eligible District
1308 Ninth Ave. C. 1925 Residential/Domestic	1246.02	1311 Ninth Ave.	S.P. Hawes Greenhouse Other	c. 1918	Contributes to Eligible District
	1247	1308 Ninth Ave.	Nurses' Home Residential/Domestic	c. 1925	Not Eligible

1248 1306 North Ave. Residential/Domestic c. 1925 Contributes to Eligible Dientic 1248 1304 North Ave. Opter Contributes to Eligible Dientic 1259 1304 North Ave. Trompson House Canada 1250 1300 North Ave. Calculation Calculation 1251 1301 North Ave. Calculation Canada 1252 1301 North Ave. Calculation Calculation 1253 1301 North Ave. Calculation Calculation 1254 1301 North Ave. Calculation Calculation 1255 2101 Oak St. Residential/Domestic Calculation 1256 1304 Oak St. Residential/Domestic Calculation 1257 1011 Tin Top Aley Residential/Domestic Calculation 1258 1011 Pine St. Residential/Domestic	Site No	Address/Location	Historic Name and Use	Date	Eligibility
1304 Ninth Ave. Thompson House C. 1925 1304 Ninth Ave. Residential/Domestic C. 1926 1304 Oak St. Residential/Domestic C. 1926 1011 Tin Top Alley Residential/Domestic C. 1916 P. Residential/Domestic C. 1916 P. Residential/Domestic C. 1918 P. Residential/Domestic C. 1918 P. Residential/Domestic C. 1918 P. Residential/Domestic C. 1918 P. Residential/Domestic C. 1920	1248	1306 Ninth Ave.	Bacidantia/Domastia	c. 1925	Contributes to Eligible District
1304 Ninth Ave. Thompson House Residential/Domestic Cathour House Residential/Domestic C. 1900 Ninth Ave. Cathour House Residential/Domestic C. 1900(?) 1300 Ninth Ave. Other Residential/Domestic C. 1900(?) 1301 Ninth Ave. McNell-Bell House Residential/Domestic C. 1925 1401 Ninth Ave. Residential/Domestic C. 1925 1501 Oak St. Residential/Domestic C. 1930 1501 Ninth Ave. Ninth Ave. Ninth Ave. Ninth Ave. Residential/Domestic C. 1930 1501 Ninth Ave. Ninth	1248.01	1306 Ninth Ave.		c. 1925	Contributes to Eligible District
1300 Ninth Ave. Thompson House Residential/Domestic 1300 Ninth Ave. Cahoun House C. 1900(?) 1300 Ninth Ave. Cahoun House Residential/Domestic C. 1900(?) 1301 Ninth Ave. Michell House Residential/Domestic C. 1900(?) 1301 Ninth Ave. Residential/Domestic C. 1925 I 1304 Oak St. Residential/Domestic C. 1930 I 1304 Oak St. Residential/Domestic C. 1930 I 1504 Oak St. Residential/Domestic C. 1930 I 1011 Tin Top Alley Residential/Domestic C. 1930 I 1011 Tin Top Alley Residential/Domestic C. 1930 I 1011 Dine St. Residential/Domestic C. 1930 I 1010 Burnoughs St. Residential/Domestic C. 1930 I Residential/Domestic C. 1930 I 1010 Burnoughs St. Residential/Domestic C. 1930 I 1010 Burnoughs St. Residential/Domestic C. 1930 I 1011 Tin Top Alley Residential/Domestic C. 1930 I 1010 Burnoughs St. Residential/Domestic C. 1930 I 1011 Tin Top Alley Residential/Domestic C. 1930 I 1012 Tin Top Alley Residential/Domestic C. 1930 I 1013 Tin Top Alley Residential/Domestic C. 1930 I 1014 Tin Top Alley Residential/Domestic C. 1930 I 1015 Tin Top Alley Residential/Domestic C. 1930 I 1017 Tin Top Alley Residential/Domestic C. 1930 I 1018 Tin Top Alley Residential/Domestic C. 1930 I 1019 Tin Top Alley Residential/Domestic C. 1930 I 1010 Tin Top Alley Residential/Domestic C. 1930 I 1011 Tin Top Alley Residential/Domestic C. 1930 I 1012 Tin Top Alley Residential/Domestic C. 1930 I 1013 Tin Top Alley Residential/Domestic C. 1930 I 1014 Tin Top Alley Residential/Domestic C. 1930 I 1015 Tin Top Alley Residential/Domestic C. 1930 I 1016 Tin Top Alley Residential/Domestic C. 1930 I 1017 Tin Top Alley Residential/Domestic C. 1930 I 1018 Tin Top Alley Residential/Domestic C. 1930 I 1019 Tin Top Alley Residential/Domesti			Other		
1300 Ninth Ave. Cathoun House Residential/Domestic Cathoun House Residential/Domestic Cathoun House Residential/Domestic Cathoun House Catho	1249	1304 Ninth Ave.	Thompson House	c. 1900	Contributes to Eligible District
1300 Ninth Ave. Calhoun House Residential/Domestic C. 1950 1301 Ninth Ave. Other Residential/Domestic C. 1900(?) 1301 Ninth Ave. McMell-Bell House C. 1925 1304 Dak St. Residential/Domestic C. 1910 1304 Dak St. Residential/Domestic C. 1925 1304 Dak St. Residential/Domestic C. 1925 1304 Dak St. Residential/Domestic C. 1930 1011 Tin Top Alley Residential/Domestic C. 1930 1011 Tin Top Alley Residential/Domestic C. 1930 1010 Burroughs St. Residential/Domestic C. 1930 1011 Burroughs St. Residential/Dome			Residential/Domestic		
Table Residential/Domestic Cuther Cuther Cuther Cuther Cuther Cuther Cuther Cuther Residential/Domestic Cuther Residential/Domestic Cuther Cuthe	1250	1300 Ninth Ave.	Calhoun House	c. 1850	Contributes to Eligible District
1300 Ninth Ave. Other			Residential/Domestic		
1301 Ninth Ave. McNeil-Beil House Residential/Domestic Residential/Domestic C : 1925 L 2101 Oak St. Residential/Domestic C : 1925 L 1904 Oak St. Residential/Domestic C : 1925 L 1011 Tin Top Alley Residential/Domestic C : 1910 L 1011 Pine St. Residential/Domestic C : 1910 L 1011 Dine St. Residential/Domestic C : 1915 L 1010 Burroughs St. Residential/Domestic C : 1920 D 1011 Dine St. Residential/Domestic D 1011 Dine St. D 1012 Dine St. D 1013 Dine St. D 1014 Dine St. D 1015 Dine St. D	1250.01	1300 Ninth Ave.		c. 1900(?)	Contributes to Eligible District
1301 Ninth Ave. McNeill Bell House Residential/Domestic C. 1925 806 Main St. Residential/Domestic C. 1910 2101 Oak St. Residential/Domestic C. 1910 1904 Oak St. Residential/Domestic C. 1925 1904 Oak St. Residential/Domestic C. 1925 1011 Tin Top Alley Residential/Domestic C. 1910 1011 Tin Top Alley Residential/Domestic C. 1910 1011 Din Burroughs St. Residential/Domestic C. 1920 P. Residential/D	ļ		Other		,
Residential/Domestic Residential/Domestic C. 1925 2122 Oak St. Residential/Domestic C. 1910 2122 Oak St. Residential/Domestic C. 1925 2122 Oak St. Residential/Domestic C. 1925 2701 Ninth Ave. Residential/Domestic C. 1930 1011 Tin Top Alley Residential/Domestic C. 1910 1010 Burroughs St. Residential/Domestic C. 1920 P. Residential/Domestic C.	1251	1301 Ninth Ave.	McNeill-Beil House	c. 1880	Contributes to Eligible District
806 Main St. Residential/Domestic c. 1925 2122 Oak St. Residential/Domestic c. 1910 2122 Oak St. Residential/Domestic c. 1925 1904 Oak St. Residential/Domestic c. 1930 2701 Ninth Ave. Residential/Domestic c. 1910 1011 Pine St. Residential/Domestic c. 1910 1010 Burroughs St. Residential/Domestic c. 1920 P. Residential/Domestic c. 1920			Residential/Domestic		,
Residential/Domestic C. 1910	1252	806 Main St.		c. 1925	Not Eligible
2122 Oak St. Residential/Domestic c. 1925 2122 Oak St. Residential/Domestic c. 1925 1904 Oak St. Residential/Domestic 2701 Ninth Ave. Residential/Domestic 1011 Tin Top Alley Residential/Domestic 1011 Pine St. Residential/Domestic 1010 Burroughs St. C. 1920 P. C. 1920 P			Residential/Domestic		
2122 Oak St. Residential/Domestic 1904 Oak St. Residential/Domestic 2701 Ninth Ave. Residential/Domestic 1011 Tin Top Alley Residential/Domestic 1010 Burroughs St. Residential/Domestic 1010 Burroughs St. Residential/Domestic 1010 Burroughs St. Residential/Domestic 1012 Residential/Domestic 1012 Residential/Domestic 1012 Residential/Domestic	1253	2101 Oak St.		c. 1910	Not Eligible
2122 Oak St. Residential/Domestic c. 1925 1904 Oak St. Residential/Domestic c. 1925 2701 Ninth Ave. Residential/Domestic c. 1930 1011 Tin Top Alley Residential/Domestic c. 1910 1010 Burroughs St. Residential/Domestic c. 1920			Residential/Domestic		
1904 Oak St. Residential/Domestic C. 1925 2701 Ninth Ave. Residential/Domestic C. 1930 1011 Tin Top Alley Residential/Domestic C. 1910 1010 Burroughs St. Residential/Domestic C. 1920 1010 Burroughs St. Residential/Domestic C. 1920 1904 Oak St. Residential/Domestic C. 1915 1010 Burroughs St. Residential/Domestic C. 1920 1904 Oak St. Residential/Domestic C. 1920 1905 Residential/Domestic C. 1920 1906 Residential/Domestic C. 1920 1907 Residential/Domestic C. 1920 1908 Residential/Domestic C. 1920 1909 Residential/Do	1254	2122 Oak St.		c. 1925	Not Eligible
1904 Dak St. Residential/Domestic 2701 Ninth Ave. Residential/Domestic 1011 Tin Top Alley Residential/Domestic 1010 Burroughs St. Residential/Domestic c. 1925 c. 1930 Residential/Domestic c. 1916 Residential/Domestic			Residential/Domestic		
2701 Ninth Ave. Residential/Domestic c. 1930 1011 Tin Top Alley Residential/Domestic c. 1910 1011 Pine St. Residential/Domestic c. 1915 1010 Burroughs St. Residential/Domestic c. 1920	1255	1904 Oak St.		c. 1925	Not Eligible
2701 Ninth Ave. Residential/Domestic 1011 Pine St. Residential/Domestic 1010 Burroughs St. Residential/Domestic c. 1910 c. 1916 Residential/Domestic c. 1920			Residential/Domestic		
1011 Tin Top Alley Residential/Domestic 1011 Pine St. Residential/Domestic c. 1910 c. 1916 Residential/Domestic c. 1920	1256	2701 Ninth Ave.		c. 1930	Not Eligible
1011 Tin Top Alley Residential/Domestic 1011 Pine St. Residential/Domestic 1010 Burroughs St. Residential/Domestic c. 1915 c. 1920			Residential/Domestic		•
1011 Pine St. Residential/Domestic 1010 Burroughs St. Residential/Domestic c. 1915 c. 1920	1257	1011 Tin Top Alley		c. 1910	Not Eligible
1011 Pine St. Residential/Domestic 1010 Burroughs St. Residential/Domestic			Residential/Domestic		
1010 Burroughs St. Residential/Domestic	1258	1011 Pine St.		c. 1915	Not Eligible
1010 Burroughs St. Residential/Domestic			Residential/Domestic		
Residential/Domestic	1259	1010 Burroughs St.		c. 1920	Not Eligible
			Residential/Domestic		

Site No	Address/Location	Historic Name and Use	Date	Eligibility
1260	1004 Burroughs St.		c. 1920	Not Eligible
		Residential/Domestic		
1261	1002 Burroughs St.		c. 1925	Not Eligible
		Residential/Domestic		
1262	1001 Burroughs St.		c. 1915	Not Eligible
		Residential/Domestic		
1263	1419 Tenth Ave.	George Martin Store	1936	Not Eligible
		Commercial		
1264	904 Buck St.	George Martin House	1924	Not Eligible
		Residential/Domestic		,
1265	903 Main St.	M.R. Smith House	c. 1920	Contributes to Eligible District
		Residential/Domestic		,
1266	1001 Main St.		c. 1925	Contributes to Eligible District
		Residential/Domestic		,
1267	1000 Main St.		c. 1925	Not Eligible
		Residential/Domestic		
1267.01	1000 Main St.		c. 1925	Not Eligible
		Other		1
1267.02	1000 Main St.		c. 1925	Not Eligible
		Other		
1268	1002 Main St.		c. 1925	Not Eligible
		Residential/Domestic		
1269	1004 Main St.	Sanford Dewitt Cox, Sr. House	c. 1925	Not Eligible
		Residential/Domestic		
1270	1106 Main St.		c. 1925	Not Eligible
į		Residential/Domestic		
1271	900 Eleventh Ave.		c. 1925	Not Eligible
		Residential/Domestic		

Site No	Address/Location	Historic Name and Use	Date	Eligibility
1272	805 Tweifth St.		c. 1925	Not Eligible
		Residential/Domestic		
1273	800 Twelfth Ave.		c. 1925	Not Eligible
		Residential/Domestic		
1274	716 Tweifth Ave.		c. 1925	Not Eligibie
		Residential/Domestic		
1275	1100 Oak St.	Burroughs-Long-Goldfinch House	1910	Not Eligible
		Residential/Domestic		
1276	1003 Oak St.	Dewitt Forehand House	1923	Not Eligible
		Residential/Domestic		•
1277	601 Main St.	Sessions-Woodward House	c. 1889	Contributes to Eligible District
		Residential/Domestic		,
1278	603 Main St.	Edgar Woodward House	c. 1910	Not Eligible
		Residential/Domestic		,
1279	606 Main St.	W.L. Bryan House	1912	Not Eligible
ļ		Residential/Domestic		•
1279.01	606 Main St.	W.L. Bryan Tank House	c. 1900	Not Eligible
		Other		1
1280	611 Main St.		c. 1920	Contributes to Eliaible District
		Residential/Domestic		
1281	600 Lakeside Dr.	Snow Hill	c. 1924	Not Eligible
		Residential/Domestic		,
1281.01	600 Lakeside Dr.	Snow Hill Garage	c. 1924	Not Eligible
		Other		•
1282	707 Main St.		c. 1925	Contributes to Eligible District
		Residential/Domestic		•
1282.01	707 Main St.		c. 1925	Contributes to Eligible District
		Other		

Site No	Address/Location	Historic Name and Use	Date	Eligibility
1283	907 Applewhite Ln.		c. 1880	Not Eligible
		Residential/Domestic		
1284	904 Sixth St.	Grier Woodward House	c. 1910	Not Eligible
		Residential/Domestic		
1285	900-902 Sixth Ave.		c. 1925	Not Eligible
		Residential/Domestic		,
1286	809 Sixth Ave.		c. 1900	Not Eligible
		Residential/Domestic		
1287	801 Sixth Ave.	Charles H. Snider House	c. 1908	Not Eligible
		Residential/Domestic		•
1288	1002 Sixth Ave.		c. 1910	Contributes to Eligible District
		Residential/Domestic		,
1289	1201 Third Ave.	Horry County Courthouse	1908	Not Eligible
		Other		1
1290	1121 Third Ave.		c. 1925	Not Eligible
		Commercial		
1291	1111 Third Ave.		1948	Not Eligible
		Commercial		•
1292	1102 Third Ave.		c. 1925	Not Eligible
		Commercial		,
1293	1014 Fourth Ave.		c. 1925	Not Eligible
		Commercial		
1294	219-223 Laurel St.	Buck Motor Company	c. 1915, 1923	Not Eligible
		Commercial		,
1295	800 Third Ave.	Kingston Presbyterian Church	1858	Eligible
		Other		1 -
1295.01	800 Third Ave.	Kingston Presbyterian Church office/Education Bldg	1956	Eligible
		Other		

Site No	Address/Location	Historic Name and Use	Date	Eligibility
1296	207 Kingston St.	Perry Quattlebaum House	c. 1920	Not Eligible
		Residential/Domestic		
1297	201 Lewis St.		c. 1915	Not Eligible
		Residential/Domestic		
1298	111 Lewis St.		c. 1915	Not Eligible
		Residential/Domestic		
1299	1308 Fifth Ave.	James B. Lynch House	c. 1925	Not Eligible
		Residential/Domestic		,
1300	1312 Fifth Ave.		1923	Not Eligible
		Residential/Domestic		
1301	1314 Fifth Ave.	W.R. Lewis House	c. 1900	Not Eligible
		Residential/Domestic		1
1302	1313 Fifth Ave.		c. 1910	Not Eligible
		Residential/Domestic		
1303	411 Lewis St.		c. 1925	Not Eligible
		Residential/Domestic		•
1304	1407 Fifth Ave.		c. 1915	Not Eligible
		Residential/Domestic)
1305	1409 Fifth Ave.		c. 1925	Not Eligible
		Residential/Domestic		
1306	1505 Racepath		c. 1920	Not Eligible
		Residential/Domestic		
1307	1306 Racepath		c. 1910	Not Eligible
		Residential/Domestic		
1308	1302 Racepath		c. 1925	Not Eligible
		Residential/Domestic		
1309	1408 Sixth Ave.		c. 1925	Not Eligible
		Residential/Domestic		

Site No	Address/Location	Historic Name and Use	Date	Eligibility
1310	1309 Sixth Ave.	Harvey Gasque House	c. 1915	Not Eligible
		Residential/Domestic		
1311	607 Burroughs St.		c. 1930	Not Eligible
!		Residential/Domestic		
1312	608 Burroughs St.		c. 1925	Contributes to Eligible District
		Residential/Domestic		
1313	1312 Seventh Ave.		c. 1920	Contributes to Eligible District
		Residential/Domestic		
1314	1400 Seventh Ave.		c. 1925	Not Eligible
		Residential/Domestic		
1315	1522 Hiland Ave.		c. 1910	Not Eligible
ļ		Residential/Domestic		
1316	514 Main St.	Epps House	1902, 1910	Not Eligible
		Residential/Domestic		
1316.01	1316.01 514 Main St.	Playhouse	c. 1925	Not Eligible
		Other		
1316.02	903 Sixth Ave.	Epps House Servant's Quarters	c. 1910	Not Eligible
		Residential/Domestic		

APPENDIX B: 1983 SURVEY

Appendix B: Conway Historic Properties Surveyed in 1983

Current	Original	Address	Property Name	NRHP	Condition
Site No.	Site No.			Listed	
1216	1	1301 5th Avenue			
1217	2	1207 5th Avenue	William A. Freeman House		
1218	3	1204 5th Avenue	John C. Spivey House		
1219	4	1202 5th Avenue	Thomas B. Ludlam House		
1220	5	1201 5th Avenue			
1221	6	1107 5th Avenue	Mayers-McMillan-Thomas Hse		
1222	7	1108 5th Avenue	H.G. Cushman House		
1223	8	1106 5th Avenue			
0007	9	5th Avenue	1st United Methodist Church	1986	
0007	10	421 Main Street	Little Church of 1st United Meth.	1986	
	11	1001 Laurel Street	Conway High School		DEMOLISHED
1224	. 12	902 Laurel Street			
1225	13	707 Laurel Street			
1226	14	702 Laurel Street	L.D. McGrath House		
0009		701 Laurel Street	J.W. Holliday House	1986	
1227		609 Laurel Street	Charlie Scarborough House		
1228	17	610 Laurel Street	McDermott House		
1229	18	604 Laurel Street	Sessions-Marlowe House		
1230		605 Laurel Street	Causey House		
1231	20	511 Laurel Street	Norton-Anderson-Nye House		
1232	21	509 Laurel Street	Norton Drug Store/Methodist		
			Parsonage/Edward Burroughs Hs		
1233	22	507 Laurel Street	McQueen-Quattlebaum House		
	23	504 Laurel Street	Buck-Singleton House		DEMOLISHED
1234	- 24	930 Wright Blvd.	Vereen House		
	25	2004 9th Avenue			DEMOLISHED
1235	26	1908 9th Avenue			
		2302 9th Avenue			DEMOLISHED
1236		1005 Live Oak			
1237	29	506 Elm Street	King House		
1238		604 Elm Street	William B. King House		
1239		606 Elm Street			
1240	32	610 Elm Street	V.F. Platt House		
1241	33	706 Elm Street	W.A. Stilley, Sr. House		
1242	34	902 Elm Street	Gurganus-Collins House		
1243	35	1001 Elm Street	Bell-Marsh House		
1244	. 36	1307 Elm Street			
0001	37	1503 Elm Street	H.W. Ambrose House	1986	

Current	Original	Address	Property Name	NRHP	Condition
Site No.	Site No.			Listed	
	38	1509 9th Avenue			DEMOLISHED
1245	39	1406 9th Avenue			
1246	40	1311 9th Avenue	S.P. Hawes House		
1247	41	1308 9th Avenue	Nurses' Home		
1248	3 42	1306 9th Avenue			
1249	43	1304 9th Avenue	Thompson House		
1250	44	1300 9th Avenue	Calhoun House		
1251	45	1301 9th Avenue	McNeil-Bell House		
1252	2 46	806 Main Street			
	47	900 Main Street	Leon H. Burroughs House		DEMOLISHED
	48	1911 Main Street			DEMOLISHED
	49	710 Crabtree Street			DEMOLISHED
1253	50	2101 Oak Street			
	51	2100 Oak Street			ALTERED
1254	52	2122 Oak Street			
1255	53	1904 Oak Street			
	54	Parkview & 17th Avenue			DEMOLISHED
	55	1703 Singleton Street			DEMOLISHED
		1703 Singleton Street			DEMOLISHED
1256		2701 9th Avenue			
		101 Bayside Avenue			DEMOLISHED
1257		1011 Tin Top Alley			
	60	1206 16th Ave.			DEMOLISHED
1258	61	1011 Pine Street			
	62	1117 Pine Street			DEMOLISHED
	63	1202 Pine Street			DEMOLISHED
1259	64	1010 Burroughs St.			
1260		1004 Burroughs St.			
1261		1002 Burroughs St.			
1262		1001 Burroughs St.			
1263		1419 10th Avenue	George Martin Store		
1264		904 Buck Streeet	George Martin House		
1265		903 Main Street			
1266		1001 Main Street			
1267		1000 Main Street			
1268		1002 Main Street			
1269		1004 Main Street			
1270		1106 Main Street			
1270		1202 Main Street	Rev. Spires House		DEMOLISHED
		1113 Collins Street	Molly Jones McCoy House		DEMOLISHED
		1107 Collins Street.		i	DEMOLISHED
1271	İ	900 11th Avenue			

Current	_	Address	Property Name		Condition
Site No.	Site No.	T		Listed	T
1272	80	805 12th Avenue			
1273	81	800 12th Avenue			
1274	82	716 12th Avenue			
1275	83	1100 Oak Street	Burroughs-Long- Goldfinch House		
1276	84	1003 Oak Street	Dewett Forehand House		
0002	85	507 Main Street	Beaty-Little House	1986	
1277	86	601 Main Street	Sessions-Woodward House		
1278	87	603 Main Street	Edgar Woodward House		
	88	605 Main Street	Tilley-Sessions House		DEMOLISHED
1279	89	606 Main Street	Bryan House		
1280	90	611 Main Street			
0006	91	500 Lakeside	Arthur M. Burroughs House	1986	
1281	92	600 Lakeside	Snow Hill		
1282		707 Main Street			
1283		907 Applewhite Lane			
1284		904 6th Avenue	Grier Woodward House		
1285		900,902 6th Avenue	Siler West Ward Troube		
1286		809 6th Avenue			
1287		801 6th Avenue	Charles H. Snider House		
1288		1002 6th Avenue	Charres II. Shirder ITouse		
1289		1201 3rd Avenue	Horry County Courthouse		
1290		1121 3rd Avenue	Tiony county courtiouse		
1291		1111 3rd Avenue			
1292		1102 3rd Avenue			
0011		City Hall		1971	
0011		301 Main Street		1994	
		306 Main Street		1994	
		308 Main Street	December 6 Calling Ca	1994	
		314 Main Street	Burroughs & Collins Co.	1994	
		315 Main Street		1994	
		325, 327, & 329 Main Street	T. 11:1 (7)	1994	
1202		331 Main Street	Holliday Theater	1994	
1293		1014 4th Avenue	TI D 111		DEMOLIGHED
1004		Corner of 4th Ave. & Laurel	Thompson Building		DEMOLISHED
1294		219-223 Laurel Street	Buck Motor Company	1000	
0003		428 Kingston	Beaty-Spivey House	1986	
1295		800 3rd Avenue	Kingston Presbyterian Church		
0014		903 3rd Avenue	C.P. Quattlebaum Office	1986	
0013		225 Kingston	Paul Quattlebaum House	1986	
0012		219 Kingston	C.P. Quattlebaum House	1986	
1296		207 Kingston	Perry Quattlebaum House		
	121	Laurel Street	warehouse	1986	

Current	Original	Address	Property Name	NRHP	Condition
Site No.	Site No.			Listed	
	122	Laurel Street	warehouse	1986	
	123	Laurel Street	warehouse	1986	
1297	124	201 Lewis	Conway Lumber Co. Mill Houses		
1298	125	111 Lewis	Conway Lumber Co. Mill House		
	126	302 Beaty			DEMOLISHED
	127	405 Spivey			DEMOLISHED
1299	128	1308 5th Avenue	James B. Lynch, Sr. House		
1300	129	1312 5th Avenue			
1301	130	1314 5th Avenue	W.R. Lewis House		
1302	131	1313 5th Avenue			
1303	132	411 Lewis Street			
1304	133	1407 5th Avenue			
1305	134	1409 5th Avenue			
1306	135	1505 Racepath			
	136	1410 Racepath			DEMOLISHED
	137	1402 Racepath			DEMOLISHED
	138	1403 Racepath			DEMOLISHED
1307	139	1306 Racepath			
1308	140	1302 Racepath			
	141	1523 6th Avenue			DEMOLISHED
1309	142	1408 6th Avenue			
1310	143	1309 6th Avenue	Harvey Gasque House		
0016	144	1300 6th Avenue	W.H. Winbourne House	1986	
1311	145	607 Burroughs Street			
1312	146	608 Burroughs Street			
1313	147	1312 7th Avenue			
1314	148	1400 7th Avenue			
1315	149	1522 Hiland Avenue			
0004	150	801 Main Street	Burroughs School	1984	
1316	151	514 Main Street	Epps House		

APPENDIX C: SURVEY MAPS*

- Map 1: Downtown (includes inventory numbers 0003; 0010-0015; 0550-0566; 0568-0602; 1289-1296).
- Map 2: Conwayborough (includes inventory numbers 0002; 0004; 0007; 0009; 0016; 0567; 0604-0686; 0693-0695; 0850; 0889; 0938; 0952; 1206; 1216-1233; 1237-1243; 1246-1251; 1277; 1278; 1280; 1282; 1288; 1310-1314).
- Map 3: Snowhill (includes inventory numbers 0003; 0006; 0603; 0687-0692; 0696-0775; 1057; 1252; 1267-1276; 1279; 1281; 1283-1287; 1316).
- Map 4: Mayfair (includes inventory numbers 0753; 0754; 0748; 0766-0824; 1272-1274).
- Map 5: Lakeland (includes inventory numbers 0825-0849; 1044-1049; 1050; 1053-1056; 1058-1060; 1213).
- Map 6: Collins Park (includes inventory numbers 0643; 0644; 0653; 0657-0660; 0850-0922; 0924-0929; 0952; 1244; 1245; 1247-1250; 1258-1266).
- Map 7: Racepath (includes inventory numbers 0930-0951; 0953-1003; 1299-1309; 1315).
- Map 8: North Main Street (includes inventory numbers 1038-1043; 1253-1255).
- Map 9: West Racepath (includes inventory numbers 1004-1008; 1013-1037; 1207-1212; 1234; 1257).
- Map 10: Grainger-Whittemore (includes inventory numbers 1075-1106; 1235; 1236).
- Map 11: Jamestown (includes inventory numbers 1009-1012; 1061-1074; 1107-1165; 1256).
- Map 12: Conway Lumber Mill (includes inventory numbers 1166-1203; 1297; 1298).
- Map 13: Country Club (includes inventory numbers 1204; 1205).
- *See Oversized Maps

APPENDIX D: SC SHPO NATIONAL REGISTER EVALUATIONS FOR THE CITY OF CONWAY



HISTORICAL AND ARCHITECTURAL SURVEY OF CITY OF CONWAY

NATIONAL REGISTER EVALUATIONS

The following determinations are based on evaluations of the City of Conway Survey by the State Historic Preservation Office (SHPO) of the S.C. Department of Archives and History. It is the opinion of the SHPO that the properties meet the eligibility criteria for inclusion in the National Register of Historic Places. These determinations are based on the present architectural integrity and available historical information for the properties included in the survey area. Properties may be removed from or added to this list if changes are made affecting a property's physical integrity. Historical information that is brought to the attention of the National Register Coordinator/Architectural Historian confirming or denying a property's historic significance may also affect a property's eligibility status. The process of identifying and evaluating historic properties is never complete; therefore, the SHPO encourages readers of this report to alert the National Register Coordinator to properties that may have been overlooked during this evaluation.

National Register determinations of eligibility were made during and following a site visit to Conway on May 20,2005 by SHPO staff Andrew W. Chandler and David P. Kelly, and in consultation with Jennifer Langdale of New South Associates.

Site No.	Property Name or Address	National Register Criteria
0571	Old Conway Post Office/Horry County Museum	C: Architecture
0603	Railroad Bridge over Waccamaw River	A: Transportation
0607	Horry County Memorial Library	C: Architecture
0920	Nye's Pharmacy	A: Commerce; C: Architecture
0987	Cherry Hill Baptist Church	A: Ethnic Heritage; C: Architecture
1295 & 1295.01	Kingston Presbyterian Church Kingston Presbyterian Church Office/Education Building	A: Religion; C: Architecture A: Religion; C: Architecture

Conwayborough Historic District (Contributing Properties)

National Register Criteria

A: Commun	ity Planning and Development	and C: Architecture
014 11		

•	. Hanning and Development and C. Arc	
Site No.	Historic Name	Address/Location
0002	Beaty-Little House	507 Main Street
0004	Burroughs School	801 Main
0009	J.W. Holliday House	701 Laurel Street
0016	W.N. Winbourne House	1330 6 th Avenue
0567	J.P. McNeil House	1203 7 th Avenue
0608		507 Elm Street
0609		505 Elm Street
0610	Kingston Presbyterian Manse	503 Elm Street
0611	Kingston Presbyterian Manse	501 Elm Street
0612		504 Beaty Street
0613		506 Beaty Street
0614	D.G. Spivey House	509 Beaty Street
0615	John Kelly Stalvey House	511 Beaty Street
0619		603 Beaty Street
0620		607 Beaty Street
0621		609 Beaty Street
0622		1307 7 th Avenue
0626		1304 7 th Avenue
0627		1300 7 th Avenue
0634		706-708 Burroughs Street
0635		704 Burroughs Street
0642	Dr. James Archibald Sasser	1401 9 th Avenue
	House	
0643		1310 9 th Avenue
0644		1302 9 th Avenue
0646		804 Burroughs Street
0649	Dan Taylors House	1200 9 th Avenue
0650		907 Elm Street
0651		909 Elm Street
0653		1100 9 th Avenue
0654		1101 9 th Avenue
0655	Jolie-Elliot House	1105 9 th Avenue

Site No.	Historic Name	Address/Location
0656	Dr. Hal B. Holmes, Sr. House	1109 9 th Avenue
0658		1004 9 th Avenue
0659		1002 9 th Avenue
0661		706 Laurel Street
0662		704 Laurel Street
0664		1001 7 th Avenue
0665		1003 7 th Avenue
0666		1005 7 th Avenue
0667		606 Laurel Street
0668		600 Laurel Street
0669		1004 6 th Avenue
0670	Dr. H.L. Scarborough House	510 Laurel Street
0672	Henry Burroughs House	503 Main Street
0673		505 Main Street
0674		805 Laurel Street
0675	Hinson Tourist Home	801 Laurel Street
0676		703 Laurel Street
0679		1104 6 th Avenue
0680		700 Elm Street
0681	Walter Stilley, Jr. House	702 Elm Street
0682		708 Elm Street
0683	Scurry-Massey House	802 Elm Street
0684	Col H.L. Buck House	701 Elm Street
0685	Dr. Paul Sasser House	611 Elm Street
0686	First Baptist Church	603 Elm Street
0693		1307 9 th Avenue
0694		1305 9 th Avenue
0695	Gully Store-Burroughs Hospital	805 Elm Street
0851		1006 10 th Avenue
0889		905 Main Street
1206	Confederate Monument	6 th Avenue
1216		1301 5 th Avenue
1217	William A. Freeman House	1207 5 th Avenue
1218	John C. Spivey House	1204 5 th Avenue
1219	Thomas B. Ludlam House	1202 5 th Avenue
1220		1201 5 th Avenue
1221	Mayers-McMillan-Thomas House	1107 5 th Avenue
1222	H.G. Cushman House	1108 5 th Avenue
1223	George Jenkins House	1106 5 th Avenue
1224		902 Laurel Street
1225		707 Laurel Street
1226	L.D. McGrath House	702 Laurel Street

Site No.	Historic Name	Address/Location
1227	Charlie Scarborough House	609 Laurel Street
1229	Sessions-Marlowe House	604 Laurel Street
1230	Causey House	605 Laurel Street
1231	North-Anderson-Nye House	511 Laurel Street
1232	Norton Drug Sore/Methodist	509 Laurel Street
	Parsonage/Edward Burroughs	
	House	
1233	McQueen-Quattlebaum House	507 Laurel Street
1237	King House	506 Elm Street
1238	William B. King House	604 Elm Street
1239		606 Elm Street
1240	V.F. Platt House	610 Elm Street
1241	W.A. Stilley, Sr. House	706 Elm Street
1242	Gurganus-Collins House	902 Elm Street
1243	Bell-Marsh House	1001 Elm Street
1246	S.P. Hawes House	1311 9 th Avenue
1248		1306 9 th Avenue
1249	Thompson House	1304 9 th Avenue
1250	Calhoun House	1300 9 th Avenue
1251	McNeill-Bell House	1301 9 th Avenue
1265	M.R. Smith House	903 Main Street
1266		1001 Main Street
1277	Sessions-Woodward House	601 Main Street
1280		611 Main Street
1282		707 Main Street
1288		1002 6 th Avenue
1312		608 Burroughs Street
1313		1312 7 th Avenue

Conway Downtown Historic District Expansion(Contributing Properties)

National Register Criteria

A: Community Planning and Development and C: Architecture

Site No.	Historic Name	Address/Location
0553 0554 0555 0556	Conway Post Office	337 Main Street 1011, 1013, 1015 Fourth Avenue 312-314 Laurel Street 308 Laurel Street
0556 0557 0558		1028 Third Avenue 1026 Third Avenue
0559 0560		1024 Third Avenue 1022 Third Avenue